©ALIFORNIA COASTAL COMMISSION

SAN DIEGO AREA 7575 METROPOLITAN DRIVE, SUITE 103 SAN DIEGO, CA 92108-4421 (619) 767-2370



Staff:

LRO-SD

Fri 8c

Staff Report: 6/24/04 Hearing Date: 7/14-16/04

REGULAR CALENDAR STAFF REPORT AND PRELIMINARY RECOMMENDATION

Application No.: 6-04-38

Applicant:

Dave and Sheri Jocis

Agent: Joe Astorga

Description:

Substantial demolition and reconstruction of a previously-conforming 1,779 sq.ft., two-level duplex resulting in a 2,135 sq.ft., three-level duplex including retention of a 3-ft. high concrete privacy wall that encroaches three feet into the public right-of-way (Ocean Front Walk) on a 2,213

oceanfront lot.

Lot Area

2,213 sq. ft.

Parking Spaces

Zoning

R-N

Plan Designation

Residential North (36 dua)

Project Density

39 dua

Ht abv fin grade

30 feet

Site:

703 & 705 Zanzibar Court, Mission Beach, San Diego, San Diego County.

APN 423-314-01

STAFF NOTES:

Summary of Staff's Preliminary Recommendation:

Staff is recommending that the Commission deny the proposed duplex reconstruction as it will result in construction of new development in a non-conforming location adversely affecting public access, inconsistent with Chapter 3 policies of the Coastal Act as well as the City of San Diego certified LCP, which the Commission uses for guidance in this area. The project represents the first project to be redeveloped that is located on a zero lot line in the Mission Beach area. The City's LCP requires that all development observe a 7-ft. setback from the western property line adjacent to Ocean Front Walk. The existing duplex does not comply with the LCP. The project involves substantial demolition and reconstruction of a pre-Coastal Act residential duplex that is partially located on public right-of-way (Ocean Front Walk - the public boardwalk). However, the applicant represents the project as only a remodel and small addition to the duplex and thus, proposes to retain the non-conforming setbacks, including encroachment into the public right-of-way for the duplex and a 3-ft. high privacy wall. While the applicant claims to retain 50% of the existing exterior walls, it appears, based on the submitted



plans (staff has asked for demolition plans supporting the applicant's claim, but the applicant has refused to provide them), that they are actually demolishing more than 50% of the exterior walls to redevelop the property. In any case, the project will convert the existing first floor to parking for the new development, then add new second and third floors as well as a roof deck on top of the third floor. Since the applicant is proposing to essentially reconstruct the duplex, yet still maintain its non-conforming location which encroaches into the public right-of-way, staff recommends that the development be denied.

Substantive File Documents: Certified Mission Beach Precise Plan and Planned District Ordinance; Encroachment Maintenance and Removal Agreement No. 02-024-7; CDP #6-02-125

I. PRELIMINARY STAFF RECOMMENDATION:

MOTION: I move that the Commission approve Coastal

Development Permit No. 6-04-38 for the development

proposed by the applicant.

STAFF RECOMMENDATION OF DENIAL:

Staff recommends a **NO** vote. Failure of this motion will result in denial of the permit and adoption of the following resolution and findings. The motion passes only by affirmative vote of a majority of the Commissioners present.

RESOLUTION TO DENY THE PERMIT:

The Commission hereby denies a coastal development permit for the proposed development on the ground that the development will not conform with the policies of Chapter 3 of the Coastal Act. Approval of the permit would not comply with the California Environmental Quality Act because there are feasible mitigation measures or alternatives that would substantially lessen the significant adverse impacts of the development on the environment.

II. Findings for Denial.

The Commission finds and declares as follows:

1. Project Description/Permit History. The project involves the substantial demolition of an existing two-story, 1,779 sq.ft. duplex on a 2,213 sq.ft. oceanfront lot and reconstruction of a new duplex in its place. The first floor of the existing duplex is 1,275 sq.ft. and the upper floor is 504 sq.ft. After reconstruction, the new duplex will consist of lower level parking and a small bathroom (35 sq.ft.), a middle level residential unit (1,050 sq.ft.) and an upper level residential with a roof deck above (1,050 sq.ft.) for a

total of 2,135 sq.ft. in three stories. Currently there are two parking spaces on site. Two additional spaces are proposed for a total of four on-site parking spaces.

The existing structure is located at the southeast corner of Zanzibar Court and Ocean Front Walk (the public boardwalk) in the Mission Beach community of the City of San Diego. The Ocean Front Walk boardwalk was originally constructed in 1928, and runs along the western side of Mission Beach from the South Mission Beach Jetty north approximately 2.36 miles to Thomas Avenue in the community of Pacific Beach. At that time, the concrete walkway west of the project location was approximately 11 feet wide, with a seawall/bulkhead on the seaward side, and a 12-foot wide right-of-way inland of the walkway West of the seawall is sandy beach. Historically, there were a variety of privately maintained fences, walls, decks, landscaping, and patio improvements located within the 12-foot wide public right-of-way seaward of the western property lines of all of the oceanfront lots in this location.

Commencing in August 1999, the Commission approved three permits (#s 6-99-90, 6-00-123 and 6-01-29) for the City of San Diego to remove the private encroachments in the right-of-way from Ventura Place to Santa Barbara Place. In January 2000, the Commission approved the companion permit to CDP #6-99-90 et al, for the widening of the boardwalk between Ventura Place north to Santa Barbara Place (subsequently revised to extend north to Santa Rita Place only) (CDP Nos. 6-00-1 and 6-01-29).

All of the private encroachments between Santa Barbara Place north to Santa Rita Place have subsequently been removed. In addition, the boardwalk widening between Ventura Place and Santa Rita Place as well as the installation of a landscape buffer strip has already been completed pursuant to the above-cited permits. Specifically, the previously approximately 11-foot wide boardwalk has been expanded by approximately 9 feet with an additional 3-foot wide landscape buffer area on the inland side of the improved boardwalk. Thus, the overall improved width of the boardwalk is now approximately 20 feet. The expanded boardwalk separates wheeled traffic from pedestrian traffic and consists of an 8-foot wide walking lane on the west side of the boardwalk, a 12-foot 3-inch wide two-way bicycle/skateboard lane east of that, and a 3-foot wide landscape buffer along the inland side of the expanded boardwalk, thus using the remaining portion of the public right-of-way. The purpose of the 3-foot wide landscape strip is to serve as a buffer between the residential properties and businesses and the public boardwalk. The City is responsible for maintenance of the landscape buffer.

During this same time period, the Commission approved several permits for the construction of a 3 ft. high privacy walls on private property adjacent to the public right-of-way. However, because some existing residential structures were constructed years ago with little or no setback from the property lines, the City and the Commission allowed some privacy walls to be constructed within the 3-ft wide landscape strip subject to an Encroachment Removal Agreement in which the property owner agrees to remove the wall in the future. All of the permits required that the wall not encroach any further west than the 3-foot wide landscaped buffer area. Similar to the restrictions placed on the respective projects by the City's encroachment removal agreements, the Commission

approved such projects with a special condition addressing future development. Specifically, that condition notified the property owners that if the existing residential structure was substantially altered such that 50% or more of the existing walls are demolished or removed, the wall must be removed. Pursuant to CDP #6-02-125/Jocis, the Commission approved a permit for the 3 ft. high privacy wall in the public right-of-way fronting the subject property, subject to the conditions described above.

Although the City of San Diego has a certified LCP for the Mission Beach community, the subject site is located in an area where the Commission retains permit jurisdiction. Therefore, Chapter 3 of the Coastal Act is the standard of review, with the City's LCP used as guidance.

2. <u>Public Access</u>. Coastal Act sections 30210, 30211 and 30212(a) are applicable to the project and state the following:

Section 30210

In carrying out the requirement of Section 4 of Article X of the California Constitution, maximum access, which shall be conspicuously posted, and recreational opportunities shall be provided for all the people consistent with public safety needs and the need to protect public rights, rights of private property owners, and natural resource areas from overuse.

Section 30212(a)

- (a) Public access from the nearest public roadway to the shoreline and along the coast shall be provided in new development projects except where:
 - (1) it is inconsistent with public safety, military security needs, or the protection of fragile coastal resources,
 - (2) adequate access exists nearby, or, [...]

Section 30211

Development shall not interfere with the public's right of access to the sea where acquired through use or legislative authorization, including, but not limited to, the use of dry sand and rocky coastal beaches to the first line of terrestrial vegetation.

The boardwalk is a heavily-used recreational facility frequented by pedestrians, bicyclists, skaters, skateboarders, runners, and persons in wheelchairs. The walkway is accessible from the east/west streets off of Mission Boulevard, and provides access to the sandy beach at stairways located at various points along the seawall. Given that the vast majority of the homes along the boardwalk currently meet the building setback, the goal is that over time when existing non-conforming structures are redeveloped, that the structures will be pulled back to observe the required building setbacks and, thus, will

result in the removal of the encroachments in the public right-of-way. The presence of these encroachments represent an impact to public access in the area both in terms of physical access as well as visual access. The majority of the privacy walls are all in an alignment with one another except for those few zero lot line sites (no building setback) which have a privacy wall that extends out further west than the rest of the privacy walls. This not only poses a physical impediment to mobility along the boardwalk in that one could accidentally ride their bike into such a wall or walk into it, it also poses a visual intrusion into the "public" boardwalk area and creates a sense of "privacy" along the boardwalk, that is intended for public use. The Coastal Act provides that "Development shall not interfere with the public's right of access to and along the shoreline". In this particular case, the fact that the existing duplex intrudes into the public right-of-way and does not currently meet the building setbacks which in turn requires the presence of the privacy wall that is located within the public right-of-way, adversely affects and interferes with the public's right of access to the sea. The public boardwalk is a major coastal access route used by pedestrians and bicyclists alike to gain access to the beach and ocean.

Removal of Privacy Wall. In the subject proposal, there is an existing 3-ft. high "privacy wall" situated west of the existing duplex structure. The wall is located within the City's public right-of-way. The subject site is one of approximately 26 structures (residences and/or businesses) that are on a zero-lot line or within one foot of the zero lot line. These structures were built at a time when it was legal not to have a setback. The existing concrete masonry wall situated seaward of the duplex encroaches into the 3-foot wide landscaped buffer area adjacent to the public boardwalk. The proposed concrete masonry wall was permitted pursuant to CDP #6-02-125 approved by the Commission on 11/7/02. As noted previously, within the past several years, the City of San Diego began a series of projects that involved the widening the public boardwalk in Mission Beach. As part of those projects, several accessory improvements for all of the oceanfront properties, including concrete patios, decks, landscaping and concrete walls next to the boardwalk had to be removed as they encroached into the public right-of-way. After removal of those encroachments, the property owners obtained coastal development permits to rebuild their "privacy walls" which function as a physical buffer between the busy public boardwalk and their residential structures and/or businesses. In this particular case, the applicant was allowed to build the privacy wall within the 3-ft. wide landscaped strip as there was not sufficient setback from the western property line to build the wall on the subject property.

When the City began the program to widen the boardwalk, it was anticipated that there would be a need to have special provisions for these 26 (legal/non-conforming) homes to allow for a privacy buffer between the planned expanded boardwalk and the existing homes located at or near the western property boundary. In addition, when approving the coastal development permits for the Boardwalk expansion, the Commission was also aware of these 26 homes and the need to have special provisions to address privacy walls. The City has decided that for the 20 houses/businesses that are built on the zero lot line or within one foot of the zero lot line, if the structure was built at a time when it was legal not to have a setback, they will be permitted to use up to the full three ft. width of the

area designated for a landscape buffer for purposes of building a private wall/fence. In these cases, the privacy wall would abut the improved portion of the boardwalk and there would not be a buffer area between the boardwalk and the privacy wall. In addition for the approximately six houses/businesses that have less than a three-foot setback from the zero lot line, the City will permit some of the landscape buffer area to be used for the construction of a privacy wall.

The purpose of permitting these 26 residences/businesses to encroach into the landscaped buffer area is because these structures were legally built at a time when there was no required setback from the property line. As such, the 3-foot landscaped strip will serve as a physical barrier between the public boardwalk and the privacy walls. As noted previously, the public boardwalk is a heavily used recreational amenity which becomes very crowded during the peak summer season. A physical barrier is both desired by the adjacent homeowners and necessary. However, prior to authorization for such privacy walls, the City required that these developments first obtain an encroachment removal agreement.

In the case of the subject project, the applicant has obtained an Encroachment Removal Agreement for the proposed construction of the privacy wall within the City's right-of-way (i.e., landscape buffer strip). The encroachment removal agreement consists of a one-page form letter, Exhibit "A", and attached resolution with findings for approval of the agreement. These documents have already been recorded against the subject property and provide several stipulations. The resolution associated with the encroachment removal agreement clearly indicates that the applicant may construct and maintain a 3'0" wall encroaching "up to three feet" into the public right-of-way of Ocean Front Walk. The resolution also provides that the wall shall be removed if the property is ever redeveloped.

In its review of these proposals, the Commission also acknowledged that the structures located on the zero lot line are legal non-conforming structures as that they were built at a time when a setback from the property line was not required. In particular, in review of the privacy wall for the subject site (ref. CDP #6-02-125/Jocis) Special Condition #2 stated:

2. <u>Future Removal of Permitted Encroachment</u>. If the existing structure along the boardwalk is substantially altered such that 50% or more of the existing walls are demolished or removed, the development authorized by this permit shall be removed in its entirety.

In this particular case, although the applicant describes the development as a "remodel and addition to a previously existing duplex...", the proposed development is actually the substantial demolition of an existing duplex and the construction of a new duplex. Although the applicant has submitted plans which attempt to demonstrate that more than 50% of the exterior walls will be retained, the plans are obscure and difficult to read. In any regard, it is clearly evident from the legend on the plans that the majority of the walls in the existing structure are being removed and that the only walls that will be left in

place are those walls that presently are non-conforming and are located within the building setback closest to the public boardwalk (ref. Exhibit Nos. 1 & 4). In addition, as part of the applicant's previous permit for the construction of the privacy wall, they obtained an Encroachment Removal Agreement from the City. The findings of that agreement state the following:

The proposed project is a 3'0" high concrete masonry wall which will encroach up to 3'0" into the Ocean Front Walk public right-of-way adjacent to 703-705 Zanzibar Court. The encroachment is proposed in response to the widening of the Mission Beach Boardwalk and is in compliance with the criteria for encroachments in this area as permitted by the City Engineer and will be removed if the property is ever redeveloped....

The retention of the existing privacy wall that encroaches into the public right-of-way is inconsistent with the public access and recreation policies of the Coastal Act cited above. It intrudes into an area that would otherwise be a part of the City's public right-of-way (public boardwalk) and was only permitted because there was insufficient room on the site to set back the existing structure. In this case, the majority of the structure is proposed to be removed, therefore, the entire new building should be set back sufficiently to avoid the need to retain the wall in its presently non-conforming location. Removal of the wall will enhance public access along the public boardwalk, will remove a potential safety hazard to vehicular and pedestrian movement consistent with Coastal Act policies which require that development not interfere with the public's right of access to the sea. Therefore, given that the condition of approval clearly required that if the existing structure was ever substantially altered such that 50% or more of the existing walls are demolished or removed, that the privacy wall would have to be removed, the existing privacy wall that presently encroaches into the public right-of-way must be removed. The Commission finds that redevelopment of the site in the manner proposed is not consistent with the applicable policies of the Coastal Act cited previously and therefore, the finding of conformance with the certified Local Coastal Program cannot be made.

3. <u>Visual Quality</u>. Section 30251 of the Coastal Act requires, in part, that permitted development shall be sited and designed to protect views to and along the ocean and scenic coastal areas, and to be visually compatible with the character of surrounding areas.

The existing residences along the boardwalk vary widely in architectural style and appearance. Development along the entire length of the boardwalk from Mission Beach to Pacific Beach is highly varied. However, for those 26 properties that are located within the zero-lot line or have less than a 2-foot setback from the western property line, the City permitted the privacy walls to be constructed within the 3-foot wide landscaped buffer/landscaped strip. While walking or riding a bike along Ocean Front Walk one can see these walls as they intrude closer to the boardwalk than the rest of the walls. Although the walls by themselves will not obstruct public views to the ocean, they do pose an adverse visual impact in that they occupy an area of the City's right-of-way that was intended to be landscaped and beautified with low-level shrubs, etc. Because these

walls intrude into that landscaped strip, they pose an adverse visual impact. As such, over time, when the previously-conforming properties are redeveloped, the existing development should be moved back to observe all of the building setbacks, the privacy walls that were built into the public right-of-way should be removed, and a new wall should be built on the western property line thus returning the 3-ft. wide landscape buffer area back to the City for landscaping and maintenance. The proposed project will thus result in an adverse visual impact as it proposes to retain the presently non-conforming 3-ft. high privacy wall in its present location.

In addition, the proposed project will result in a three-story structure directly adjacent to the public boardwalk with no building setback or "stepping back" of the development at all levels in order to avoid a "walled off effect" along the public boardwalk. This will result in a visual intrusion into the area that would otherwise be "open" in nature and encroaches further seaward than other structures along the boardwalk thus resulting in an adverse visual impact. There are other alternatives which include the removal of the wall and the relocation of the duplex further inland to observe all required setbacks. As such, the proposed development will have an adverse impact on the visual quality of the neighborhood. Therefore, the Commission finds the proposed development inconsistent with the visual protection policies of the Coastal Act.

4. Existing Non-Conforming Structures. The duplex structure which exists on the property today is non-conforming with respect to required development setbacks from property lines. The existing residential structure extends to the western property line (with a small portion extending beyond the western property line into the public right-of-way of Ocean Front Walk – the public boardwalk and does not provide the 7 ft. building setback as required by local ordinances that are also part of the certified LCP (Mission Beach Planned District Ordinance).

In addition, an existing 3 ft. high privacy wall also encroaches into the City's right-of-way. The principal structure (duplex) and 3 ft. high privacy wall are nonconforming structures because they are inconsistent with local law that is part of the certified LCP. Specifically, Section 103.0526.4 of the Mission Beach PDO states the following:

SEC. 103.0526.4 MINIMUM YARDS FOR BAYSIDE AND OCEAN FRONT WALKS

A. The minimum yards for Bayside and Ocean Front Walks shall be as follows:

[...]

5. "R-N" Subdistrict, Ocean Front Walk – seven feet for the first story and for additional stories above the first story; three feet for 50 percent of the lot fronting on the walk and five feet for the remaining 50 percent.

The existing duplex and privacy wall do not conform with the certified LCP. The duplex is not sited at least 7 feet from the western property line.

Retention of Non-Conforming Structures. As noted above, the applicant proposes to demolish a substantial portion of the existing 1,779 sq. ft. two-story duplex and rebuild and expand the demolished portions resulting in a 2,135 sq.ft., three-level duplex. In addition, the remaining portions of the duplex located within the required setback area will be retained, but will be substantially altered with interior demolition and redesign. Although most of the exterior walls located on the first floor will be remain, none of the interior area will be unaffected by the interior demolition. Currently the existing duplex includes 1,275 sq. ft. of living area on the first floor with 2 parking spaces provided by a carport and 504 sq. ft. of living area on the second floor. With the proposed project, the existing first floor will be converted from a 1,275 sq. ft. residential unit to 4 covered parking spaces, a small bathroom, a patio and an open storage area resulting in 35 sq. ft. of floor area. The 504 sq. ft. second floor, which currently sets over the first floor in the northeast corner of the building will mostly be demolished and reconstructed as a 1,050 sq. ft. residential unit. The proposal also includes a new third level which will be a 1,150 sq. ft. residential unit with a small roof deck above. Again, the proposed residential structure does not meet the required setbacks from Ocean Front Walk for any of the floors and in fact encroaches slightly into the public right-of-way.

At issue with the subject project is whether the proposed demolition/remodel is so substantial that the failure to bring the duplex into conformance with current standards of the LCP causes the entire revamped building to be inconsistent with the LCP. The demolition/remodel will essentially result in a new duplex on this site. As a new duplex, the project is inconsistent with the LCP setback requirements (which the Commission has found to be consistent with Coastal Act policies concerning protection of public access and visual resources). In its approval of past projects involving partial demolition and reconstruction of an existing structure, the Commission has found that if more than 50% of the exterior walls of a structure are being demolished, the proposal constitutes the development of a new structure and therefore, the entire structure must be brought into conformance with the current requirements.

In this particular case, the plans submitted by the applicant indicate that approximately 56% of the exterior walls were being retained. However, the plans are unclear and, while Commission staff has asked for more detailed and "readable" demolition and floor plans, the applicant has refused to provide them. As such, although the Commission cannot be entirely certain that more than 50% of the exterior walls of the existing structure will be demolished, the best conclusion possible given the available evidence is that is the case.

Section 13252 of the California Code of Regulations identifies the type of repair and maintenance work that can be done without triggering a requirement to bring the entire structure into compliance with the Coastal Act, including, in cases such as this, bringing non-conforming structures into conformance with current requirements. Specifically, subsection (b) states:

(b) <u>Unless destroyed by natural disaster, the replacement of 50 percent or more of</u> a single family residence, seawall, revetment, bluff retaining wall, breakwater, groin or any other structure is not repair and maintenance, under Section 30610(d) but instead constitutes a replacement structure requiring a coastal development permit.. [Emphasis added]

Thus, even if it is not clear if 50% or more of the exterior walls are being removed, it is clear that more than 50 % of the existing structure is being replaced. The Commission finds that the proposed demolition, remodel and renovations are so extensive they do not constitute repairs, improvements or alterations within the meaning of the regulations. Rather, the work amounts to new development through reconstruction of the existing duplex.

Whether the Project Increases the Degree of Nonconformity. The proposed project also increases the degree of nonconformity of the existing structure.

The concern is, if nonconforming use regulations are interpreted to allow substantial demolition of a structure and reconstruction of an essentially new development in the same nonconforming location, when only the nonconforming portion is retained and renovated rather than demolished, the intent of the yard area setbacks will not be met. This is problematic because the setbacks are established as a routine matter to separate private development from public areas, to achieve consistency in development patterns and to protect views and access available to the public. In this particular case, the structure is proposed to be redeveloped in a manner that is inconsistent with the Coastal Act and the certified LCP. The Commission finds the redevelopment of the property as proposed also increases the degree of nonconformity. Specifically, the Mission Beach PDO not only requires that structures meet first floor yard area setbacks, but also requires setbacks from the public boardwalk for additional levels above the first floor. While the nonconforming setback on the first floor will remain unchanged with this project, the setback for the second level and third levels will be changed. Currently the second floor setback meets LCP setback requirements. However, the proposed new second floor and the third floor will not. They are proposed to be setback 3 ft. from the property line, almost directly over the first floor. However, as noted above, the PDO requires that levels above the first level be setback further beyond the required first floor setback so as to "step back" the development. In this case, the proposed project will result in a threestory solid wall of development directly adjacent to the public boardwalk, with no "stepback" feature for upper levels as required by the LCP. Thus, the project will increase the degree of nonconformity.

In summary, portions of the duplex situated outside of the building setback areas are proposed to be removed yet the portions within the required building setback area (which are non-conforming) are proposed to remain. To allow what amounts to be a reconstruction without requiring that the entire duplex be brought into conformance with the LCP would be inconsistent with the intent and goals of the LCP. The extent of work will allow a significant expansion and renovation that will extend the economic life of the residence for another 75 years. Thus, it is essentially resulting in an entirely new

residential structure which will not resemble in design, floor area or likeness the existing structure at all. The applicant is proposing to essentially reconstruct the duplex, yet still maintain its non-conforming location which encroaches into the public right-of-way. In this particular case, the Commission finds that there are feasible alternatives to the proposed project which would eliminate its inconsistency with the Coastal Act policies Specifically, the duplex could be relocated further inland to comply with the yard area setback requirement. In addition, the privacy wall could also be removed if the residential duplex is relocated further inland to comply with the setback requirements that exist for new development today. Thus, given that there are feasible alternatives to the proposed development, the Commission finds that redevelopment of the site in the manner proposed is not consistent with the Chapter 3 policies of the Coastal Act or the certified LCP and, therefore, the finding of conformance with the certified Local Coastal Program cannot be made and the project should be denied.

- Local Coastal Planning. In addition to not compliance with Chapter 3 policies of the Coastal Act, the subject proposal also does not comply with the existing LCP provisions cited above. Specifically, the proposed project will result in increasing the degree of non-conformity of the existing structure. Specifically, the nonconforming setback on the first floor will remain unchanged but the setback of the existing second floor will be changed in addition to the construction of a new third floor. Currently the second floor setback meets LCP setback requirements. However, the proposed new second floor and the third floor will not as they are proposed to be setback 3 ft. from the property line, almost directly over the first floor. However, as noted above, the PDO requires that levels above the first level be setback further beyond the required first floor setback so as to "step back" the development. In this case, that setback should be 10 feet but the applicant proposes to observe only a 3 ft. setback. Thus, the proposed project will result in a three-story solid wall of development directly adjacent to the public boardwalk, with no "step-back feature for upper levels" as required by the LCP. Therefore, the Commission finds that the subject proposal would prejudice the ability of the City of San Diego to continue to implement its certified LCP for the Mission Beach area of the City of San Diego.
- 6. Consistency with the California Environmental Quality Act (CEQA). Section 13096 of the Commission's Code of Regulations requires Commission approval of Coastal Development Permits to be supported by a finding showing the permit, as conditioned, to be consistent with any applicable requirements of the California Environmental Quality Act (CEQA). Section 21080.5(d)(2)(A) of CEQA prohibits a proposed development from being approved if there are feasible alternatives or feasible mitigation measures available which would substantially lessen any significant adverse effect which the activity may have on the environment.

It is recommended that the proposed project be denied as it is not consistent with the public access and visual resource protection policies of the Coastal Act. As proposed, there are feasible alternatives or feasible mitigation measures available which would substantially lessen any significant adverse impact which the project would have on the environment. Such measures include: the removal of the privacy wall that presently

encroaches three feet into the public right-of-way and the relocation of the duplex further inland to observe all building setbacks for all proposed levels of the structure including the re-construction of the privacy wall on the western property line. Therefore, the Commission finds that the proposed project is not the least environmentally-damaging feasible alternative and cannot be found consistent with the requirements of the Coastal Act to conform to CEQA.

(G:\San Diego\Reports\2004\6-04-038 Jocis stfrpt.doc)

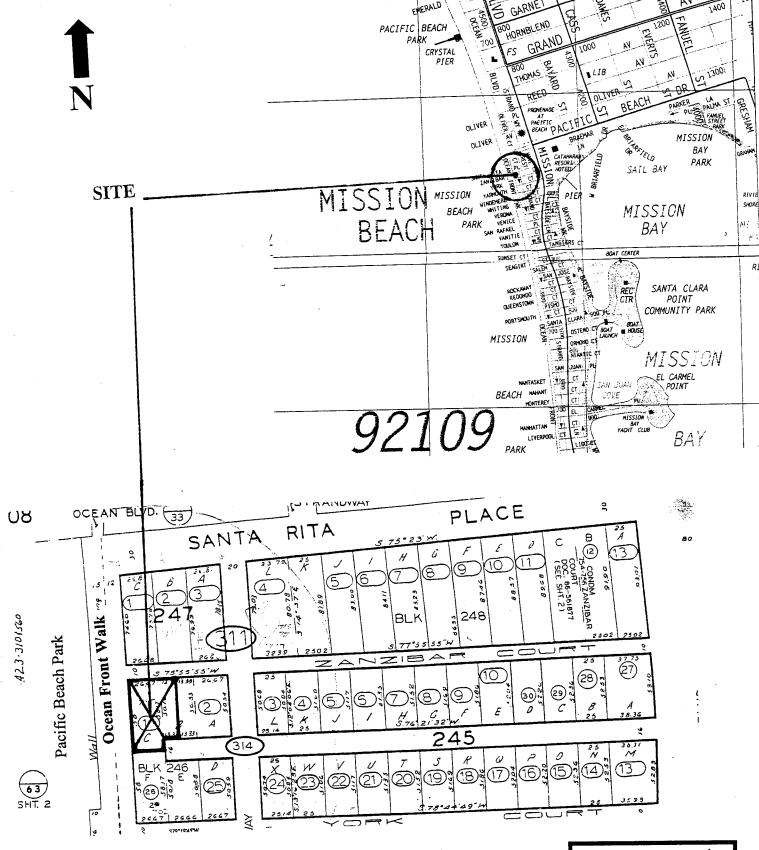


EXHIBIT NO. 1

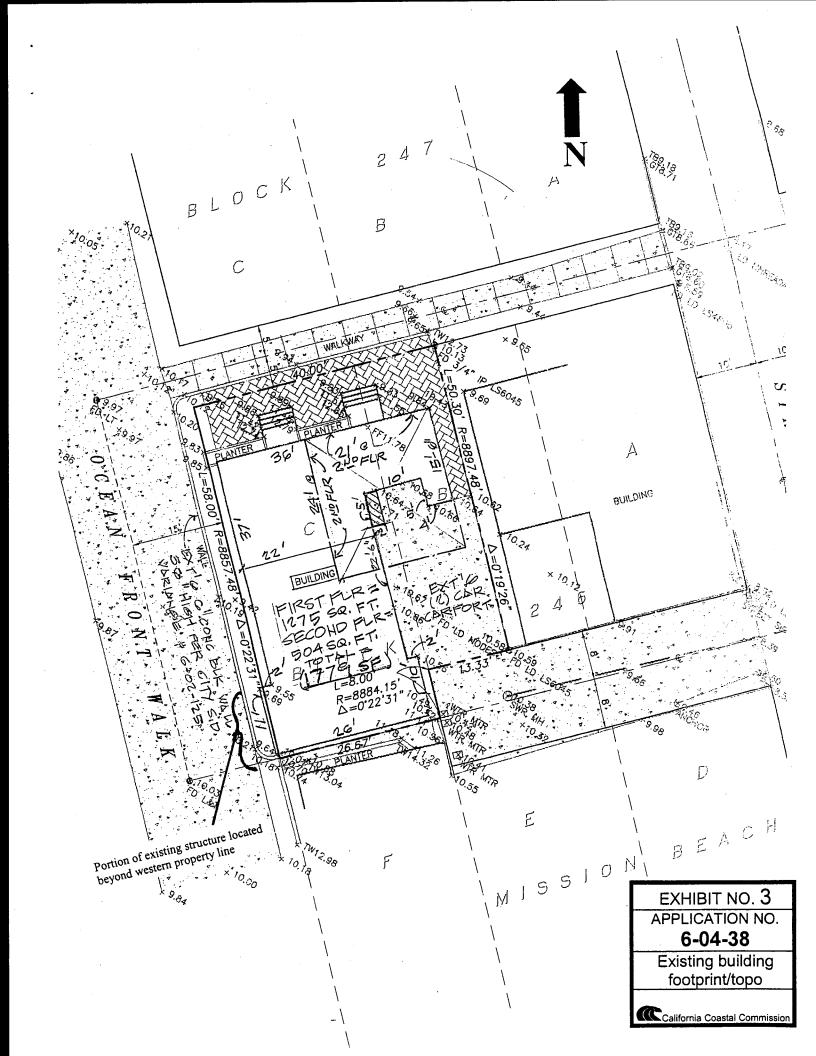
APPLICATION NO.
6-04-38

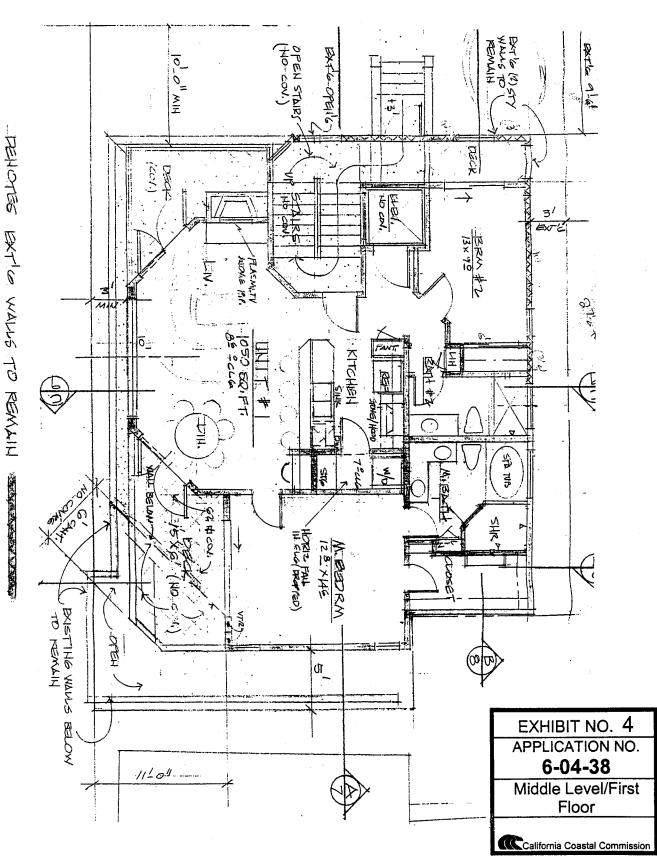
Location Map

California Coastal Commission

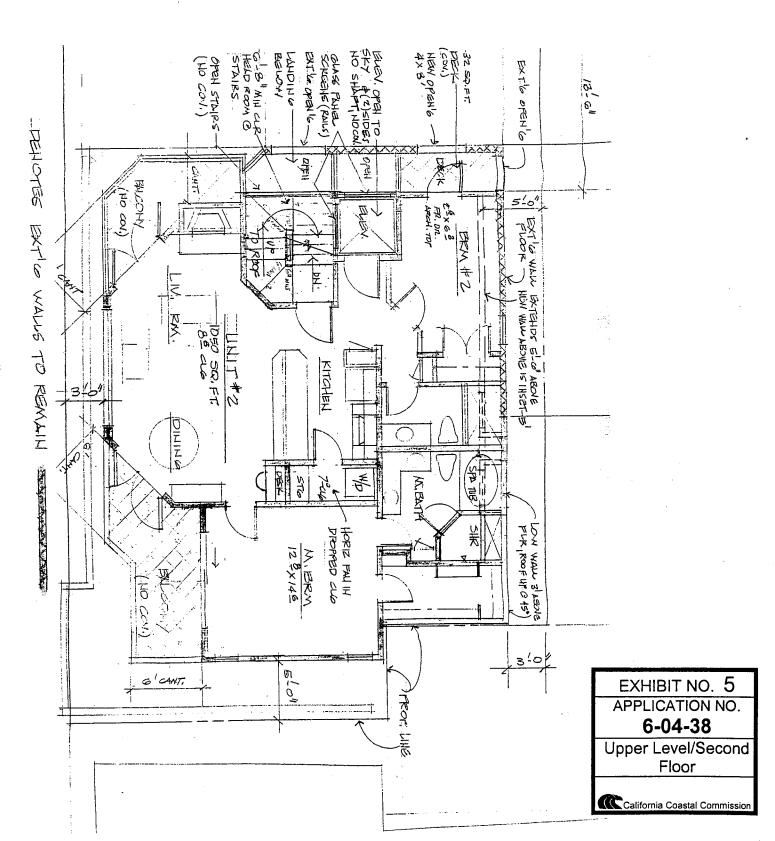
OVER 50% OF EXT'S EXT. WALLS TO REMAIN - YN CHOPSE WILL BE DEDICTED FROM TOTAL LIHEAU FOOTAGE HEM OPENINGS OF INCREASED EXTLE OPENINGS ACTUAL COVERAGE - 1303 SO.FT. MAX COVERAGE ALLOHED G5% OF 2213 SQ.FT. = MUDDLE LEVEL (FAR) UPPER LEVEL (PAR) MEN TOTAL FOOTAGE ALLOWED EXICTIVE LINES: アストアムのス FIRST PUR WISTING BYTERIOR PERMETER WAS 1438 SQ. FT. ALLOWED 107 S128 TROJECT DATA HEM TOTAL PAR (ACTUAL) - 2135 SQ. PT. TOTAL (LESS ALTERED OR HEN EVEN B) | 53 LIH, FT (137 LIH, MIN RECO OMER LEVEL (FAR) TOTAL TROOM PIRST FLOOR - 182 PH PF 272 LH, FT (50% = 136 111, FT 21 35 SQ.FT 35 60, FT. 2213 SQ. FT. 1275 SR.FT. 1050 SQ.FT 77484 504 SQ.FT. 356 SQ. FT. はして # 25 E PLAN & PARKING CHAIL FRONT WALK 617.50 ET (76% 50 FT BASIMPTED FROM FLAIR,) FOR PAPELLIO (8550 FT FAR) TREHICHES BYT'LE WALLS TO REMAIN PROPERTY OF THE PROPERTY OF T 1 2000 LY7 HOTE: MAX OF O'L ABOVE PARAME TO BE RAYED 24 IMILY FLANDES SOME ARE LOWER LEVEL ENTERNO. DA DOS TACK WALL THE 21. Hd 1/41=11011 POR BALLOHY AT BAT'S WALL CHITHONER TALINO) 2 LINE/ABOUT EXHIBIT NO. APPLICATION NO.
6-04-38
Site Plan #12 | 012. #12 | 804 1012 Ato at Italia accept (Jitill) y 人ののでかり PATE OF SEATER HAYANIH MURTY TO California Coastal Commissio

HOTEL SENERAL MECTINES FINDHE CONT PLANHING FOR KIMIENES

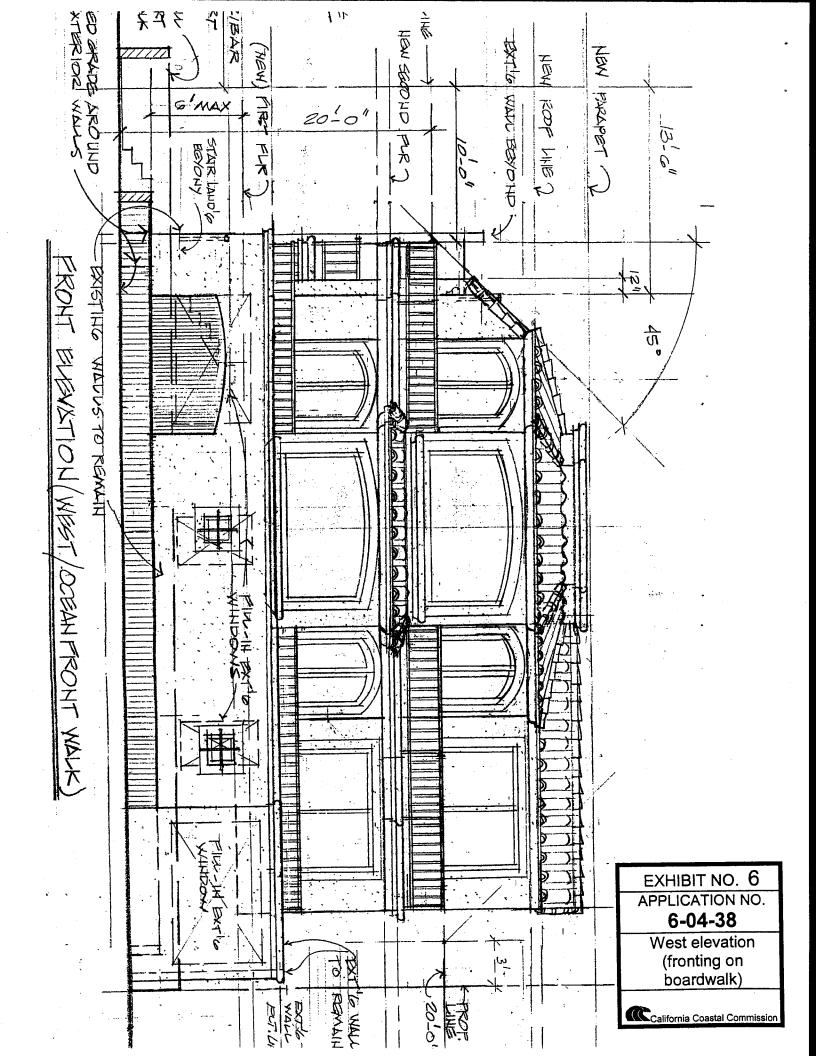


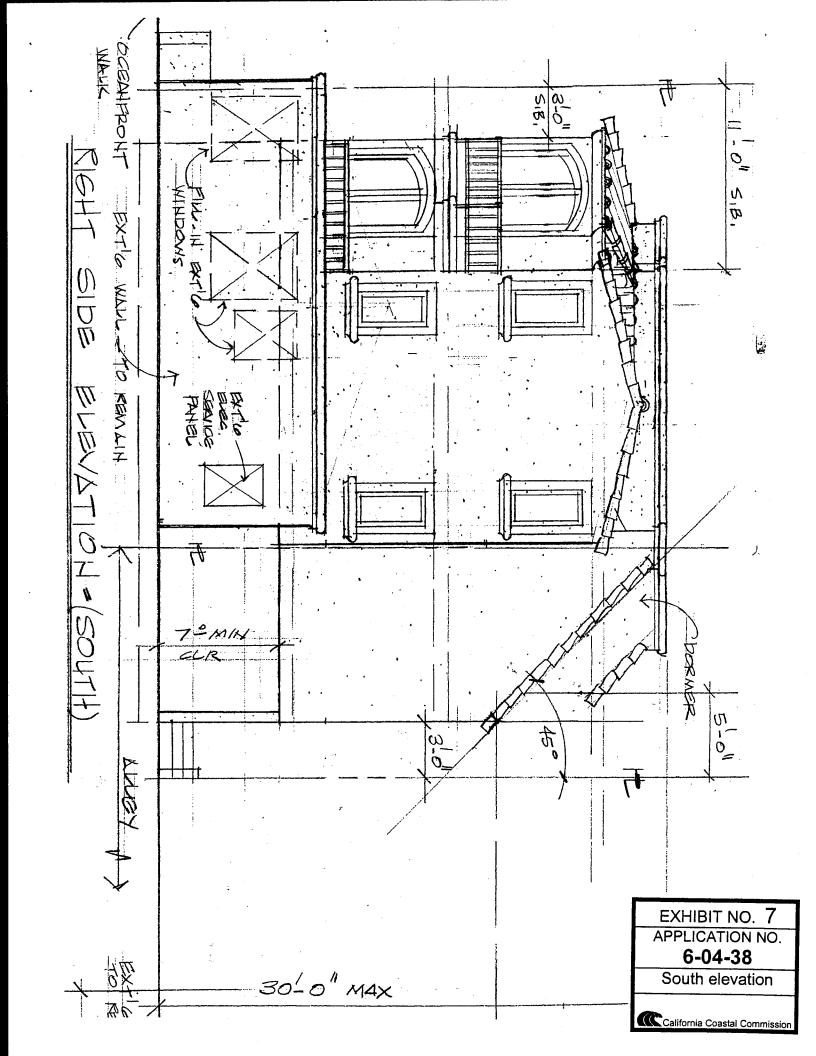


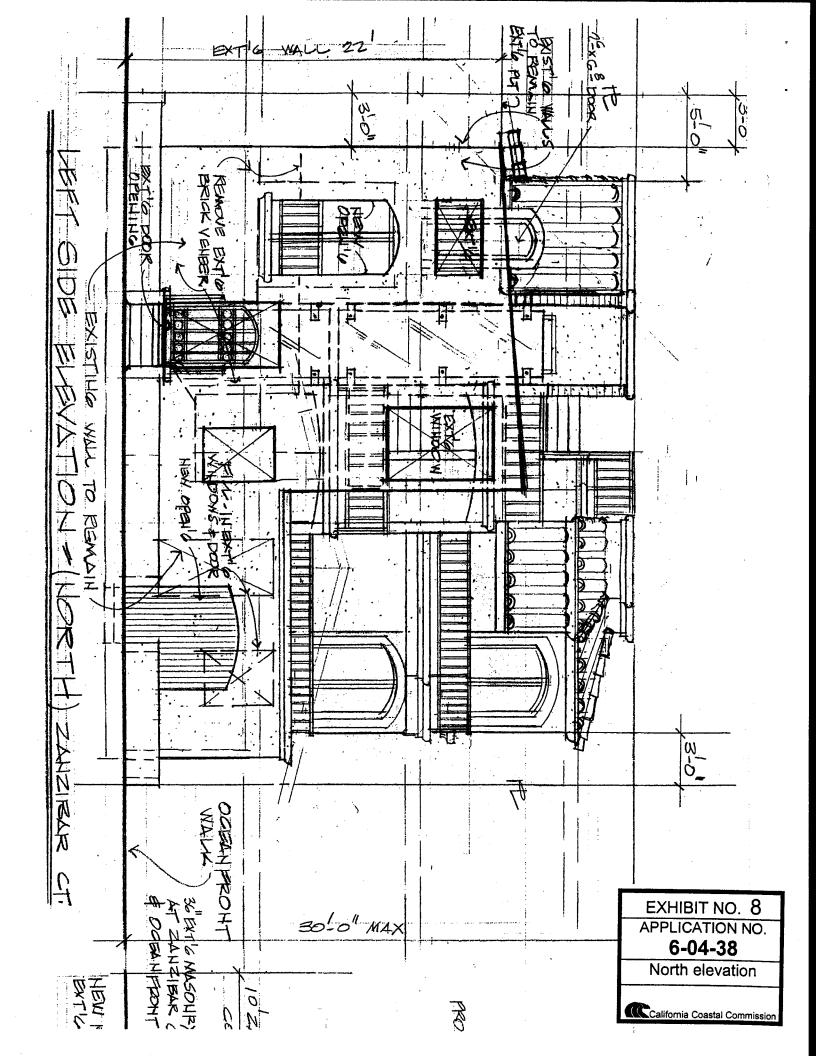
Ocean Front Walk

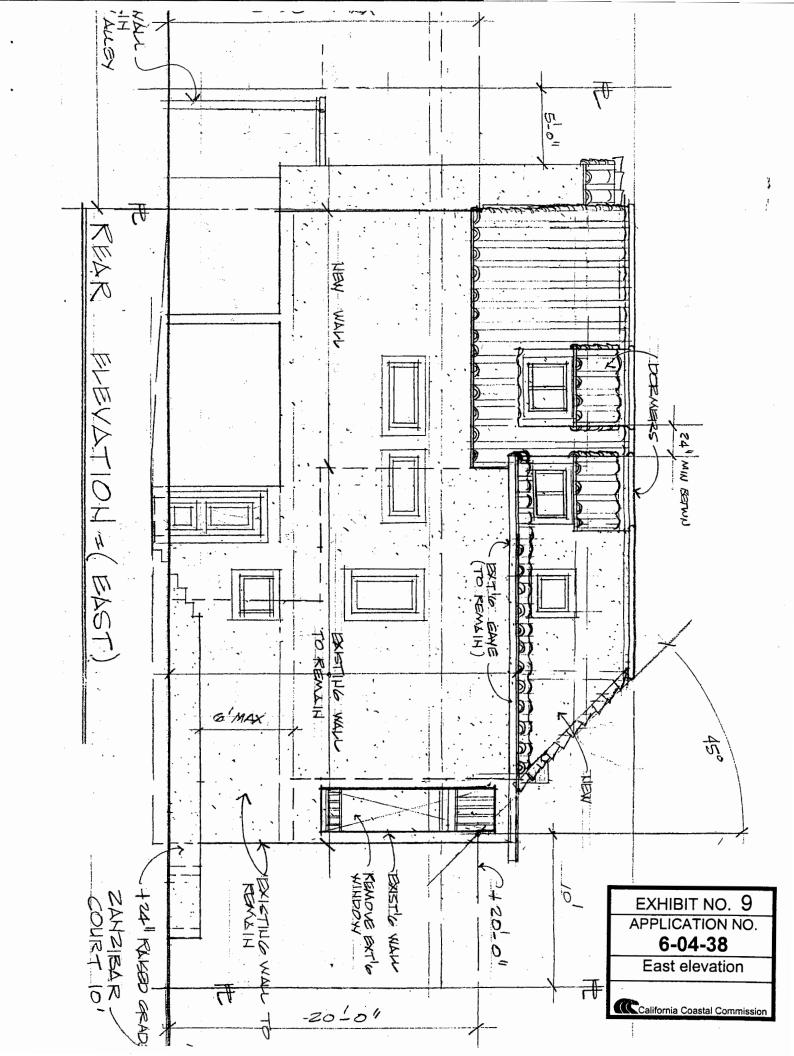


Ocean Front Walk











RECORDING REQUESTED BY:

City of San Diego

AND WHEN RECORDED MAIL TO:

THE CITY OF SAN DIEGO
DEVELOPMENT SERVICES DEPARTMENT
Land Development Review Division
1222 First Avenue, M.S. 501
San Diego, CA 92101-4155

THE ORIGINAL OF THIS DOCUMENT
WAS RECORDED ON JUN 14, 2002
DOCUMENT NUMBER 2002-0505264
GREGORY J. SMITH, COUNTY RECORDER
SAN DIEGO COUNTY RECORDER'S OFFICE
TIME: 8:53 AM

(THIS SPACE FOR RECORDER'S USE ONLY)

Deputy

Maintenance &

Removal Agreement

Page 1 of 5

California Coastal Commission

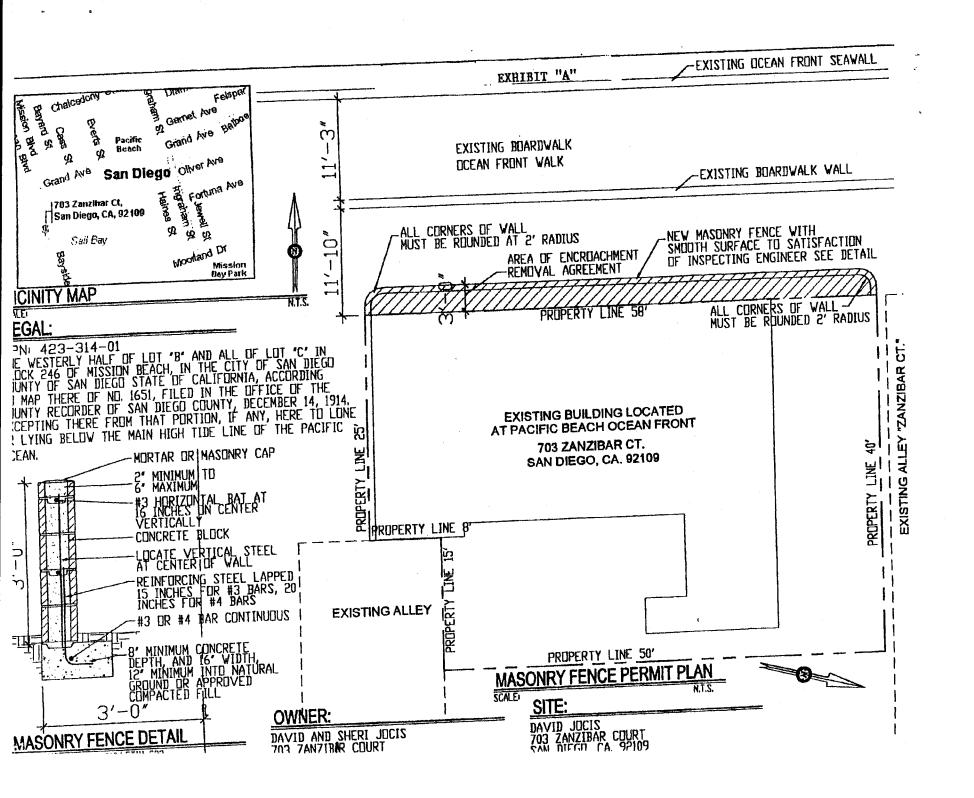
Encroachment Maintenance and Removal Agreement		
W.O. NO. 02-024-7	COORD	
In accordance with the provisions of Section The westerly half of Lot Band	on 62.0302 of the San Diego Municipal Code, the all of Lot C in block 246	he undersigned, the owner of <u>BEC MAP 1651</u>
'	(Legal Description)	1
in the City of San Diego, County of San Diego, State of install and maintain the improvements 3'high	MUSONCY Wall	
	for the	e use and benefit to the owner's
property, over, under and across the property located at_	Ocean Front Walk	
covenants, and agrees with the City of San Diego as fol	llows:	
(a) This agreement shall run with the land and the condition at the sole cost, risk and responsibility of the	the encroachment shall be installed and maintained of	or replaced in a safe and sanitary
Condition at the sole cost, that and responsioning of the	nes defend, indemnify and save the City free and ha	emless from and nav in full, any
and all claims, demands, losses, damages or expenses		
maintenance, state of use, repair or presence of the impro		
personal injury, disability, dismemberment, and death), i	illness losses, loss of or damage to property, damage	es, claims, liabilities or expenses
of any kind or nature to any person that causes or alleged	to be caused in whole or in part by the negligent act	or acts or omissions by the City,
its contractors, officers, agents or employees.		
	e or restore the encroachment as directed by the Cit	
notice by the City Manager's Representative [CMR] or,		
or within less than 30 days notice. If the property own	ner(s) fail(s) to remove, relocate or restore the end	croachment, the City Manager's
Representative may cause such work to be done, and the	he costs thereof shall be a lien against the property. a public facility within a right-of-way or easement,	
alternate right-of-way and to relocate said public facility	a public facility within a right-of-way of easterions,	e City whenever it is determined
by the City Manager's Representative that the City Fac		
the encroaching improvement(s).	antif camer or soonemisery pinese, september,	Juliania and to his promise
(e) Whatever rights and obligations were acc	quired by the City with respect to the rights-of-way	
continue in full force and effect and shall in no way be a		
improvement(s).		
(f) The property owner shall maintain a policy	y of liability insurance, with the City also named, in	an amount approved by the City
Engineer, which will protect the City from any potentia	al claims which may arise from the encroachments	i.
-n . /	SEE ATTACHED EXHIBITS	AED PROFES
A1141020.	'A'	SAMMAD
(Ode)	Paretrustual	1/ 12/20 3/2
L'unell Officer	See Dwg. Nos: <u>Construction</u> P	EXCURSITING 10
David VIJOCIS	For City Engineer	EXHIBIT NO. 10
(Print Name & Title)	APPROVED:	APPLICATION NO.
NjA	11/ / .	6-04-38
(Company)	By: A Januarale 6/4,	Encroachment

NOTE: NOTARY ACKNOWLEDGMENTS (FOR ALL SIGNATURES) MUST BE ATTACHED, PER CIV

To request this information in formats for persons with disabilities, call (619) 446-5446 or (80

DS- 3237 Revised 10/10/01

	<u>\$0\$0\$0\$0\$0\$0\$0\$0\$0\$0\$0\$0\$0\$0\$0\$0\$0\$0\$0</u>
State of California	}
County of San Diego	ss.
Southly of	
no Feb. 14 2002 pagara ma	Stacie L. Maxwell, Notary Public
Oate Detoit itte,	Name and Title of Officer (e.g., "Jane Doe, Notary Public")
personally appeared	Name(s) of Signer(s)
	personally known to me
	proved to me on the basis of satisfactory
	evidence
	to be the person(s) whose name(s) is/are
STACIE L MATINET	subscribed to the within instrument and
Commission of 12Clus	acknowledged to me that he/she/they executed
Residuy Public - California & San Diago Caur 1 F	the same in his/h er/their authorized
My Comm. Spires Junius 21.14	capacity(ies), and that by his/her/thei
	signature(s) on the instrument the person(s), o the entity upon behalf of which the person(s)
	acted, executed the instrument.
	WITNESS my hand and dfficial seal.
	Salu Li Mulli
Place Notary Seal Above	Signature of Notary Public
	OPTIONAL -
Though the information below is not required by	law, it may prove valuable to persons relying on the document and reattachment of this form to another document.
Description of Attached Document	* can
Title or Type of Document:	
Document Date:	Number of Pages:
bocomen bate.	Number of Pages.
Signer(s) Other Than Named Above:	
Capacity(les) Claimed by Signer	
Signer's Name:	RIGHT THUMBPRIN
☐ Individual	OF SIGNER Top of thumb here
☐ Corporate Officer — Title(s):	
☐ Partner — ☐ Limited ☐ General ☐ Attorney in Fact	
☐ Trustee	
☐ Guardian or Conservator	
☐ Other:	
D Offici.	· ·
Signer Is Representing:	



CITY MANAGER RESOLUTION NO. D-3071 PROJECT NO. 2833 ENCROACHMENT REMOVAL AGREEMENT NO. 6571 JOCIS RESIDENCE ERA

WHEREAS, DAVID V. and SHERI M. JOCIS, Owner/Permittee, filed an application with the City of San Diego for an Encroachment Removal Agreement to construct and maintain a 3'-0" high wall, encroaching up to three feet into the public right-of-way of Ocean Front Walk (as described in and by reference to the approved Exhibits "A" and corresponding conditions of approval for the associated Project No. 2833), and;

WHEREAS, the project site is located adjacent to 703-705 Zanzibar Court in the R-N zone of the Mission Beach Planned District, the Coastal Overlay and Coastal Height Limitation Overlay zones of the Mission Beach Precise Plan area, and;

WHEREAS, the project site is legally described as the westerly half of Lot B and all of Lot C, Block 246 of Mission Beach, Map 1651, and;

WHEREAS, on May 28, 2002, the City Manager of the City of San Diego considered Encroachment Removal Agreement No. 6571 pursuant to Section 62.0301 of the Municipal/Land Development Code of the City of San Diego, and;

WHEREAS, if the property is ever redeveloped, the encroachment shall be removed, and:

NOW, THEREFORE, BE IT RESOLVED by the City Manager of the City of San Diego as follows:

That the City Manager adopts the following written findings, dated May 28, 2002.

Encroachment Removal Agreement Findings:

1. The proposed development will not be detrimental to the public health, safety, and welfare.

The proposed project is a 3'-0" high concrete masonry wall which will encroach up to 3'-0" into the Ocean Front Walk public right-of-way adjacent to 703-705 Zanzibar Court. The encroachment is proposed in response to the widening of the Mission Beach Boardwalk and is in compliance with the criteria for encroachments in this area as permitted by the City Engineer and will be removed if the property is ever redeveloped. The proposed wall has been designed to be pedestrian oriented as required by the City Engineer. The wall will encroach no greater than 3'-0" into the Ocean Front Walk right-of-way, will be smooth surfaced and round capped and will have rounded corners, at least two-foot radius, to prevent injuries to the public that uses the boardwalk for recreation type purposes. Due to the location, the proposed wall would not be detrimental to the

public health, safety, and welfare.

2. The proposed development will comply with the applicable regulations of the Land Development Code.

The proposed wall would be located adjacent to a residential structure that was legally built on the property line. If the property is ever redeveloped, the wall will be removed. As proposed, the wall would comply with the applicable regulations of the Land Development Code for walls and fences in the public right-of way. Further the proposed wall would comply with the Mission Beach Precise Plan and Local Coastal Program Land Use Plan and the City of San Diego's General Plan and Progress Guide.

BE IT FURTHER RESOLVED that, based on the findings hereinbefore adopted by the City Manager, Encroachment Removal Agreement No. 6571, Project No. 2833 is hereby GRANTED by the City Manager to the referenced Owner/Permittee, in the form, exhibits, terms and conditions as set forth in Encroachment Removal Agreement No. 6571, a copy of which is attached hereto and made a part hereof.

Jeannette Temple

Development Project Manager

Development Services

Adopted on: May 28, 2002

CALIFORNIA COASTAL COMMISSION

San Diego Coast Area Office 7575 Metropolitan Drive, Suite 103 San Diego, CA 92108-4421 (619) 767-2370





NOV 2 0 2002

CALIFORNIA COASTAL COMMISSION SAN DIEGO COAST DISTRICT

Page:<u>1</u>

Date: November 12, 2002

Permit Application No.:6-02-125

COASTAL DEVELOPMENT PERMIT

On November 7, 2002, the California Coastal Commission granted to

David & Sheri Jocis

this permit subject to the attached Standard and Special conditions, for development consisting of

Construction of a new 3-foot high, 58-foot long concrete privacy wall extending into the 3' landscaped buffer area within public right-of-way, adjacent to and east of, the planned widened Ocean Front Walk, on a site containing an existing multi-family residence.

more specifically described in the application filed in the Commission offices.

The development is within the coastal zone at

703-705 Zanibar Court, Mission Beach, San Diego (San Diego County)

Issued on behalf of the California Coastal Commission by

PETER M. DOUGLAS Executive Director

By: Diana Lilly Coastal Program Analyst

ACKNOWLEDGMENT:

The undersigned permittee acknowledges receipt of this permit and agrees to abide by all terms and conditions thereof.

The undersigned permittee acknowledges that Government Code Section 818.4 which states in pertinent part that: "A Public entity is not liable for injury caused by the issuance... of any permit..." applies to the issuance of this permit.

IMPORTANT: THIS PERMIT IS NOT VALID UNLESS AND UNTIL A COPY OF THE PERMIT WITH THE SIGNED ACKNOWLEDGMENT HAS BEEN RETURNED TO THE COMMISSION OFFICE. 14 Cal. Admin. Code Section 13158(a).

///17/02 Date

Signature of Permittee

EXHIBIT NO. 11
APPLICATION NO.

6-04-38

CDP #6-02-125 for privacy wall on subject site

Page 1 of 2

California Coastal Commission

STANDARD CONDITIONS:

- 1. <u>Notice of Receipt and Acknowledgment.</u> The permit is not valid and development shall not commence until a copy of the permit, signed by the permittee or authorized agent, acknowledging receipt of the permit and acceptance of the terms and conditions, is returned to the Commission office.
- 2. <u>Expiration</u>. If development has not commenced, the permit will expire two years from the date on which the Commission voted on the application. Development shall be pursued in a diligent manner and completed in a reasonable period of time. Application for extension of the permit must be made prior to the expiration date.
- 3. <u>Interpretation.</u> Any questions of intent or interpretation of any condition will be resolved by the Executive Director or the Commission.
- 4. <u>Assignment.</u> The permit may be assigned to any qualified person, provided assignee files with the Commission an affidavit accepting all terms and conditions of the permit.
- 5. <u>Terms and Conditions Run with the Land.</u> These terms and conditions shall be perpetual, and it is the intention of the Commission and the permittee to bind all future owners and possessors of the subject property to the terms and conditions.

Special Conditions

The permit is subject to the following conditions:

- 1. <u>Boardwalk Encroachment/Storage and Staging Areas</u>. As proposed, the wall approved by Coastal Development Permit No. 6-02-125 shall be located no further west than the 3-foot wide landscaped buffer area, and shall not encroach into the planned widened public boardwalk (Ocean Front Walk). No construction staging or storage shall occur on the existing boardwalk, and construction activities shall not impede or block access on the existing boardwalk in any way.
- 2. <u>Future Removal of Permitted Encroachment</u>. If the existing structure along the boardwalk is substantially altered such that 50% or more of the existing walls are demolished or removed, the development authorized by this permit shall be removed in its entirety.

Receivem

MAY 1 2 2004

5-11-04

CALIFORNIA COASTAL COMMISSION SAN DIEGO-GEAST DISTRICT

Coastal Commission

7575 Metropolitan Dr Svite 103

San Diego, CA

Re: major renovation on building 703-705 ZANZIBAR CT.
MISSION BEACH

Dear Coastal Commission

Group (we have not taken any action as a group) also I was involved for ten years on the widening of the boardwalk

I have not seen the building plans But the current building has part of the building on a zero lot line next to the boardwalk It is the last ten feet of the building. This part of the structure should not be allowed to stay if there is a major renovation of this building.

The city allowed the homeowners to build the a new wall three feet into the public right away to protect the building in sease of wave destruction. As you can see the building north and south wall are back the three feet. Also the remains house is only 18 from the

EXHIBIT NO. 12

APPLICATION NO.

<u>6-04-38</u>

Letter of Opposition & photo

Page 1 of 3

California Coastal Commission

RECEIVED

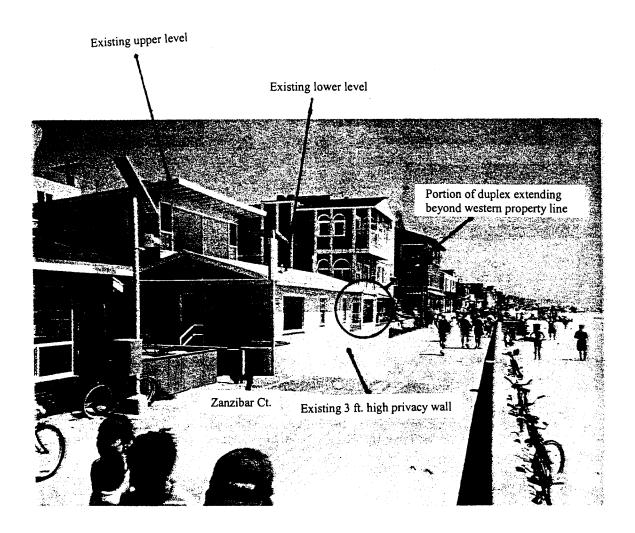
MAY 1 2 2004

boardwalk pight of way

CALIFORNIA COASTAL COMMISSION SAN DIEGO COAST DISTRICT

It the owner are doing major work on the second floor, they will not be allowed to build using the current O yard sorback or 18 inch sotback Thus they will have major work on the first tloor for support on the second or third floor. The building should be move back three feet from property line so the current wall can be move back three feet. Lack the total boardwalk access, the city backed down by allowing the homeowners to come into the boardwalk right-ot-way. They will never take that wall down it the Coastal Commission doesn't entoree the right of way, You can tell something is wrong, when the city allowed the new wall to be theer feet into right ot way even though most of the wall is back 18 planning group voted unamon's that it most of the building is not on the zero lot line the wall should not be into three took set back except for portion that is zero. The city sent out Terri Williams and another person. They ignered our vote. Thank you 714 CORONADO CT. 858-486-645 Mike Miger MIKE MEYER

SAN DIEGO



Looking south along public boardwalk (Ocean Front Walk)

•