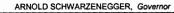
CALIFORNIA COASTAL COMMISSION SAN DIEGO AREA 7575 METROPOLITAN.DRIVE, SUITE 103 SAN DIEGO, CA 92108-4421 (619) 767-2370



Staff:LJM-SDStaff Report:10/27/05Hearing Date:11/16-18/05

RECORD PACKET COPY

### STAFF REPORT AND RECOMMENDATION ON APPEAL

LOCAL GOVERNMENT: City of San Diego

Thu 7c

DECISION: No Coastal Development Permit is Required

APPEAL NO.: A-6-LJS-05-071

APPLICANT: Victor Fargo

PROJECT DESCRIPTION: Demolition of an existing wooden deck and construction of a 25 ft. by 56 ft. split level pool with spa (with wooden decking surrounding it), including grading, on steep hillside in the rear yard of single-family residence on a 15,316 sq. ft. site located between the sea and the first public road parallel to the sea.

PROJECT LOCATION: 2610 Inyaha Lane, La Jolla, San Diego, San Diego County. APN 344-310-05

APPELLANTS: Patricia M. Masters and Douglas L. Inman

### **STAFF NOTES:**

At its August 9, 2005 hearing, the Commission found that a Substantial Issue exists with respect to the grounds on which the appeal was filed, in that the proposed project does require authorization via a coastal development permit, as it is not exempt from the permitting requirements of the Coastal Act. This report represents the de novo staff recommendation on the merits of the proposed project.

### SUMMARY OF STAFF RECOMMENDATION:

The staff recommends that the Commission deny the proposed project as it is inconsistent with the provisions of the certified Local Coastal Program (LCP) pertaining to protection of steep hillsides. The City's LCP includes development regulations for sites that contain steep hillsides. These regulations require that development avoid encroachment into steep hillsides and if encroachment is necessary to achieve reasonable use of the site, that such encroachment be minimized. In this particular case, while the site does contain steep hillsides, reasonable use has already been achieved. The subject site contains a relatively flat pad where the existing home is located and then slopes steeply down to the



A-6-LJS-05-071 Page 2

west and into a large natural canyon (Sumner Canyon) that extends to the Pacific Ocean. The proposed development will occur entirely on steep hillsides and includes grading of the entire hillside area, excavation of the hillside to accommodate the pool and then construction of the two-level pool down the hillside beginning approximately 20 ft. west of the existing home. The steep hillside regulations of the certified LCP are perfectly clear regarding the siting of accessory uses and specifically prohibit the construction of pools and spas on steep hillsides. Because the pool and spa are proposed entirely on the steep hillside portion of the site, inconsistent with the LCP provisions, staff recommends the Commission deny the proposed request.

STANDARD OF REVIEW: Certified City of San Diego Local Coastal Program and the public access and recreation policies of the Coastal Act.

### SUBSTANTIVE FILE DOCUMENTS: Certified City of San Diego Local Coastal Program (LCP); CDP #F6200

### I. PRELIMINARY STAFF RECOMMENDATION:

The staff recommends the Commission adopt the following resolution:

<u>MOTION</u>: I move that the Commission approve Coastal Development Permit No. A-6-LJS-05-071 for the development proposed by the applicant.

### STAFF RECOMMENDATION OF DENIAL:

Staff recommends a **NO** vote. Failure of this motion will result in denial of the permit and adoption of the following resolution and findings. The motion passes only by affirmative vote of a majority of the Commissioners present.

### **RESOLUTION TO DENY THE PERMIT:**

The Commission hereby denies a coastal development permit for the proposed development on the grounds that the development would not be in conformity with the provisions of the certified Local Coastal Program and the public access and recreation policies of the Coastal Act, and would result in significant adverse impacts on the environment within the meaning of the California Environmental Quality Act that are avoidable through feasible mitigation measures and/or alternatives to the proposal.

A-6-LJS-05-071 Page 3

### II. Findings and Declarations.

1. <u>Project Description/Permit History</u>. The proposed project involves the demolition of an existing approximately 18 ft. by 72 ft. wooden deck, grading (unknown amount) and construction of an approximately 25 ft. by 56 ft. split-level swimming pool/spa on a steep hillside in the rear yard of an existing single-family residence at 2610 Inyaha Lane in the La Jolla community of the City of San Diego. The project also includes a deck around the pool, a concrete/gunite slide down the face of the hillside that exits at the pool and landscaping of the remaining slope area. The project has been already partially constructed including the removal of the original deck, grading of the slope and construction of the concrete pool foundations and forming for the pool walls.

The subject site is located on the northwest end (cul-de-sac) of Inyaha Lane, just west of La Jolla Shores Drive (the first public road inland of the sea in this area) in the La Jolla community of the City of San Diego. The 15,316 sq. ft. lot contains a relatively flat pad where the existing home is located and then slopes steeply down to the west and into a large natural canyon (Sumner Canyon) that extends to the Pacific Ocean.

The creation of the lot (through a subdivision) and the construction of the home were originally approved by the City of San Diego Planning Commission on September 8, 1977 as part of a 5-unit Planed Residential Development (PRD) on 2.7 acres (PRD #114). Subsequently, on November 4, 1977, the Coastal Commission approved a coastal development permit (CDP) for the same development (ref. CDP #F6200). The CDP included special conditions that restricted development on those lots bordering the canvon (which includes the subject site) to the flat portions of the site such that no development could occur "west or canyonside of the 72.50 elevation line as indicated" on the project plans and that the development be graded such that drainage into Sumner Canvon was not increased significantly over that which occurred naturally. The 72.50 elevation line corresponds approximately with the edge of the steep hillside portions of the sites where the sloping hillside joins the flat pad on the canyon top. In March of 1978, the Commission approved an amendment to CDP #F6200 to reduce the number of residential units from five (5) to four (4). All other features and special conditions of the original approval remained the same. Upon review of the approved grading plans for the amended project. Commission staff confirmed that no grading was proposed or permitted beyond the canyon edge and no other coastal development permits or amendments to CDP #F6200 have since been approved by the City or the Coastal Commission for grading of the steep hillside.

However, in 1989, the City of San Diego approved an amendment to its original PRD to allow a 100 sq. ft. addition to the existing home at the subject site and a deck and lap pool in the rear yard of the home (ref. PRD =89-0734). At that time, the City had been delegated coastal development permit authority (authority was transferred in 1988). However, the City did not approve a corresponding CDP for the development approved by the PRD, as the Commission had done in 1977. Instead, the City exempted the project from coastal development permit review on the basis that it involved an improvement to a single-family home located between the sea and the first public road parallel to the sea that did not increase floor area by more than 10% (ref. City of San Diego old Municipal Code section 105.0204(A)3). While the residential addition was subsequently constructed, the pool and deck were not. Subsequently, the City approved further additions to the home. finding that the proposed residential additions were in "substantial conformance" with PRD #89-0734. Specifically, in November of 1993, the City authorized a 476.75 sq. ft. addition to the existing 4,000 sq. ft. home and the addition of a wooden deck in the rear yard extending west over the steep hillside portion of the site (ref. November 16, 1993 letter from Kevin Sulivan to Michael Brekka – Exhibit #5). This time, the proposal included more than a 10% addition of floor area to an existing home located between the first public road and the sea. Therefore, it did not qualify for the exemption in section 105.0204(A)3 of the City's old Municipal Code. Nevertheless, the City did not require a coastal development permit for the proposed addition. In addition, it appears the wooden deck authorized by the City, which extended beyond the edge of the slope, was inconsistent with the special condition of CDP #F6200 which required that no development extend west or canyonside of the 72.50 elevation line.

Relative to the subject development, the City of San Diego reviewed the initial request (which was for an earlier version of the presently-proposed pool) and found that the new proposed pool located on the steep hillside in the rear yard of the existing home did not require review under the City's delegated Coastal Act authority or issuance of a coastal development permit. In accordance with that determination, on April 5, 2004, the City issued Ministerial Permit #75384/PTS #29138 allowing the pool to be constructed. Subsequently, construction on the pool began and a number of complaints were filed with the City by neighbors claiming that the steep hillside area of the site was graded and that this grading extended beyond the property line into the open space area of Sumner Canyon. Upon review by City staff, it appeared that grading exceeded that authorized in the ministerial permit and work was required to stop. Since that time, the City has been coordinating with the applicant to get additional information and require plans for restoration of the area where grading extended beyond the property line into the canyon. During this time the project was revised by the applicant, shifting the pool approximately 10 ft. to the north and adding a deck around the pool, relocating the pool equipment and adding landscaping on the slopes surrounding the pool. Recently, the City once again authorized work to commence on this new pool project without requiring a coastal development permit. While the City's records do not indicate when construction was again permitted to continue, a landscape plan approval was stamped as approved by the City on April 29, 2005. Thus, it was sometime after this date that the City authorized the applicant to commence work on the now revised project.

On July 19, 2005 an appeal of the City's decision to not require a coastal development permit for the pool development was filed with the Commission. On August 9, 2005 the Commission found that the appeal raised a Substantial Issue, as the proposed project did not qualify for an exemption from Coastal Act permitting requirements pursuant to either the City's certified LCP or the regulations promulgated by the Commission to implement the Coastal Act.

While the project site is located within the City of San Diego' CDP permit jurisdiction, the project is being reviewed by the Commission on appeal. Thus, the standard of review is the certified LCP as well as the public access and recreation policies of the Coastal Act.

2. <u>Development on Steep Hillsides/Visual Resources</u>. The subject development involves the construction of a pool/spa on a steep hillside area of a site containing an existing single-family residence. Steep Hillsides are defined in the City's certified implementation plan (Land Development Code) as follows:

Steep hillsides means all lands that have a slope with a natural gradient of 25 percent (4 feet of horizontal distance for every 1 foot of vertical distance) or greater and a minimum elevation differential of 50 feet, or a natural gradient of 200 percent (1 foot of horizontal distance for every 2 feet of vertical distance) or greater and a minimum elevation differential of 10 feet.

The 15,316 sq. ft. project site contains an existing two-story single-family residence on the level portion of the lot adjacent to Inyaha Lane. West of the residence there is an existing tiled patio that extends approximately 16 ft. to 24 ft. from the home. Just beyond the edge of the patio, the site slopes steeply downward (greater than 25% gradient) to the western property line. From the property line westward, the slope continues down and into a large natural canyon (Sumner Canyon) that extends to the Pacific Ocean.

As cited above, in order for the project site to be considered a "steep hillside" under the City's LCP, three criteria must be met: 1) the land must have a slope with a natural gradient; 2) the slope must be 25 percent (4 feet of horizontal distance for every 1 foot of vertical distance) or greater; and, 3) there must be a minimum elevation differential of 50 feet. As is explained below, all three criteria are satisfied in this case.

It is not clear what, if any, vegetation existed on this steep hillside prior to the grading as the entire area has been cleared and graded. However, according to the applicant, native vegetation was not present on the slope as it had been removed to meet necessary brush management requirements for the home deck. While vegetation on hillside may have previously been removed to meet necessary fire safety regulations, such brush management requirements did not include grading (the presence of native vegetation on the slope is not necessary in determining whether or not the slope gradient is natural) and the gradient of the slope remains natural. As noted in the project description above, when the Coastal Commission approved development of the site, a special condition was placed on the permit to protect the steep hillside area and the adjacent Sumner Canyon which states:

### Special Conditions:

1. That no development occur to the west or canyonside of the 72.50 elevation line as indicated on the attached plot plan. [ref Exhibit Nos. 9 &10 attached] This would prevent any filling or supportive structures which may create or contribute significantly to erosion or geologic instability of the site.

The findings supporting this condition state that:

...adherence to Special Condition 1 will effectively assure that development along the canyon rim will not create nor contribute significantly to erosion or geologic instability while providing for preservation of the canyon rim natural landforms. [emphasis added]

Subsequently, the permit was amended to reduce the development from 5 to 4 units (ref. Exhibit #11 attached). Specifically, the amended project description is as follows:

PROPOSED AMENDMENT: The applicant proposes to reduce the number of residences from five to four. The amended project would result in more landscaped open space and less building coverage. All the special conditions attached to the original approval remain in force. [emphasis added]

In reviewing the amended project plans, Commission staff determined that the proposed home at 2610 Invaha Lane, while increased slightly in size (approximately 250 sq. ft.), was re-sited further back from the top of the slope than the originally-approved home and now included a deck extending slightly beyond the top edge of the slope. As the approved grading plans do not show any grading beyond the top of the slope, it is assumed the portion of the deck that extended beyond the top of slope was cantilevered. This would be consistent with the previous special conditions that prohibited development beyond the top of slope to prevent any filling or supportive structures. No other coastal development permits have been issued to authorize development or grading beyond the top of the slope.

The applicant's consultants have suggested that the proposed pool is not on a steep hillside because the slope is not a "natural gradient," as it was previously graded. In support of their claim, the applicant's consultants have presented a copy of a grading plan produced in connection with the original PRD approval that purports to show grading beyond the top of the slope (ref. Exhibit #8 – Page 17 of 62). They suggest that this plan represents evidence that the Commission has not considered the slope to be a steep hillside. However, this plan is not the approved grading plan for the project, but instead represents an old plan that was required to be revised by the Commission's approval of the original PRD (but that has also been modified by the consultant). Thus, the history of the Commission's review of this plan proves just the opposite of what the applicant's consultant claims. Neither the original approval for 5 units, nor the amended project (4 units) allowed grading to occur beyond the canvon rim. As noted above, the original 5unit PRD approval by the Commission required that the project be revised such that no development occur beyond the canyon rim (72.50 elevation). Exhibit #9 (attached) is a copy of the original Coastal Commission staff report for the 5-unit PRD that includes an exhibit depicting the canyon area and the 72.50 elevation beyond which no development was permitted to extend. Exhibit #9 also includes a copy of the site plan for the original 5-unit PRD approved by the Coastal Commission, which includes a note "CANYON AREA (not to be developed)" as the darkened area. The topography on the plan that the applicant's representative claim is proposed grading is noted as "existing topography", not proposed grading. In addition, the approved grading plans for the approved PRD, as amended, clearly show no grading beyond the canyon rim, and no such grading could have been allowed consistent with the conditions listed above.

The applicant's claim, that the amended project deleted the requirement to maintain all development behind the 72.50 elevation, is also not correct. Again, as noted above, the revised project approved by the Commission in 1978 only reduced the project from 5 units to 4 units and specifically noted that "[a]ll the special conditions attached to the original approval remain in force." Thus, if any grading has occurred on the steep hillside portion of the site, it was done without proper authorization and is inconsistent with the Commission's approval as originally issued or as amended. Therefore, the western facing slope where the pool/spa is proposed must be considered a "natural gradient".

It should be noted that there was a violation complaint filed in 1979. This complaint indicated that grading had occurred beyond the edge of the canyon inconsistent with the Commission's approval of the subdivision. While the applicant's representative claims that the Commission did not pursue the complaint because the project had been revised to allow grading over the canyon edge, this too is not correct. No records, other than the violation complaint, exist regarding this matter. There is no records or any evidence that would suggest that the Commission dismissed the complaint because it had allowed grading over the canyon rim. In fact, it is not clear if the complaint even pertains to the slope on the subject site. In addition, even if the complaint did apply to the subject site, there could be many reasons why the Commission did not prosecute it to completion, and the fact that the Commission from enforcing the applicable restriction now. In any case, this complaint does not in any way support the applicant's claim that the Coastal Commission authorized grading beyond the canyon rim nor that the western facing slope of the subject site should not be considered a "natural gradient".

In addition, the project plans for the original development and the proposed pool documented that the slope on which the pool is proposed has a gradient of greater than 25 percent. Lastly, while the elevational differential on the subject site is less than 50 ft. (approximately 25 ft in elevation drop from the top of the slope to the western property line), the LCP includes a provision explaining how the elevation differential is to be calculated and expressly stating that an off-site analysis of the adjacent property is appropriate to determine whether the slopes on the subject site are part of a steep hillside

A-6-LJS-05-071 Page 8

system that extends off-site and exceeds the 50-foot elevational differential requirement. As cited above, the LCP provides that if the 50-foot elevation is met when considering the extension of the steep hillsides off-site, the subject site will be subject to the steep hillside regulations. In this particular case, the hillside continues well past the western property line with a total elevational differential of greater than 100 ft. Therefore, based on the above discussion, the subject site meets all of the LCP requirements to be considered a steep hillside.

Given that the project site is considered a steep hillside, the Steep Hillside Regulations of the certified LCP apply unless the development is exempt from coastal development permit review. The Commission has already found that project is not exempt from coastal development permit review as detailed in the findings for Substantial Issue, which are herein incorporated by reference (ref. Coastal Commission Substantial Issue Staff Report #A-6-LJS-05-071 dated July 28, 2005). Therefore, the Steep Hillside Regulations of the City's LCP apply and state, in part:

Policy 4 (Page 51/52) of the Natural Resources and Open Space Element of the certified La Jolla LUP states, in part:

### 4. Steep Hillsides

- a. The City shall apply the Environmentally Sensitive Lands regulations to all new development on property in La Jolla having slopes with a natural gradient of 25 percent or greater and a minimum differential of 50 feet. The Environmentally Sensitive Lands regulations provide supplementary development regulations to underlying zones such as development encroachment limits for natural steep slopes, erosion control measures and compliance with design standards identified in the Steep Hillside Guidelines. Development on steep hillsides shall avoid encroachment into such hillsides to the maximum extent possible. When encroachment limitations standards contained in the plan. These regulations assure that development occurs in a manner that protects the natural and topographic character of the hillsides as well as insure that development does not create soil erosion or contribute to slide damage and the silting of lower slopes. Disturbed portions of steep hillsides shall be revegetated or restored to the extent possible.
- b. The City shall not issue a development permit for a project located on steep hillsides in La Jolla, unless all the policies, recommendations and conditions identified in this plan element are met.

Plan Recommendation 5 (Pages 61-64) of the Natural Resources and Open Space Element of the certified La Jolla LUP states, in part:

A-6-LJS-05-071 Page 9

### 5. Steep Hillsides

In addition to the recommendations contained in the Residential Element of this plan and the requirements of the Land Development Code, including the Environmentally Sensitive Lands regulations and the Steep Hillside Guidelines of the Land Development Manual, the following Hillside Development Guidelines shall be used as requirements in evaluating new development on all properties containing slopes in La Jolla which equal or exceed 25 percent:

a. .... Keep driveways, parking areas, tennis courts, swimming pools, and other accessory uses to a minimum, and locate then on more level portions of the site in slopes below 25 percent.

### [...]

k. Set back large residential structures from the top of steep hillsides so that the design and site placement of a proposed project respect the existing natural landform and steep hillside character of the site. This is especially important for those locations that are visible from natural open space systems, parklands, major coastal access routes and the seashore. The reservation of the natural character of these areas depends upon minimizing visual intrusions.

The Environmentally Sensitive Lands (ESL) Regulations of the City's Land Development Code address development on steep hillsides. The following provisions of the ESL Regulations are applicable to the proposed development.

### Section 143.0110 When Environmentally Sensitive Lands Regulations Apply

This division applies to all proposed development when environmentally sensitive lands are present on the premises.

- (a) Where any portion of the premises contains any of the following environmentally sensitive lands, this division shall apply to the entire premises, unless otherwise provided in this division:
  - (1) Sensitive biological resources:
  - (2) Steep hillsides:
  - [...]

<u>Section 143.0113</u> Determination of Location of Environmentally Sensitive Lands. Applicability of Division and Decision Process

- (a) In connection with any permit application for development on a parcel, the applicant shall provide the information used to determine the existence and location of environmentally sensitive lands in accordance with Section 112.0102(b).
- (b) Based on a project-specific analysis and the best scientific information available, the City manager shall determine the existence and precise location of environmentally sensitive lands on the premises.

### Section 143.0142 Development Regulations for Steep Hillsides

Development that proposes encroachment into steep hillsides or that does not qualify for an exemption pursuant to Section 143.0110(c) [not applicable here] is subject to the following regulations and the Steep Hillside Guidelines in the Land Development Manual.

[...]

(4) Within the Coastal Overlay Zone, steep hillsides shall be preserved in their natural state and coastal development on steep hillsides containing sensitive biological resources or mapped as Viewshed or Geologic Hazard on Map C-720 shall avoid encroachment into such steep hillsides to the maximum extent possible.

[...]

- (b) All development occurring in steep hillsides shall comply with the design standards identified in the Steep Hillside Guidelines in the Land Development Manual for the type of development proposed.
- (i) Any increase in runoff resulting from the development of the site shall be directed away from any steep hillside areas and either into an existing or newly improved public storm drain system or onto a street developed with a gutter system or public right-of-way designated to carry surface drainage run-off.
- (h) All development on steep hillsides located in La Jolla or La Jolla Shores Community Plan areas, shall, in addition to meeting all other requirements of this section, be found consistent with the Hillside Development Guidelines set forth in the La Jolla – La Jolla Shores Local Coastal Program land use plan.

In order to help the City interpret the development regulations for steep hillsides, the City of San Diego has developed the Steep Hillside Guidelines (which are included as a

component of the City's certified LCP). The following provisions of the guidelines are applicable to the proposed development.

### Steep Hillside Guidelines Introduction

The Steep Hillside Guidelines are divided into four sections, each providing standards and guidelines intended to assist in the interpretation and implementation of the development regulations for steep hillsides contained in Chapter 14, Article 3, Division 1, Environmentally Sensitive Lands. Every proposed development that encroaches into steep hillsides will be subject to the Environmentally Sensitive Lands Regulations and will be evaluated for conformance with the Steep Hillside Guidelines as part of the review process for the required Neighborhood Development Permit, site Development Permit or Coastal Development Permit. [emphasis added]

[...]

1 1

### Section 1 DESCRIPTION OF REGULATIONS

### (A) <u>143.0110</u> When Environmentally Sensitive Lands Regulations Apply

Generally, the steep hillside regulations of the environmentally Sensitive Lands regulations are applicable when development is proposed on a site containing any portions with a natural gradient of a least 25 percent (25 feet of vertical distance for every 100 feet of horizontal distance) and a vertical elevation of at least 50 feet....

 $[\ldots]$ 

### (B) <u>143.0113</u> Determination of Location of Environmentally Sensitive Lands. Applicability of Division and Decision Process

The determination of the precise location of the steep hillsides on a site shall be made with the information submitted by the applicant, and any other information available, including City maps and records and site inspections....Within the Coastal Overlay Zone, a Neighborhood Development Permit or Site Development Permit is required whenever steep hillsides are located on the premises regardless of encroachment into the steep hillside, and a Coastal Development Permit is required for all coastal development, unless exempt pursuant to Section 126.0704 of the Coastal Development Permit procedures.

If the site contains steep hillsides but does not have 50 feet of vertical elevation, an off-site analysis of the adjacent property(s) must be made to determine whether the steep hillsides on the subject site are part of a steep hillside system that extends off-site and exceeds the 50-foot elevation. See Diagram 1-2. If the 50foot elevation is met when considering the extension of the steep hillsides off-site, the subject site will be subject to the steep hillside regulations.

[...]

(4)(a) Within the Costal Overlay Zone, projects proposing to encroach into steep hillsides shall be subject to the discretionary regulation identified in Section 143.0142(a)(4) of the Environmentally Sensitive Lands regulations. Projects shall be evaluated on a case-by-case basis to determine if encroachment, as defined in Section 143.0142(a)(4)(D) of the Environmentally Sensitive Lands regulations, can be permitted. It is the intent of the regulations and the Steep Hillside Guidelines that development be located on the least sensitive portions of a site and that encroachment into areas containing steep hillsides, sensitive biological resources, geologic hazards, view corridors identified in adopted land use plans or viewsheds designated on Map C-720, be avoided or minimized if unavoidable. Projects proposing to encroach into steep hillsides shall demonstrate conformance with the Environmentally Sensitive Lands regulations and the Design Standards in Section II of the Steep Hillside Guidelines and result in the most sensitive design possible.

Encroachment shall not be permitted for the following:

- Projects where the encroachment is solely for purpose of achieving the maximum allowable development area;
- Accessory uses or accessory structures including, but not limited to patios. decks, swimming pools, spas, tennis courts, other recreational areas or facilities, and detached garages. ... [emphasis added]

[...]

As noted in the project description, the subject site contains an existing single-family residence with a rear yard patio. The western portion of the site slopes steeply down from the patio. Beyond the western property line the steep slopes continue to the west and into a large natural canyon (Sumner Canyon) that extends to the Pacific Ocean. Sumner Canyon and the surrounding area is for the most part natural. Single-family residential development does border the canyon, but is set back along the canyon tim. For the most part, no structures extend beyond the canyon rim into the adjacent steep natural hillsides. The purpose and intent of the Steep Hillside Regulations is to assure that development occurs in a manner that protects the overall quality of the resources and the natural and topographic character of the area. The reservation of the natural character

of these areas depends upon minimizing visual intrusions. This is especially important for those locations that are visible from natural open space systems, as is the case with the subject proposal, which is located adjacent to, and is visible from, the Scripps Coastal Reserve.

т #

The proposed development will occur entirely on steep hillsides and includes removal of an existing wooden deck, grading of the entire hillside area, excavation of the hillside to accommodate the pool and then construction of the two-level pool on the steep hillside. The above-cited steep hillside regulations require that development on steep hillsides be avoided and that if unavoidable, development be minimized. The LCP provisions allow for some encroachment into steep hillsides, but only in those circumstances where such an encroachment cannot be avoided due to a predominance of steep slopes rendering the site otherwise undevelopable. For the proposed development, such is not the case. The applicant already has achieved reasonable use of the site with the existing single-family residence and its associated vard and patio areas, which were constructed on the flat, nonsteep portions of the site. As such, based on the above-cited LCP provisions, there is no requirement that encroachment onto steep hillsides be permitted. More importantly, as cited above, the steep hillside guidelines specifically prohibit encroachment into steep hillsides for accessory improvements such as swimming pools and spas. Thus, the proposed swimming pool and spa on steep hillsides is not consistent with the certified LCP and therefore must be denied.

3. Public Access. Section 30210 of the Coastal Act is applicable and states:

In carrying out the requirement of Section 4 of Article X of the California Constitution, maximum access, which shall be conspicuously posted, and recreational opportunities shall be provided for all the people consistent with public safety needs and the need to protect public rights, rights of private property owners, and natural resource areas from overuse.

In addition. Section 30212 of the Coastal Act pertains to the proposed development and states, in part:

(a) Public access from the nearest public roadway to the shoreline and along the coast shall be provided in new development projects except where:

(1) it is inconsistent with public safety, military security needs, or the protection of fragile coastal resources.

(2) adequate access exists nearby, or.

Upon reliance of these policies of the Coastal Act, the certified La Jolla-La Jolla Shores LCP contains policies to protect public access, which include the following:

La Jolla's relationship to the sea should be maintained. Existing physical and

visual access to the shoreline and ocean should be protected and improved.

New development should not prevent or unduly restrict access to beaches or other recreational areas.

Vertical Access

 ...In all new development between the nearest coastal roadway and the shoreline the City will make a determination of the need to provide additional vertical access easements based upon the following criteria:

[...]

e) public safety hazards and feasibility of reducing such hazards. [...]

The subject site is located on the northwest end (cul-de-sac) of Inyaha Lane, just west of La Jolla Shores Drive (the first public road in this area) in the La Jolla community of the City of San Diego. The project site contains a relatively flat pad where the existing home is located and then slopes steeply down to the west and into a large natural canyon (Sumner Canyon) that extends to the Pacific Ocean. Currently, no formal public access into Sumner Canyon from the subject site is provided, nor would such access be desirable due to the steepness of the canyon and the need to protect the habitat values of the canyon. There is an access path that loops through the nearby Scripps Coastal Reserve available to the public off of La Jolla Farms Road, approximately 2 blocks north and west of the subject site. However, due to the extensive canyon system, no direct public access to the shoreline is available in the surrounding area. In any case, the proposed project will not adversely affect public access and recreation policies of the Coastal Act.

5. <u>Violation of Coastal Act</u>. Unpermitted development has occurred on the subject site without the required coastal development permit, and is a violation of the Coastal Act. While the City of San Diego did authorize work to begin on the pool, the City's decision to allow such work to occur without issuing the required coastal development permit for the pool project was appealed to the Coastal Commission on July 19, 2005. On July 27, 2005, the applicant was informed of the appeal by Coastal Commission staff and instructed to stop work on the development, because once an appeal is filed, the City's authorization was "stayed" pending the outcome of the appeal. However, the applicant did not stop work on the development until the Executive Director issued an Executive Director Cease and Desist Order on August 12, 2005.

Although construction has taken place prior to submission of this permit application, consideration of this application by the Commission has been based solely upon the policies and provisions of the certified City of San Diego LCP as well as the public access and recreation policies of Chapter 3 of the Coastal Act. Review of this permit application does not constitute a waiver of any legal action with regard to the alleged

violation nor does it constitute an admission as to the legality of any development undertaken on the subject site without a coastal permit.

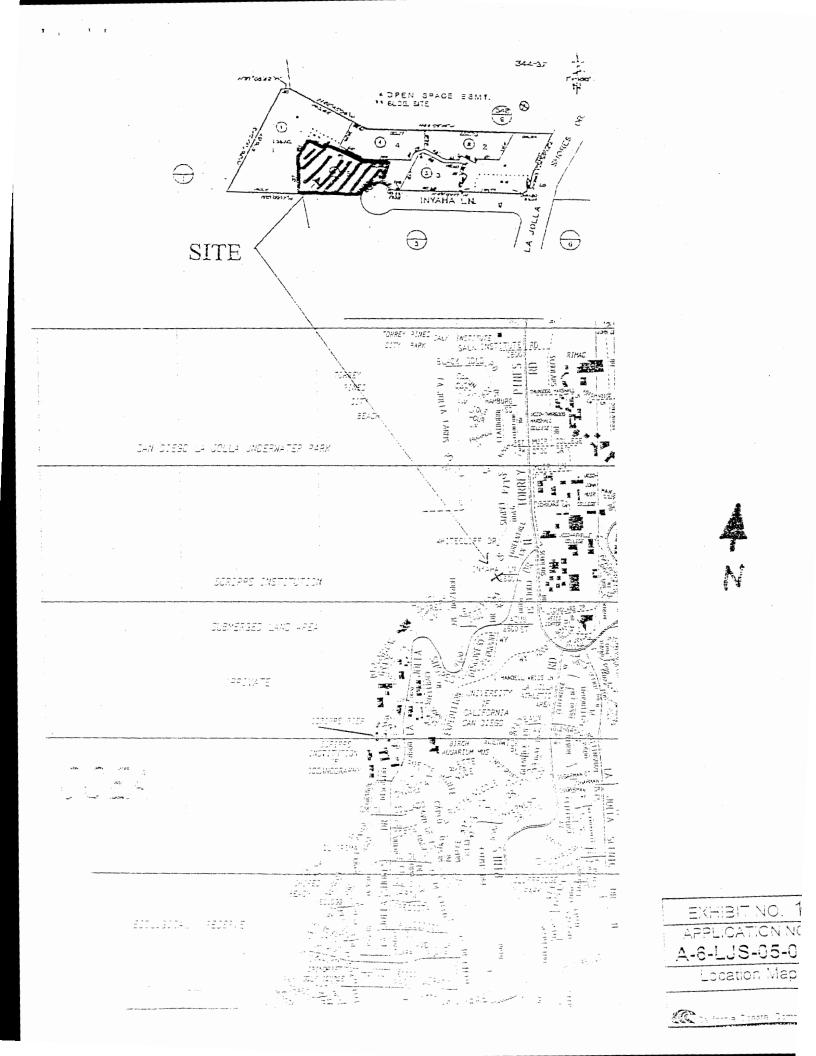
6. Local Coastal Planning. The City of San Diego has a certified LCP and has been issuing coastal development permits for its areas of jurisdiction, including the La Jolla area, since 1988. The subject site is zoned and designated for residential use in the certified LCP. The proposed swimming pool and spa is consistent with that zone and designation. However, the subject site contains a steep hillside and is subject to the Steep Hillside Regulations of the City's implementation plan. The pool and spa proposed on the steep hillside portion of the site are not consistent with the Steep Hillside Regulations nor the policies and provisions of the certified La Jolla-La Jolla Shores Land Use Plan relative to protection of steep hillsides. Therefore, the Commission finds that the subject proposal would prejudice the ability of the City of San Diego to continue to implement its certified LCP consistently for the La Jolla area of the City of San Diego.


7. <u>California Environmental Quality Act (CEQA)</u>. Section 13096 of the Commission's Code of Regulations requires Commission approval of coastal development permits to be supported by a finding showing the permit to be consistent with any applicable requirements of the California Environmental Quality Act (CEQA). Section 21080.5(d)(2)(A) of CEQA prohibits a proposed development from being approved if there are feasible alternatives or feasible mitigation measures available, which would substantially lessen any significant adverse effect that the activity may have on the environment.

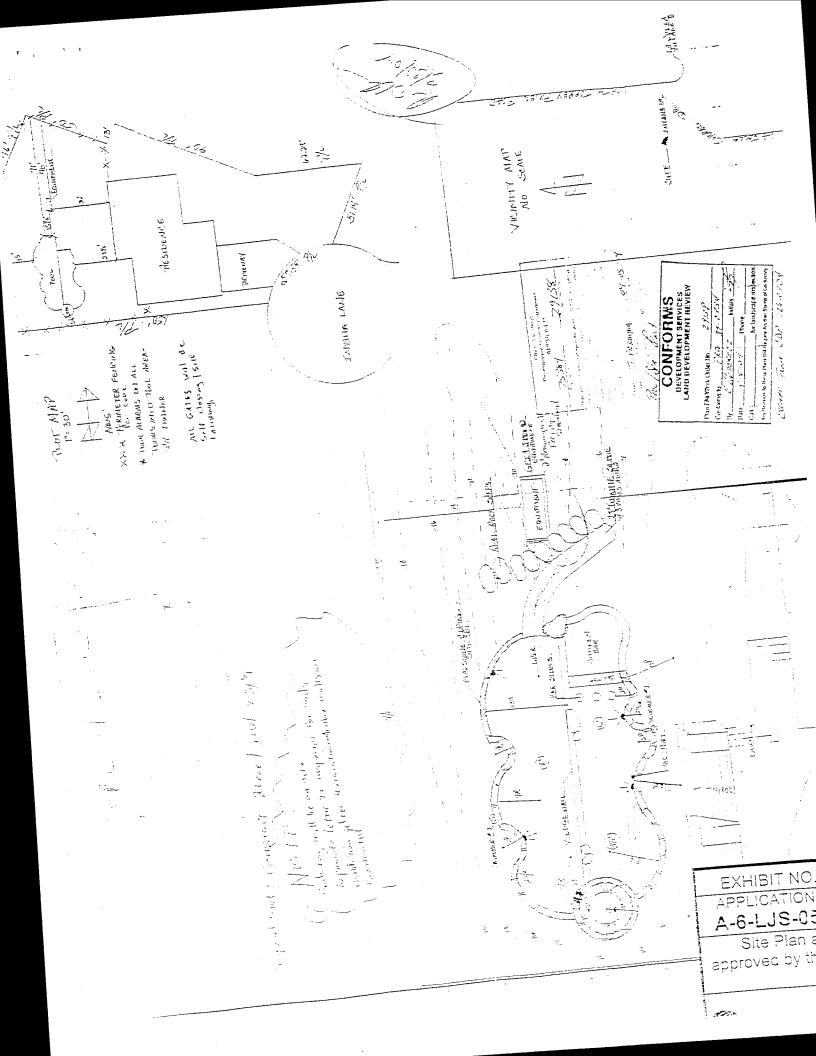
As discussed above, the proposed development of a pool and spa on the steep hillside on at the site of an existing single-family residence is inconsistent with the policies of the certified La Jolla-La Jolla Shores LCP Land Use Plan as well as with the Steep Hillsides Regulations of the City's Land Development Code. The proposed improvements would not only alter natural landforms, they would also result in visual impacts from public vantage points and scenic areas. In addition, there are feasible alternatives to the proposed development. These feasible alternatives include the no project alternative or siting the swimming pool and spa within the existing tiled patio area on the flat portion of the site next to the home without encroaching beyond the slope edge and into the steep hillside portion of the site. These alternative would eliminate all hillside impacts, alteration of natural landforms and would minimize adverse visual impacts associated with the proposed development. Therefore, the Commission finds that the proposed project is not the least environmentally damaging feasible alternative and must be denied.

(G. San Diego Reports Appears 26: 5 AssocialSo South Pargosie new attributes)

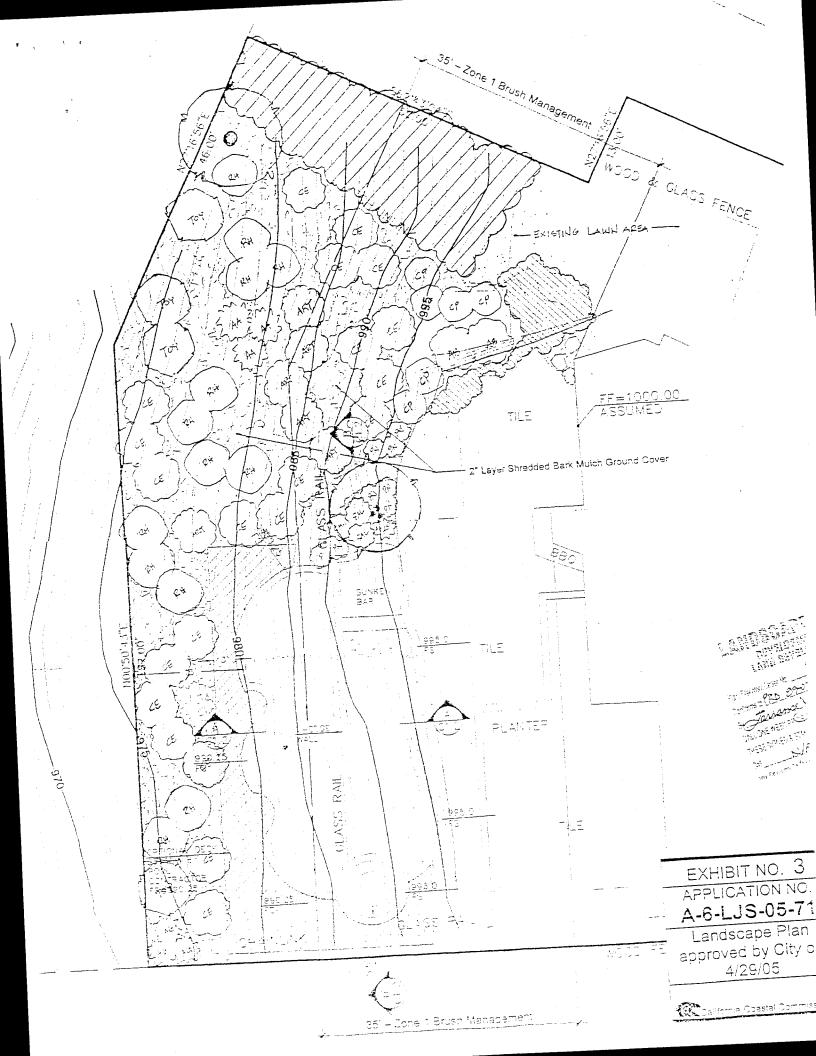
• •



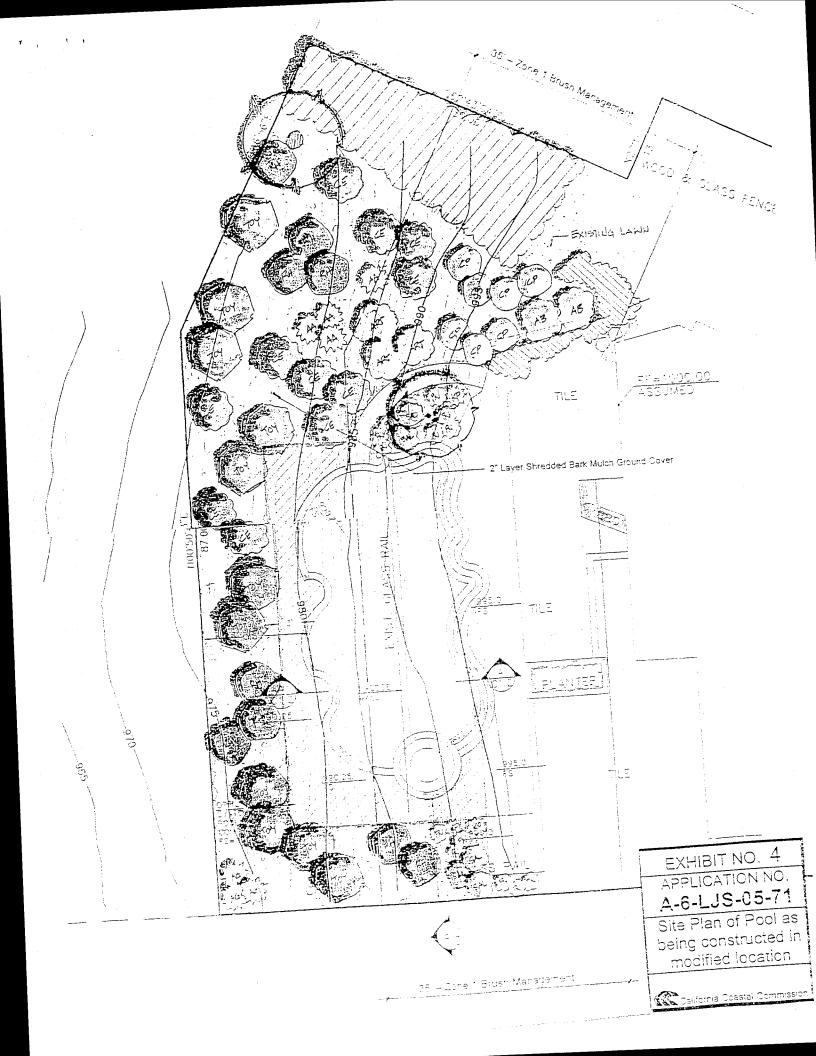




) I , **T** .



•



• • . ана страна с Страна страна

.



# SAN DIEGO

CITY ADMINISTRATION BUILDING + 302 C STREET • SAN DIEGO, CALIFORNIA 22101

PLANNING

Development and Environmental Planning Division

November 16, 1993

Michael Brekka 4310 Taos drive San Diego, Ca 92117

SUBJECT: REQUEST FOR 2610 INVAHA SUBSTANTIAL CONFORMITY LANE RESIDENCE REVIEW (PD 168 1 0734)

Dear Michael:

The Planning Department 1 for substantial conform modifications to the abov the above-referenced project/permit as described the Planning Department dated November 2 1002 completed

previously approv be generally con approved permit I and development The requested sted facilities and site improvement changes to the approved permit for this project have been determined to ly consistent with the intent, terms and conditions of ermit no. 89-0734, as well as other relevant regulations pment guidelines in effect. no. 89-0734, a guidelines in

this request for substantial approved (revised Exhibit "A") file no. 89-0734. related correspondence conformance review and will be placed nce pertaining to shall be stamped in the associated

All the the approved per unless otherwise Representative. applicable and relevant approved permit shall ess otherwise specified remain by the remain in f Planning full s of approval as full effect fo nning Director ດ ເກ H O T 0 H or this site, or Designated

OFF FF COU ր rt have ve any questions 236-6716. T L B D B L Eu I t'ne above, please contact Ă₩

Sincerely,

allerin

Revin Sullivan Associate Planner, DEP

Ω () •• project ca Marcela Es Ana Maria I case file(s) Escobar, Planning 1a Gutolerren, Eco g Devertment Development

EXHIBIT NO. 5 APPLICATION NO. A-6-LJS-05-71 Substantial Conformance Lette

2 .v Coastei Ssuucc

MICHAEL L. BREKKA, AIA 4310 TAOS DRIVE SAN DIEGO, CALIFORNIA 92117 (619) 482-7250-456- 0153

November 8, 1993

89/017

Planning Department Review Staff City of San Diego Planning Department 202 'C' Street, Fourth Floor San Diego, CA 92101

RE: Minor addition to the residence at 2610 Inyaha Lane, La Jolla, California.

Dear Review Staff:


This is a request for a Substantial Conformity Review for an addition of 476.75 sq. ft. to an existing residence in a small PRD in La Jolla containing 4 residences. Approval of a similar request was obtained on this property on August 26, 1993.


This request is for a minor modification to the originally approved addition described above. The additions to the residence are in two areas: the west side of the dining room (total addition of 82.00 sq. ft.) and the west side of the family room (total addition of 394.75 sq. ft.).

It is also the desire of this application to obtain permission to extend an exterior terrace on the west side of the property similar to what was approved in the recent PRD #89-0734.

The accompanying site plan indicates the precise location and dimensions of the desired additions to this residence. If you have any questions concerning this project or if you need additional information please feel free to call me at (619) 456-0153. I truly appreciate your time and efforts toward finding this improvement as substantially conforming to the intent and spirit of PRD's #114 and #89-0734.

Respectfully submitted,

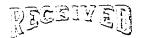




• • A-6-LJS-05-071 – Fargo Appeal



• . .



SEP 2 7-2005

CALIFORNIA COASTAL SQUIMEL COASTAL SQUIMETRASON CAST DISTRICT

# PETERSON & PRICE

LAWYERS

655 West Broadway, Suite 1660 San Diego, CA 92101-3301 Telephone (619) 234-0361 Fax (619) 234-4786

www.petersonprice.com

File No.

5947.002 Via Messenger & By Certified Mail/Return Receipt Requested

### Sectember 21, 2005

Mr. Lee McEachern, District Regulatory Supervisor California Coastal Commission 7575 Metropolitan Drive, Suite 103 San Diego, CA 92108-4402

> Re: Inyaha LLC Pool Construction Your File No.: Coastal Commission Appeal #A-6-LDS-05-071/Fargo

Dear Lee:

EDWARD F WHITTLER MARSHAL A. SCARR MATTHEW A. PETERCON LARRY N. MURNANE CHRISTOPHER J. CONNOLLY

VICTORIA E ADAMS ERIC I. PROSSER ELOISE H. FEINSTEIN

C,

We have carefully reviewed the Staff Report that you prepared for the Coastal Commission hearing on Substantial Issue and offer the following evidence which contradicts many of the assertions in that Report and upon which the Coastal Commission relied in determining that the untimely appeal relied a Substantial Issue.

As you know, we have sent to Mr. Peter Douglas a letter dated August 25, 2005 which included a tremendous amount of evidence and factual support challenging the appeal, the determination of Substantial Issue, and the Coastal Commission's jurisdiction over the apove referenced matter. That letter contained a copy of a letter that was sent to Peter Douglas from Pailamany & Associates dated August 10, 2005, a



Mr. Lee McEachern, District Regulatory Supervisor California Coastal Commission September 21, 2005 Page 2

letter addressed to Pallamary & Associates from Christian Wheeler Engineering dated August 11, 2005, a letter to Mr. Pallamary from Farrington Engineering dated August 11, 2005, and a letter to Mr. Pallamary dated August 22, 2005 from Farrington Engineering as well as various photographs and exhibits depicting the current condition of the property.

It is our understanding that the basis for your conclusion that a Substantial Issue exists, is as follows:

- 1. The original Coastal Development Permit for the PRD established a contour line beyond which development was not authorized.
- 2. The site contains Environmentally Sensitive Lands ("ESL"), and in particular steep hillsides as defined by the ESL Regulations.
- 3. The site contains sensitive habitat.
- 4. The site is geologically unstable.

As you can see by the attached Report provided to me from Pallamary & Associates dated September 19, 2005, all four of the conclusions that you reached in determining Substantial Issue have no validity.

2 4 6 2

Mr. Lee McEachern, District Regulatory Supervisor California Coastal Commission September 21, 2005 Page 3

### Contour Line

As you know, on March 8, 1978, the Coastal Commission approved a nonmaterial amendment to the original PRD which authorized further development beyond the 72.50 elevation line.

## No ESL/Steep "Natural" Hillsides

The site and lot in question does <u>not</u> contain ESL. The slopes were not natural as documented within your own files. The 25% slopes were not natural as there was existing fill, non-native vegetation and other non-native plants present on the site. The minimum elevation differential of 50 feet is not met. As such, the provisions of the ESL Regulations within the San Diego Municipal Code are not applicable to the site.

There is no ESHA on the property as determined both by the biological surveys that were presented to you as well as the information contained within your files. In addition, significant evidence was presented to you in the site reconnaissance and history (see attached September 19, 2005 letter).

### Geologic Stability

Finally, as you can see in the attached Report beginning at page 6 and as indicated in the attached Christian Wheeler Engineering letter to Pallamany & Associates dated September 12, 2005 the site is geologically stable. With the exception of the cut slopes that were created for the construction of the pool, all factors of safety are met.

Mr. Lee McEachern, District Regulatory Supervisor California Coastal Commission September 21, 2005 Page 4 In addition, the factors of safety for the cut slopes will be met when the pool retaining

walls and structure have been completed.

recommendation which was presented to the Coastal Commission for the determination We hope that this information is helpful to you in correcting the previous Staff of Substantial Issue.

included within the Staff Report for the California Coastal Commission's consideration of We would respectfully request that this letter including all of the attachments be and that the Coastal Commission does not have appellate jurisdiction over a Ministerial As you know, we assert that the appeal was not timely Permit which was issued by the City of San Diego for the construction of this pool. the above referenced appeal.

Thank you for your courtesy.

Sincerely,

PETERSON & PRICE A Professional Corporation

Matthew A. Peterson

Victor Fargo Enclosures ij

 $\mathbf{n}$ 

ر لار

# Pallamary & Associates Land Use Consultants

September 19, 2005

Matthew A. Peterson, Esq. Peterson & Price, APC 530 B Street Suite 1700 San Diego, CA 92101

Re: Inyaha LLC Pool Construction 2610 Inyaha Lane, La Jolla

Dear Matt,

(O) 858-454-4094

(F) 858-454-4667

File No. 04-1014



SEP 2 2 2005

CALIFORNIA COASTAL COMMISSION SAN DIEGO COAST DISTRICT

In accordance with the Cease and Desist Order issued by the California Coastal Commission (CCC) in connection with the above referenced matter, I have reviewed and considered the various documents on file with the CCC. Accordingly I have used this material as the basis for this report. As noted in my previous communications, the CCC has taken an action without availing itself of its duty to first examine the existing files. Once one reviews these file, he/she will learn that the development activity that is occurring has been properly approved and is permissible. In spite of this grave oversight by CCC staff, based upon my review of the CCC files, I have learned the following.

The premises known as 2610 Inyaha Lane was first conceived in 1977 when the City of San Diego (City) and the California Coastal Commission (CCC) approved a five lot residential subdivision permitting development on this site. A short time later, the initial project was revised to allow development into sections of the canyon. The pool and spa currently subject to the Cease and Desist order are located in one of these areas. It is worth noting that when the project was modified, the developer eliminated a proposed foot path into the canyon and the density of the project was reduced from five units to four units. In return, more open space was created. A series of exhibits are enclosed herewith to assist you in following this report. A brief chronology is as follows:

### PROPERTY HISTORY

• <u>September 8, 1977</u> City approves PRD Permit No. 114. a 5-lot subdivision with condition "An open space easement shall be granted and shown on said map on all areas not shown for building sites."

- <u>October 11, 1977</u> City approves a five residential lot subdivision.
- <u>November 4, 1977</u> CCC issues Coastal Development Permit No.

mpallamary § pipeline.com

5 0 40 2

September 19, 2005

File No. 04-1014

### Matthew A. Peterson, Esq.

F6200, authorizing PRD No. 114 for the five homes with the proviso: "That no development occurs west or canyon side of the 72.50 elevation line as indicated on the attached plot plan. This would prevent any filling or supportive structures which may create or contribute significantly to erosion or geological instability of the site."

- <u>March 8, 1978</u> CCC approves a non material amendment "reducing the number of residences to be built from five to four. The amendment resulted in more landscaped open space, less building coverage overall and no increase in building height. This amendment allowed construction of a viewing platform and development of the 2610 Inyaha Lane property to occur west of the canyon side and beyond the 72.50 elevation. This modification to the previously approved project was negotiated between the developer, City and CCC as it reduced the project density and created more open space. The balance of the subdivision was set aside as permanent open space.
- <u>October 13, 1978</u> F6200.

CCC issues a one year extension for Permit No.

- June-July 1979 Grading commences on the approved subdivision and fill material is placed west of the canyon side and beyond the 72.50 elevation in accordance with the approved site plan.
- July 18, 1979 Louise C. Arnold of 2425 Ellen Town Road files a complaint with CCC over an alleged grading violation, to wit: "Grading has pushed dirt over edge of canyon my recollection is that houses were to be pulled back away from edge so patios and grading would not encroach on canyon. She notes in her description of the project that it is a "5-house PRD." Note: The complaint was based upon the mistaken belief that the conditions associated with the original five lot subdivision were still in effect. With the exception of the permissible encroachment into the canyon, this was true. Because this condition had been revised, the complaint was not pursued by CCC as the revised site plan approved by CCC allowed this activity to occur and the previous restriction on limiting development west of the canyon side and beyond the 72.50 elevation had been rescinded.
- <u>November 16, 1989</u> City issues an environmental "Negative Declaration" for an amendment to the existing PRD. This permit was for an expansion to the existing home along with the construction of a deck and a swimming pool. In describing the western portion of the property, the City report notes: "The portion of the site, located within the Hillside Review Overlay Zone, has been previously disturbed by grading and landscaping. The area is presently vegetated with weedy grasses and eucalyptus trees." This is consistent with the observations made by Ms. Arnoid ten years earlier and it is in accordance with the development activities approved by City and CCC.

6 2 62

File No. 04-1014

Matthew A. Peterson, Esq.

- November 29, 1989 City approves PRD 89-0734 authorizing an expansion to the house along with an elevated deck and a swimming pool. Note: In connection with the issuance of this permit. City required a 35-foot Brush Management Zone 1 adjacent to the existing deck. The Zone 1 Brush Management extends into the open space lot.
- <u>November 16, 1993</u> City issues a Substantial Conformance plan to allow an additional 82 feet to the dining room and 398 feet to the family room and expand the deck and terrace. Note: The expansion to the existing home and the construction of the elevated deck and terrace were completed, thereby utilizing and vesting PRD 89-0737.
- <u>October 2003</u> Wild fires ravage San Diego and city canyons are subjected to fire hazard exposure.
- <u>December 5, 2003</u> City issues revised brush management guidelines requiring extended brush management zone. Note: Owner subsequently notified by City that he has to clear the combustible vegetation behind his home and into the disturbed canyon area.
- <u>April 5, 2004</u> City issues ministerial building permit No. 75384 (PTS 29138) authorizing removal of the elevated deck and the construction of a pool and spa.
- June 2004 June 2005 Several neighbors south of the property file a series
  of complaints with City. Numerous meetings were held, technical reports were
  prepared and construction was suspended pending the outcome of the review of
  the various reports. City and CCC staff review the plans and construction activity
  and construction resumes. Neither City nor CCC expresses any concerns or
  problems with the permitted work.
- July 19, 2005 The neighbors who filed the complaints over the previous year file an appeal with CCC over City's issuance of the ministerial permit for the appeal. Note: In their appeal, they state that they are appealing the building permit that was issued by City on April 5, 2004 (15 months earlier).
- July 28, 2005 CCC staff issues it report and recommendation that CCC find substantial issue and set the matter for a *de novo* hearing. Note: The staff report was issued without staff having reviewed any of the existing files and approved projects plans. The report was not based upon any factual information.
- <u>August 3, 2005</u> Representatives for the owner of 2610 Inyaha Lane notify CCC staff of owner's request for continuance of the scheduled August 9, 2005 CCC meeting that staff set for the substantial issue determination. The

7 0 62

File No. 04-1014

Matthew A. Peterson, Esq.

owner challenges this untimely appeal and submits waiver of time limits on August 4, 2005 and August 5, 2005 and formally requests that CCC hearing be postponed to provide owner with an opportunity to review and respond to the untimely and invalid appeal

- <u>August 9, 2005</u> CCC meeting held. CCC does not take testimony regarding owner's request for postponement and does not allow for any public testimony on the merits of the appeal. CCC does not postpone hearing and finds that the appeal raises a "substantial issue" based upon the erroneous belief that the subject property is Environmentally Sensitive Land (ESL).
- <u>August 11, 2005</u> CCC issues a Notice of Intent to issue a Cease and Desist Order.

August 12, 2005
 CCC issues the Certain Control of CCCC issues the Certain Control of CCC issues the

### CCC issues the Cease and Desist Order

#### NO ENVIRONMENTALLY SENSITIVE LANDS/NO ESHA

As noted above, CCC Staff and the Executive Director, in issuing the Cease and Desist Order, have asserted that the site contains *Environmentally Sensitive Lands* (ESL). In order to evaluate the veracity of this assertion, we must refer to the City of San Diego Municipal Code (SDMC). Therein, I note the following provision:

§143.0110 When Environmentally Sensitive Lands Regulations Apply

This division applies to all proposed *development* when *environmentally sensitive lands* are present <u>on the *premises*</u>. [See definition below]

(a) Where any portion of the *premises* contains any of the following *environmentally sensitive lands*, this division shall apply to the entire *premises*, unless otherwise provided in this division:

(1) Sensitive biological resources;

(2) Steep hillsides;

(3) Coastal beaches (including V zones);

(4) Sensitive coastal bluffs; and

(5) Special Flood Hazard Areas (except V zones).

As is evident, the subject property does not contain Coastal Beaches. Sensitive Coastal Bluffs or Special Flood Hazard Areas. The property is not identified as a beach or

80442

File No. 04-1014

#### Matthew A. Peterson, Esq.

coastal bluff on Map C-713. The subject lot does not contain any sensitive habitat or ESHA. As noted in the City's 1989 environmental assessment, the west end of the property contained Eucalyptus trees and weeds, none of which are considered to be sensitive biological resources or ESHA. This was recently substantiated in a report prepared by Mooney and Associates. A recent inspection of the unearthed soil discloses the existing of old asphalt and construction debris in the hillside. And, as documented by the CCC 27 years ago, the site was graded and disturbed and did not contain any "natural" slopes. In 1978 the CCC approved additional development in the rear of the property.

The CCC staff report for the substantial issue hearing also erroneously states that the property includes sensitive "steep" slopes. As the basis for this statement, the report cites the offsite open space lot and canyon area as the foundation for this opinion. This opinion is in contradiction with the provisions of the San Diego Municipal Code (SDMC). As is well know, in order to apply this section to the subject Parcel, one must first identify the *premises*. "Premises" is defined in the SDMC as follows:

*Premises* mean an area of land with its *structures* that, because of its unity of use, is regarded as the smallest conveyable unit.

CCC Staff subsequently stated that because the subject property "contained" ESL. Even though there is less than 50 feet of relief across the lot (another prerequisite discussed below), staff still asserted that the ESL influence could extend into the subject property because *there was ESL on the adjacent open space lot*. As noted in the CCC files, there has not been any ESL on this property since at least 1978 and perhaps even before that. By definition, the legal premise for purposes of applying ESL definitions is Lot 5 of the approved subdivision map. Therefore and by definition, one cannot include the adjacent open space lot or canyon area in the determination of the ESL. Continuing with the SDMC definitions:

Environmentally Sensitive Lands means land containing steep hillsides, sensitive biological resources, costal beaches, sensitive costal bluffs, or Special Flood Hazard Areas.

The SDMC defines *Steep hillsides* as:

"... all lands that have a slope with <u>a natural</u> gradient of 25 percent (4 feet of horizontal distance for every 1 foot of vertical distance) or greater and a minimum elevation differential of 50 feet, or a natural gradient of 200 percent (1 foot of horizontal distance for every 2 feet of vertical distance) or greater and a minimum elevation differential of 10 feet. (Emphasis Added)

A certified survey reveals that there is less than 30-feet of elevation differential across the *premises*. As noted above, the critical minimum elevation differential of 50 feet is <u>not</u> satisfied nor does the property have a <u>natural</u> gradient. The site was previously graded

90762

Matthew A. Peterson, Esq.

and disturbed and it was subsequently covered with asphalt, construction debris and nonnative weeds, ice plant, and Eucalyptus trees. By definition, the land does not contain, nor does it qualify as ESL. The Land Development Code also defines Sensitive Biological Resources as:

Sensitive biological resources means upland and/or wetland areas that meet any one of the following criteria:

(a) Lands that have been included in the City of San Diego Multiple Species Conservation Program Preserve;

(b) Wetlands;

(c) Lands outside the *MHPA* that contain Tier I Habitats, Tier II Habitats, Tier IIIA Habitats, or Tier IIIB Habitats;

(d) Lands supporting species or subspecies listed as rare, endangered, or threatened under Section 670.2 or 670.5. Title 14, California Code of Regulations, or the Federal Endangered Species Act, Title 50, Code of Federal Regulations, Section 17.11 or 17.12, or candidate species under the California Code of Regulations; or

(e) Lands containing habitats with Narrow Endemic Species as listed in the Biology Guidelines in the Land Development manual.

(f) Lands containing habitats of covered species as listed in the Biology Guidelines in the Land Development Manual

As noted in the report prepared by Mooney and Associates last year, none of these resources exists within the subject property. As noted in the existing CCC files, such resources have not existed for many, many years.

#### THE SITE IS GEOLOGICALLY STABLE

The appellants have also made reference to the Potiker property as the basis for their concerns regarding geological stability. I can assure you that this site bears no relationship to that property whatsoever as I worked on the Potiker property before, during, and after the documented landslide. This subject is covered in my previous report.

In connection with that discourse, I reviewed a report prepared on behalf of The Scripps Estates Associates by Douglas Inman and bearing a date of April 7, 1999. As Dr. Inman so eloquently states, the 2610 Inyaha Lane property is a very safe and stable piece of land. He notes the property is located at the 350-400 foot elevation, which means it is

12.0562

File No. 04-1014

11 4 62

Matthew A. Peterson, Esq.

"capped ... by the resistant Lindavista Formation. a sandstone and conglomeritic material lithified with ferruginous cement." He also states that "The Lindavista terrace acts as a caprock platform that protects the underlying material from erosion." Thanks to his corroborating report, the long term stability of this site has been reaffirmed as his opinion is consistent with the opinion of the owner's geologist and City's Geologist, Rob Hawk.

As can be seen in the Christian Wheeler Study, with the exception of the existing cut slopes (for the pool construction) and the loose fill soils, both of which can be stabilized with the completion of a portion of the pool walls, the site is stable and will support the construction of a pool and spa.

In close, I trust that this report addresses your inquiries. If there is any consolation to my labored efforts, all one has to do is to read the project files to avail themselves of the facts. I am confident that if that had happened, this extensive exercise could have been avoided.

Sincerely,

PALLAMARY & ASSOCIATES

Michael J. Pallamary, PLS

Encl:

CC: Victor Fargo, Client

Matthew A. Peterson, Attorney at Law, Peterson & Price, APC Christopher J. Connolly, Attorney at Law, Peterson & Price, APC Lisa Haage, California Coastal Commission Sandy Goldberg, Esquire, California Coastal California Lee McEachern, California Coastal Commission Pat Veesart, California Coastal Commission Marsha Venegas, California Coastal Commission Jamee Jordan Patterson, Supervising Deputy Attorney General, Land Law Section

41014/ettertumatt091975\_feu



Pallattrary & Associates 7755 Fay Avenue, Suite J La Jolla, CA 92037 Attention: Michael J. Pallamary, PLS

CONSTRUCTION, FARGO RESIDENCE, 2610 INVAHA LANE, LA JOLLA, LIMITED SLOPE STABILITY ANALYSIS, SWIMMING POOL CALIFORNIA subject:

Observation of Swimming Pool Construction, Farge Residence, 2610 Inyaha Lane, La Jolla, Caŭfornia by Christian Witeeler Engineering, Report No. 2050785.1, dated August 11, 2005 REFERENCE

Ladies and Gendement

In accordance with your request, we have conducted a limited slope stability analysis of the subject site. As performed some preliminary slope subility analyses of the existing cut slopes and the fill slopes associated loose, uncompacted Ell solls at the project site. In order to more fully evaluate these conditions, we have noted in the referenced report, there are steep (nearly vertical), unsupported cut slopes and stockplies of with the pool construction.

distance approximately equal to the height of the near-vertical cut. Nearly vertical cut slopes in the Lindavism unprotected and allowed to be saturated. This condition can be midgated by the completion of the proposed conditions (a few days or a few weeks) but are subject to sloughing and other slope instability hazards, if left Formation to the height of those at the subject site are usually considered sufficiently stable for temporary Where the nearly vertical cut slopes exist, it appears that the 1.5-factor of safety line falls at a horizontal retaining walls.

Wittere the slope angle is steeper than about 1.54 (norizontal to vertical), and The stockplies of loose, uncompacted fill soils also appear to have a factor of safety of less than 1.5 when andured for surficial stability.

いいかい

14 •~ 0110 707

020 020

A 210.2014.444

ţ

11100 10

Diren

د د د

A nectory concerns

CWE 2050785.2

## CWE 2050785.2

the depth of saturation is about two feet or more, the stockpiled fill soils have a calculated factor of safety of less than 1.5. Where the slope angle is steeper than about 2:1 (homzontal to vertical), and the depth of saturation about 21/2 feet or more, the stockpiled fill soils have a calculated factor of safety of less than 1.5. If the loose, uncompacted fill soils are allowed to be saturated, it is likely that significant movement will occur. This condition can be mitigated by removing the loose, uncompacted fill soils or by properly compacting the stockpiled soils in approved locations and revegetating the slope.

If you have any questions after reviewing this letter, please do not hesitate to contact our office. This opportunity to be of professional service is sincerely appreciated.

Respectfully submitted, CHRISTIAN WHEELER ENGINEERING

tis R. Burdett, C.E.G. #10905

Chiero Submitted (4) **:**:::



13 462

# 2610 INVAHA LANE LA JOLLA, CA

REPORT ON INITIAL SITE ASSESSEMENT MADE BY THE DESIST ORDER ISSUED ON AUGUST 12, 2005 CALIFORNIA COASTAL COMMISSION IN CONNECTION WITH A CEASE AND

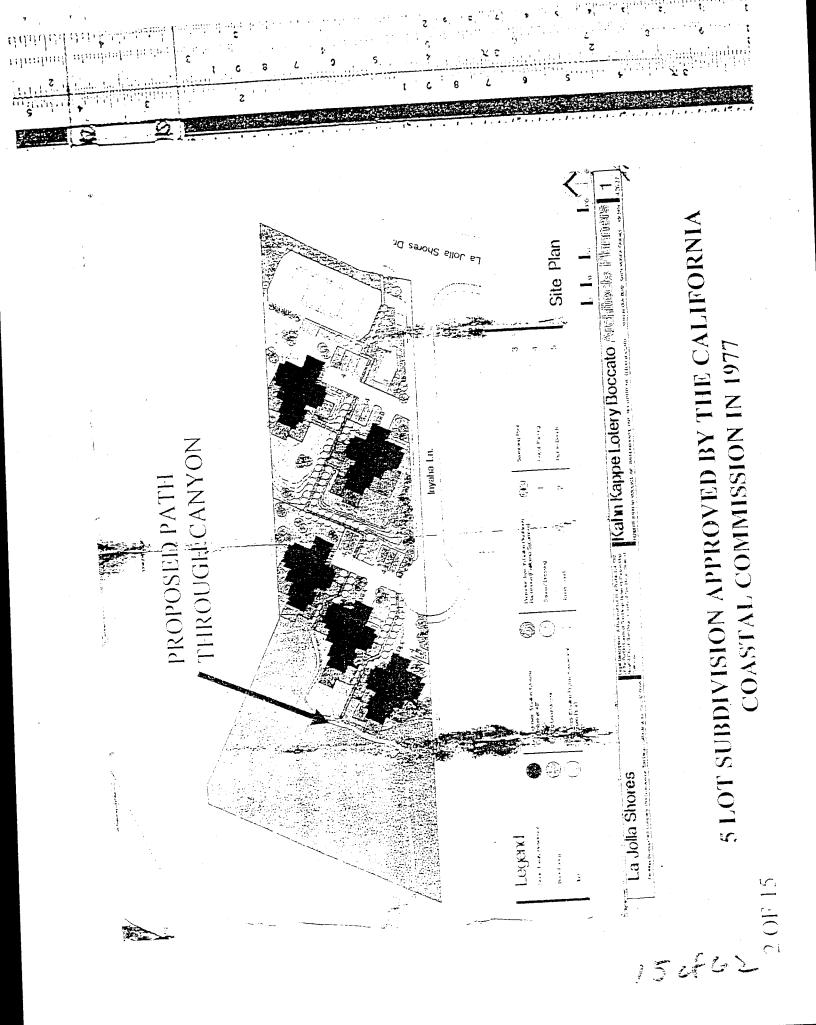
PREPARED BY PALLAMARY & ASSOCIATES 7755 FAY AVENUE, SUITE J 1.A JOLLA, CA 92037

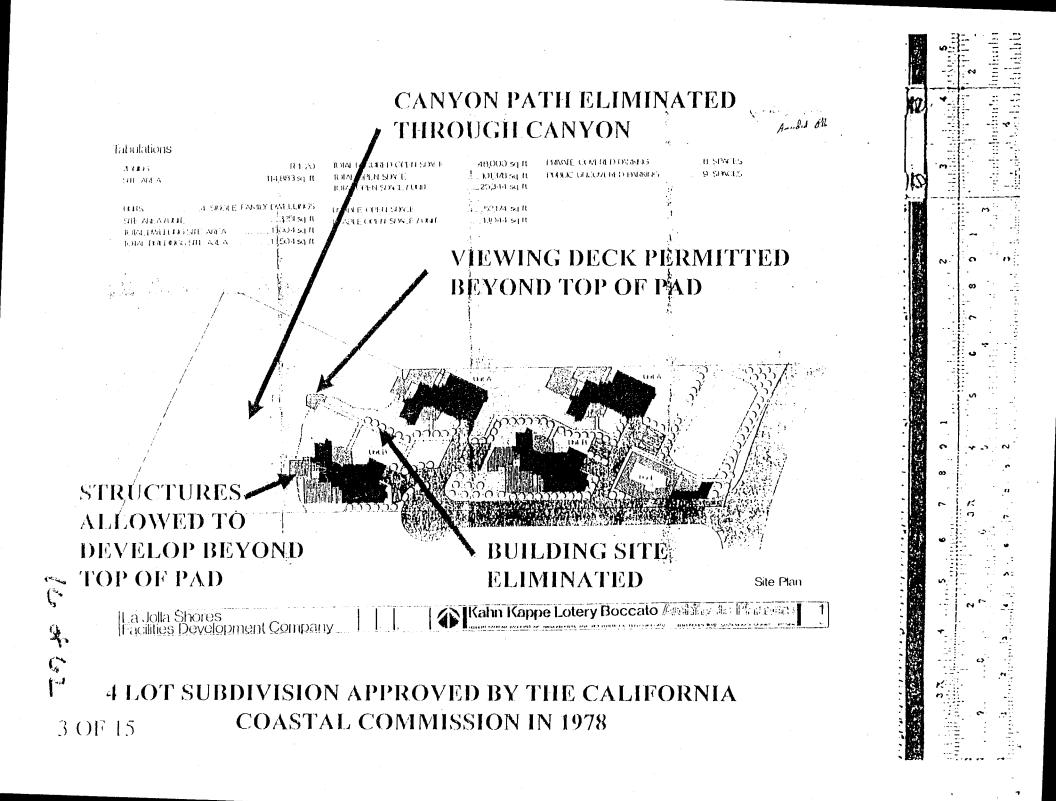
MICHAEL PALLAMARY, PLS 4830

SEPTEMBER 19, 2005

1 013 15

PAA 04-1014






4 OF 15

\$ C.

17

્રે





5

 SPA US 0.53862-0

We Harrison

્યાન દ્વારા વાજ્ય થયે છે. આ સંસ્થાય છે LEARNE A CALLARY HARANERY

> D VALUATION SALES II IN BALICE H he rus

house to cargo erected to the set of

Parts - COURSENSES INTO A

JUNEAR AND MUN

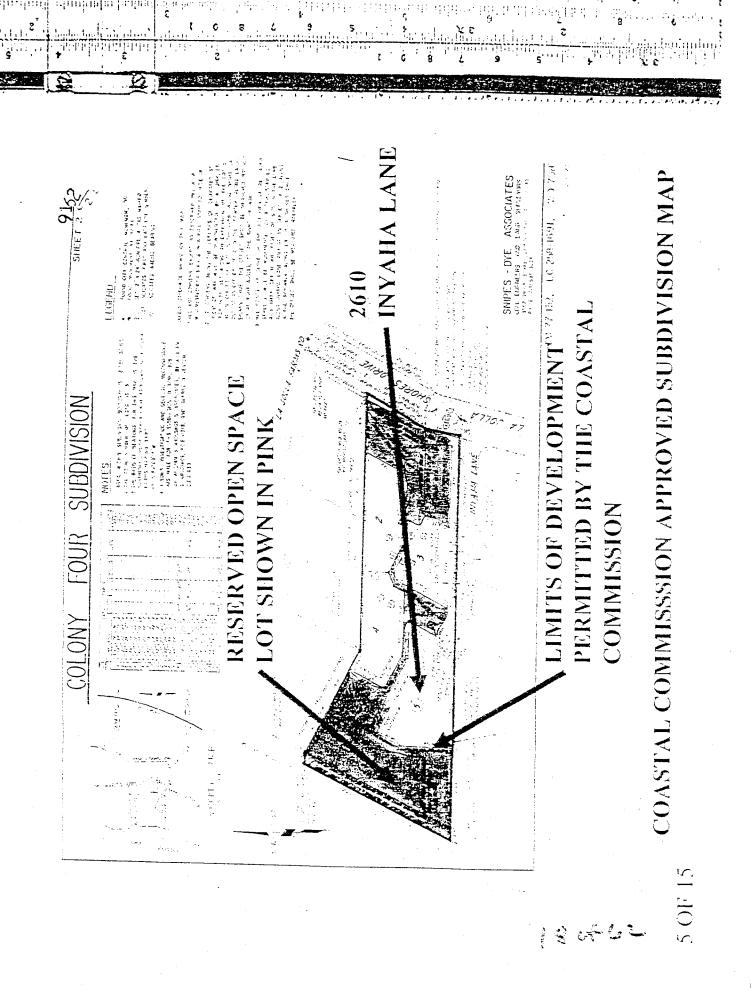
II (SUBSEL

48-1-24

A NA HI  $A \in B > A$ 

2

Ύε



2 ' 5

R. 12

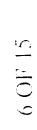
É

٢,

ľ

\$

ធុរាទ



みるし

19

VIEWING DECK CONSTRUCTED INTO CANYON PER COASTAL **COMMISSION APPROVAL** 

1

z

C

۰. ال

G



an suite

٤

; <sup>14</sup>

L

-indered

년(1년 11년

時代時代的

 $\mathbf{f}_{\mathbf{f}}$ 


afambar ha ha sina

o para la la

s din S din S

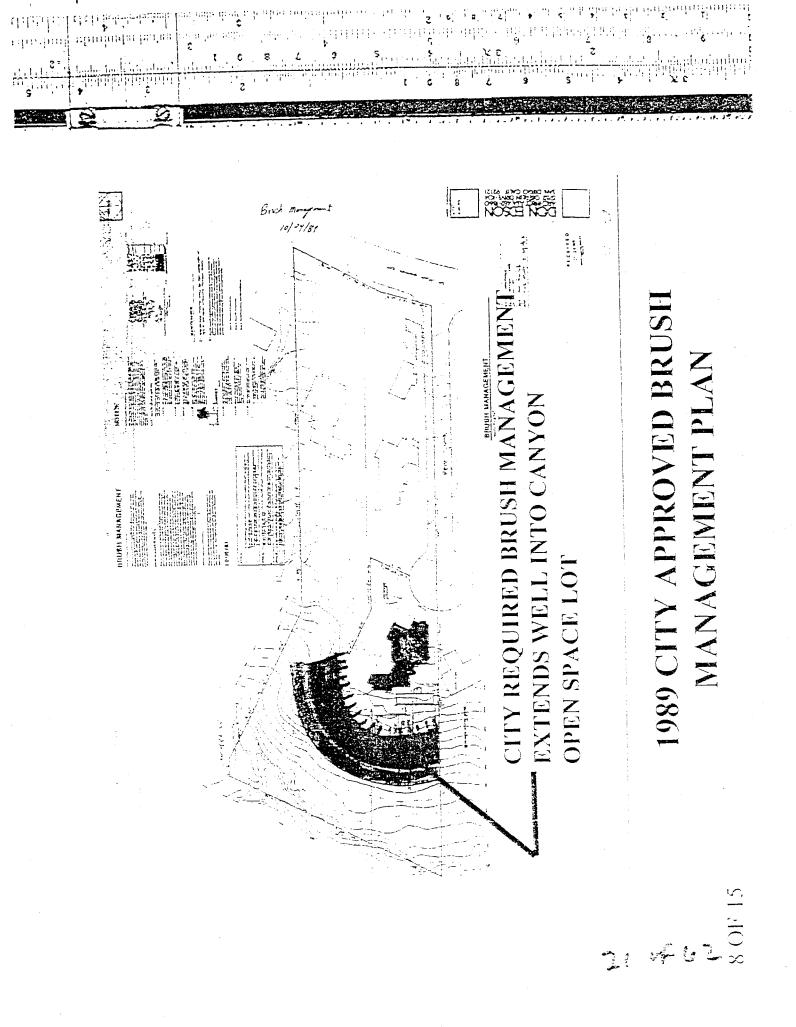
: 411

-nau



г

يد. معني م جوني 62 28



WETT 1147816 YOILD PARTORNUS ト 1241 - 2171 August, 192 444 - 787 August, 193 - 193 - 19 444 - 787 August, 193 - 193 - 19 A TE I BALISA AND AND A TE I BALISA AND A TE I B 1.71 ما و رو ها به -----Onein mar 1971 828 Land Contract Contract NO Contract Contract Contractor Contractor Regist Get Martin Li 120 1:5 11 W. 1011 · · · · · · · · · · · · · WARDERS OF BUILDING 11 CITY REQUIRED BRUSH Early Roy Ealo Early MANAGEMENT EXTENDS WELL INTO CANKON And the sector is the sector of the sector in the OPEN SPACE LOI P111 PM 89078 HATTLE PERF. ID FAT. VALL tig o SCR Kove (Story) 9.5 0:10  $\{i,i\}$ اعدد أ 2.10 2023.21076-05-22 A-1 1.1 **1993 CITY APPROVED (SCR) BRUSH MANAGEMENT PLAN** 

~ Ξ 7 12 ĊJ ÷÷ and the second -

9 OF 15

гð

€."

e.

#### THE CITY OF SAN DIEGO FIRE SAFETY & BRUSH MANAGEMENT GUIDE For Private Property

(Revised 12/5/07)

сu

#### Introduction

Proper maintenance of plants and other flammable materials around your home and business can reduce future wildfire impacts on your projectly. Deans it properly can also avoid creating other hazards such as soil croation and potential slope failures. This bulletin provider mujtified information for you to protect your property and do brush management consistent with the City of San Diego's California Fire Code and other important regulations. In addition, no permits from the City are required if you perform broad management on your property consistent with these guidelines.

#### Structure Features and Plant Maintenance

Two key waya to create a fire resistant property are to make your atorcture more fire resistant and to reduce the connection of Annumble plant material to evising shocture. Before you begin, you should verify where your property boundaries are to insure that the improvements you make are in your property. If you cannot accomplish the broad management recommendations below completely on your property and the adjacent property in City-owned open space or park land, please contact the Park and Recreation Department Hiush Hanagement Section at (619) 525-8607.

Structure Fratures -Many changes can be made to the buildings, fences, and other structures around your home or business to reduce impacts from wildfires. Recommendations include installing fire retardant soofing; making walls, roof caves and other overhaugs one-boar fire resistive, covering tool cave vents with 1/4 toch use combartible wire mesh screen; and by eliminating wood ferces, a old decks, and other flammable structures that are connected to or in close proximity to your home or business. Please certacle with a qualified architect or contractor for specific recommendations that would benefit your property. In addition, proper site maintenace including cleaning roofs and gutters, covering chiluncy cutters with nonflammable 1/2 inch wite screen, and making sure storage of flammable items to at least 30 feet from structures and other flammable stems will add to a safe property.

Plant Maintenance - Reducing the volume of plant material on your property can further reduce the risks from wildfire. To do it preperty. you need to follow some bank concepts and rules. As illustrated in Figure 1 below, a property that is not maintained provider a quick path for fire to follow to reach a structure. I igure 2 below ithustrates the same property after proper brush management It illustrates two important areas (Zone 1 and Zone 2) that need to be maintained differently. The Fire Department recommends a combined Zone 1 and Zone 2 dimension of 100 feet, measured from your home or business to the edge of undisturbed segution



Figure 1: After Proving and Thinging

#### Figure 1: Before Brurb Sinongement

1.3

181

10 OF 15

Zone 1 - This area in the level area (no steeper than 1 foot of elevation change for each 4 feet of horizontal distance) around your home or business. Plants in this zone should consist of intgated, consumental species. This vegetation should be kept in a well-watered condition and cleared of dead material. In this zone, no more than 10 percent of the native, non intigated vegetation should be retained Trees should be pruned away from structures and chunneys in this zone. Wood decks, feuces, and other flammable interfores and materials should be removed. No interstore from this area should flow into Zone 2 to avoid encouraging plant growth

in Zone 2. Year-round maintenance abouid be done in this area

Zone 1 - This area is the first defense for fire arfety. In this zone, you should relevincly this and prime native or nativelized segeration to preverse the natural appearance of the area while reducing the amount of burnable segeration. In this zone, 50 percent

# CURRENT CITY BRUSH MANAGEMENT REQUIREMENTS

#### PR-02-2004 E2:27pm From MOONEY ASSOCIATES

T-653 # 801/003 #-033



18585780238

September 2, 2004

Mr. Mike Pallamaty Pallatnary Associates 7755 Fay Avenue, Suito J La Jolla, CA 92037

sent via fax (\$\$\$) 454-4667

60

Subject: Biological Review of Fargo Residence in La Jolla

Dear Mr. Pallamary:

The purpose of this letter is to provide you with a brief analysis of the biological issues associated with current construction at the Fargo residence in La Jolla. It is my undestanding that concern has been raised regarding the ongoing construction of a new pool behind the Fargo residence, with particular concern about potential impacts to adjacent sensitive biological resources.

I performed a site visit on August 13, 2004 to review the condition of the site with respect to biological resources. Preliminary earthwork had been completed and portions of the existing force along the back of the lot had been removed. It is ny understanding that this force delineated the edge of the lot had been removed. It is ny understanding that this force delineated the edge of the biological open space on the Fargo's property. Beyond this force delineated the edge of the biological open space on the Fargo's property. Beyond this force there is coastal sage rerub habitat dominated by lemonade berry (*Rhan integrifolia*), buckwheat (*Ertogonum farsteulnumm*) and California sagebruch (*Artemitia californica*). These are talso large patches of hottentot fig (*Carpobrans edulis*) along the upper portion of the canyon beyond the fonce line. Sill fencing had been installed along the previous fance line, however, a small amount of spoil was observed beyond the sill fence. I recommended that the spoils be removed from this area using hand tools and that the silt fence is repaired to prevent tansport of aediments and apoils into the canyon. It appeared that impacts to native vegetation beyond the fance line was negligible and that native shubus that were crushed by spoils should become reestablished as the roots systems were not removed.

Please call mo at (858) 578 8964 if you have any questions regarding this letter.

**Principal Biologist** 

9903 Businesspark Avenue Sau Diego, Celifornie 92333-3320 www.bfaa.com (858) 578-8844 FAX (858) 578-0573

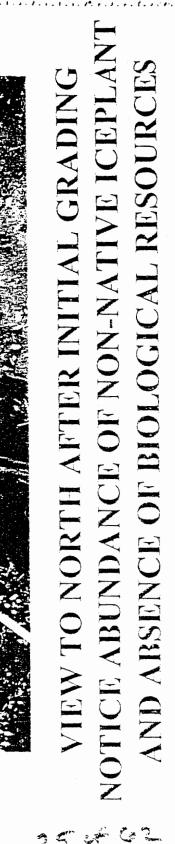
64 1,14


BIOLOGY CONSULTANT LETTER CONFIRMING NON IMPACT OF POOL CONSTRUCTION ON CANYON


14 12


OF 15

12 OF 15









/IEW TO SOUTH - NOTICE REMOVAL OF NON-NATIVE PLANTINGS AND CANYON ENCROACHMENT 5 OF

 $\geq c$ 

t) Inderstein versienen h etemberdur burtes  $\cdot \cdot \cdot$ գուղ

2

ح ی کچن

## Pallamary & Associates Land Use Consultants

August 10, 2005

(0) 858-454-4094

(F) 858-454-4667

File No. 04-1014

Peter Douglas, Executive Director California Coastal Commission South Central Coast 89 South California Street Suite 200 Ventura, CA 93001

Re: Fargo Pool Construction 2610 Inyaha Lane, La Jolla Stop Work Request

Dear Mr. Douglas,

As you are aware, I have been retained by Mr. Fargo as his land use consultant, in order to assist him in reviewing and processing the various permits associated with construction of the swimming pool in his back yard. The original issuance of the permit from the City of San Diego (29136) occurred in April of 2004.

My involvement arose following a series of questions initiated by the City of San Diego after several of Mr. Fargo's neighbors expressed concerns with the construction of the pool. Upon assuming my role in this matter, I began communicating with the City and I subsequently retained and reviewed all of the work prepared by the various consultants we retained in order to address the City's and the neighbor's concerns. In essence, I am the project quarterback.

I am in receipt of the recent communications from the California Coastal Commission in . connection with their delivery of a Notice of Intent ("NOI") to Issue an Executive Director Cease and Desist order for the construction of the City permitted swimming pool located in Mr. Fargo's back yard.

This request is it ill-advised and, if Mr. Fargo were to stop work at this stage of construction, he would place his family and his nome in jeopardy. A stoppage at this critical juncture would constitute a serious threat to the health, safety and welfare of his family, his property, and his home.

Before I provide you with my reasoning for this position. I must tell you I am very concerned with the Commission's actions. When I met on site with coastal staff, they were aware of the construction activities and we made it very clear that given the nature and state of construction, the site was in a very vulnerable condition. As there were no objections from coastal staff, we all agreed my client would continue his construction in accordance with the approved plans. During the various meetings associated with this matter. City staff informed me that they had extensive communications with coastal staff, that coastal staff was aware of this proposed construction activity for guite some time and that they had no objections, nor did they attempt to stop this work.

In the way of a brief background, on April 5, 2204, sixteen months ago, the City of San Diego Issued a ministerial permit. No. 75334, PTS 29138, to construct his pool. In accordance with the approved plans, all the necessary permits were issued. After construction started, in July of last year, some 13 months ago, several neighbors began filling complaints with the City over the work that had commenced. On July 23, 2004, Duke Fernandez from Neighborhood Code Compliance and Epith Gutlerrez, a City coastal planner conducted a site inspection and determined that the

#### August 10, 2005

#### Peter Douglas, Executive Director

grading appeared to be too close to the property line and appeared to exceed the permitted scope of work. My client was asked to stop work so that issue could be looked into. 13 months ago, on Tuesday, July 27, 2004. City staff and I met with my client to discuss the extent of work that was occurring.

An inspection revealed that a small amount of dirt had sloughed into the adjacent canyon. As the records will disclose, this area was not graded, it had merely been covered with loose slough material. At the request of City staff, Mr. Fargo retained the services of a biologist to evaluate the impacts of this material. He determined that it was of no significance whatsoever and that all that had to be done was for the dirt to be raked up and redeposited back onto the site. All of the consultants agreed as to this simple solution. Our biologist noted that the area where the dirt had rolled onto was already disturbed and it was covered with non-native ice plant and as such, did not impact anything in the canyon. It is worth noting that City staff informed us that in their opinion, under the terms of the existing permit issued in 1989, this area was supposed to be denuded of plants as it was in an approved brush management zone. It was thus neither environmentally sensitive and, by definition and pursuant to the terms of the existing approved permits, disturbed. All of this, of course, is thoroughly documented in all the City's records (which we will make available to you at any time).

When Mr. Fargo's contractor recommenced construction, problems arose when the grader accidentally slipped on the hillside. In doing so, a small amount of dirt rolled down the hillside to the other side of the fence. As noted and in accordance with our discussions with city staff, their geologist, our biologist, their biologist, our engineer, the City's coastal staff, their code compliance people, all agreed we would sweep up the dirt and install a silt fence to prevent any further spills. The point is, Mr. Fargo has met all City and coastal staff requirements.

Throughout these events, some 14 months ago, the state coastal staff was involved as were the neighbors and their attorney. In addition to these concerns, what is even more troubling is the conversation I had with coastal staff regarding any actions they might be considering. I explained that in my personal and expert opinion, it would be premature for them to do anything until they reviewed the existing files and studies. Instead, and to quote the staff report:

"At the time of this report. Commission Staff has asked for, but not received the City file and thus, has very little information with regard to the City's action."

This statement is a gross misrepresentation of the facts and the truth. When I met with coastal staff, I informed them that my office was five minutes away and that I had complete and detailed copies of all City records and plans and that I would gladly share them with them. My offer was witnessed by City staff and my client and it was made several times to Coastal Commission staff. As is evident, staff has instead elected to adopt this course of action without having reviewed the files which are available to them, have been available to them, and remain available to them to date and are still available. They have thus accepted this appeal before availing themselves of the facts.

As can be seen by the enclosed photos. Mr. Fargo's home and the adjacent canyon system are now in a very vulnerable and fragile condition. There are considerable volumes of uncompacted dirt that could be washed down into the canyon and there are significant hazards that could result in the loss of life, limb and property. My concerns are analogous to stopping a surgeon in the middle of open heart surgery. The time to cease construction has long since passed. The only safe and sound thing is for Mr. Fargo to proceed with his permitted work. Otherwise, there could be grave consequences. If there are, who will be responsible for them? As coastal staff was aware of this construction activity some time ago, why are they now telling Mr. Fargo to stopwhen they allowed him to proceed to this stage of construction after he has vested his rights? To date. Mr. Fargo has spent in excess of \$100,000. He proceeded in good faith based upon validly

20862

. , '

#### Peter Douglas, Executive Director

issued permits. All approved setbacks and erosion control measures (BMP's) have been implemented.

In the event the Coastal Commission insists that their directive must be followed, the California Coastal Commission must assume and accept complete and absolute responsibility for any problems that may arise in connection with this stoppage. I would also insist that they provide Mr. Fargo with a 5-million dollar liability policy as it is necessary to cover the extraordinary cost and inevitable damages that will arise as a result of this proposed delay. My reasoning and evidence are as follows.

This week, the National Weather Services issued a series of flash flood warnings for San Diego County. Late last month, the San Diego Union reported "A summer thunderstorm unleashed over the mountains and deserts last night, dropping record rainfall on the area before retreating. The storm dumped 2.3 inches of rain on Mount Laguna in just under 40 minutes, according to the National Weather Service." As we all know, last year was one of the worst years on record in terms of rainfall and inclement weather. There were a great many mudslides throughout Southern California, several of which resulted in loss of life and property. Consequently, and so the record is clear; if the Coastal Commission stops this project, they will be solely responsible for the consequences of their actions.

In support of my observations, as can be seen on the enclosed photographs, a series of uncompacted staging areas are situated around the base of the pool. Once construction is completed, this material will be compacted and replaced in and around the pool and the resultant slopes will be planted. This will serve to stabilize the slope and protect it from erosion. Until this material can be relocated and the slope stabilized, the home and canyon are at risk. And until the pool is constructed to a point of stability, the dirt cannot be moved.

The foundation has already been poured and there are large sections of rebar exposed and scattered throughout the project. These constitute a health and safety hazard for everyone. Mr. Fargo has a large family and he has been blessed with many grandchildren who will be unnecessarily exposed to physical harm.

I would note that while construction is occurring, the workers keep the area stabilized as this is an ongoing project. On a day by day basis, they keep the area secured and they continue to stabilize the forms while advancing to the next stage of construction. Now, because the Coastal Commission did not protest this work earlier and because the project has advanced to this stage of construction, the forms and rebar are precariously percend. As is abundantly evident, any slope failure or excessive rains will undermine and disrupt this system. Therefore, if this project is stopped, the uncompacted sloces will wash into the sensitive canyon, the forms will collapse and the rebar will become dislodged. The dirt will be undermined and the house will be placed in jeopardy. This will create a very hazardous condition. If this happens, will the Coastal Commission clean the canyon, rebuild the house and hillside? Once the mud and silt destroy the formwork, the rebar will become inundated and once the water and rust set in, the rebar may have to be removed if there is too much water intrusion. The costs could become significant.

Any suggestion to stop construction in light of this potentiality as well as the onslaught of the pending rainy season is irresponsible and reckless and without precedence. It is conceivable that any delay would be extended through bureaucratic manipulation only worsening conditions.

As this action will be contrary to Mr. Fargo's wishes and the advice of his consultants, will the State Geologist be assuming responsible charge of this site and conditions in accordance with his legal duties under the Business and Professions Code? Mr. Fargo's consultants cannot and will not be responsible for the consequences of this ill-conceived action.

31.462

#### August 10, 2005

#### Peter Douglas, Executive Director

I also trust that the commission has engaged the services of qualified individuals in accordance with their duties under state law as well as the California Code of Regulations (CCR). The CCR are a series of regulations that have been formally adopted by state agencies, reviewed and approved by the Office of Administrative Law, and filed with the Secretary of State. These regulations are intended to govern the activities regulated by the state to assure uniformity and consistency between the various disciplines. The California Coastal Commission is bound by the CCR to assure that all safety measures, engineering practices and construction procedures are followed as they will be assuming complete and absolute responsible charge for this project. Assuming they intend to abide by their obligations under law, it would be appropriate for them to submit their plans to Mr. Fargo and his insurance company to assure that these plans are acceptable. Otherwise, he may not have adequate coverage for any disasters that may occur. I would thus assume the Coastal Commission's proposed bond will be nominally adequate for this purpose.

Please note I will continue to document this matter as we are also compiling a response to the staff report which has taken extraordinary liberty in misrepresenting the facts in this case.

.1

#### Sincerely,

PALLAMARY & ASSOCIATES

Michael J. Pallamary, PLS

Encl:

CC: Victor Fargo, Client

Matthew Peterson, Attorney at Law Christopher Connolly, Attorney at Law Lisa Haage, California Coastal Commission Sandy Goldberg, Esquire, California Coastal California Lee McEachern, California Coastal Commission Pat Veesert, California Coastal Commission Marsha Venegas, California Coastal Commission Jaime Patterson, State Attorney General Scott Peters, Council Member City of San Diego Gary Halbert, City of San Diedo Kelly Broughton, City of San Diego, Edith Gutierrez. City of San Diego Tracy Elliot Yawn, City of San Diego Rob Hawk, City of San Diego Werner Landry, City of San Diego Sheri Carr, City of San Diego Ted Lee, Mooney & Associates Mark Farrington, PE Dave Russell, Christian Wheeler & Associates Chip Wilson, Landscape Architect

041014lettercopyblas081005 dog

3 = 4 C

CHRISTIAN WILEELER

August 11, 2005

CWE 2050785.01

Attention: Michael J. Pallamary, PLS

7755 Fay Avenue, Suite J

La Jolla, CA 92037

Pallamary & Associates

# OBSERVATION OF SWIMMING POOL CONSTRUCTION, FARGO RESIDENCE, 2610 INVAHA LANE, LA JOLLA, CALIFORNIA SUBJECT:

Ladies and Gendemen:

ч. О understand that, per the directive of the California Coastal Commission, the construction of the swimming the residential lot located at 2610 Inyaha Lane in the La Jolla area of the city of San Diego. California. We exposed in the area of the proposed swimming pool that is under construction within the western portion In accordance with your request, we have conducted a site visit to observe the geotechnical conditions pool has been halted

approximately 18-inch-thick surficial veneer of native subsoil, consisting of moist, stiff to very stiff, sandy clay granular solis, which we anticipate have not been removed from the sublect site because they are to be placed that the area of the swimming pool is underlain by Quaternary-age terrace deposits that are locally referred to excavations were noted to consist of Ught Fellowish-brown to reddish-brown, slity sandstone (SNf), which is (CL), was noted to cap the native terrace deposits. Additionally, stockpiles of the solls excavated from the stockpiles were noted to be up to approximately four feet in height and consist of loose and uncompactd. As noted during our surface reconnaissance of the site, the suisting excavations for the pool bowl indicate as the Lindavista Formation. The matchals of the Lindavista Formation exposed within the existing proposed pool bowl exist adjacent to the northern, southern, and western sides of the encaration. generally moist and dense to very dense in consistency. Adjacent to the existing excavadons, an as senseural backill around the upbil pordens of the pool bowl

く さんざいがせん

... ... ...

- こうかいく いっかりかい たい

イ イ マ イ

56° 54°

#### August 11, 2005.

Although the performance of quantitative slope stability analyses was not within our authorized scope of services for this project, it is our professional opinion and judgment that appreciable geologic and geotechnical risks to the subject site and adjacent, downhill areas could arise should the existing pool excavation and stockpiles of loose, granular soils remain exposed in their current conditions for an extended period of time. Specifically, should a rainfall event cause a collection of surface waters within the base of the existing pool excavation, saturation of the near surface soils beneath the pool would serve to decrease the overall stability of the subject site and adjacent, sloping areas. Furthermore, the existing stockpiles of granular soils on-site should be considered susceptible to erosion and surficial slumping in the event of a significant rainfall event. As such, from a geologic and geotechnical perspective, it is our professional opinion that to the greatest degree possible, the exposure time associated with the existing pool excavation and soil stockpiles be minimized so as to not unduly increase the potential for geologic and geotechnical hazards on or adjacent to the subject site.

If you have any questions after reviewing this report, please do not hesitate to contact our office. This opportunity to be of professional service is sincerely appreciated.

Respectfully submitted, CHRISTIAN WHEELER ENGINEERING

Charles H. Christian, R.G.E. #00215

CHC:DRR cc: (5) Submitted

via faz: 858-454-4667





David R. Russell, C.E.G. #2215



4 0462

PETERSON & PRICE

A PROFESSIONAL CORPORATION

LAWYERS Union Bank of California Building 530 "B" Street, Suite 1700 San Diego, California 92101-4454 Telephone (619) 234-0361 Fax (619) 234-4786

www.petersonprice.com

File No. 6947.002 VIA FACSIMILE & CERTIFIED MAIL

August 25, 2005

Mr. Peter M. Douglas Executive Director California Coastal Commission South Central Coast 89 South California St., Ste. 200 Ventura, CA 93001

> Re: Fargo Pool, 2610 Inyaha Lane, La Jolla, CA Executive Director Issued Cease & Desist Order. No. ED-05-CD-06 Dated August 11, 2005 ("EDCDO")

Dear Mr. Douglas:

We represent Inyaha, LLC, the owner and its Manager, Mr. Victor Fargo with regard to the above referenced matter.

As you know in response to the Notice of Intent to Issue the Cease and Desist Order, Mr. Michael Pallamary sent you a letter dated August 10, 2005 spelling out in detail the history of the matter and indicating that if you were to stop the project at this critical stage of construction, it would place our client's family and his home in jeopardy (see attached copy). He further pointed out to you that such a Stop Work Order would create a serious threat to the health, safety and welfare of our client's family, the property and his home. Evidence of this threat was presented to you in the form of attachments including a letter from a Geotechnical Engineer, a Civil Engineer and cetailed photographs and exhibits of the construction of the project.

35 262

MARSHAL A. SCARR MATTHEW A. PETERSON LARRY N. MURNANE CHRISTOPHER J. CONNOLLY VICTORIA E. ADAMS ERIC J. PROSSER ELOISE H. FEINSTEIN

EDWARD F WHITTLER

OF COUNSEL PAUL A. PETERSON Mr. Peter M. Douglas Executive Director California Coastal Commission August 25, 2005 Page 2

As you may or may not know, your Staff had been involved in this case for over a year. Most recently prior to your issuance of the August 11, 2005 EDCDO, your Staff had informed our client to proceed with the construction. On Tuesday, August 23, 2005, we had a meeting with Mr. Lee McEachern and Ms. Marsha Venegas at the site which was in response to our request that the project be allowed to proceed to mitigate the serious threat to the health, safety and welfare of our client, his property and his home created by your issuance of the EDCDO.

We submitted a letter by fax from Mr. Farrington, a registered civil engineer, to Mr. McEachern and Ms. Leslie Ewing on Monday, August 22, 2005 (see attached copy). This letter indicated the best method to stabilize and secure the site. On Wednesday, August 24, 2005, we heard back from Mr. McEachern that Ms. Ewing had determined that she does not concur with Mr. Farrington's recommendations. She apparently concludes, without even the benefit of a site visit that finishing the pool walls, recompacting the site and immediately installing landscaping would not be appropriate in light of the upcoming Coastal Commission hearing concerning the neighbors' appeal.

The Coastal Commission will be served very shortly with a Verified Complaint for Declaratory and Injunctive Relief which challenges the invalid and untimely appeal as well as your issuance of the Cease and Desist Order.

In order for our client's Engineers and Consultants to evaluate Ms. Ewing's conclusions and her decision not to allow appropriate stabilization and securing of the site consistent with

30 462

Mr. Peter M. Douglas Executive Director California Coastal Commission August 25, 2005 Page 3

Business and Professions Code we must insist Ŋ the formal written opinion as to what measures she as a licensed Civil Engineer believes would be Cease and Desist Order to be modified to stabilize the site, we must also insist that she issue and safe in light of the protruding rebar and other structural elements already in in light of the fact that she will not allow Mr. Farrington's recommendation, we must insist that her denial of that request be put in 2) protect the site from erosion and/or slope failure, Further, accordance with her duties under the seal her letter. 1) stabilize the site, stamp and the site that she sign, <u>0</u> Ę necessary writing. render piace.

Ъ, Ewing wherein <u>n</u> も用い she and. 5 sarety California 0 0 N, choice Ś บิ เม result Commission' such, Desist Order fully responsible engineering relationship with the Attorney General's Coastal Commission nave 9 as California Coastal Commission are now legally responsible for the engineering, at this point since the Coastal Commission has stopped construction 0 Regulations, persons which may occur as a Ewing and the and as of course will safe, we have because of the actions taken by Ms. concerned with the Coastal the safety and record" ; ΰ Signal -California Code "engineer of means is Ms. she and the the site Commission. direct conflict with Cease and otherwise make has supplanted Mr. Farrington's recommendations, the role of the What this all property damage, injury and/or death to its duties under the extremely Coastal Commission's those involved in the issuance of the project. Furthermore, <u>C</u>. 9 5 stabilize or decision is now assumed We are also ΰ of this that regulate the actions Coasta: of compliance with allowed to 0. 10 01 Desist Order. now in "responsible charge" 9 15 15 project. Coastal Commission have conclusion plications relative client has not been design of this Obviously 0 11 10 Ewing's initial apparent lack Cease īŪ standards liable for 9 to hold Snd Snd 800 000 0 1.0 0 0 5 1:

17 2

5

6.

:0

Mr. Peter M. Douglas Executive Director California Coastal Commission August 25, 2005 Page 4

In summary, your issuance of the Cease and Desist Order has created a dangerous condition and has, as a result of that Order, significantly exposed the Coastal Commission, you and your Staff to liability concerning this matter and the subject property.

We are hopeful that you and your Staff will immediately reconsider your position and allow our client to proceed with the measures outlined in the attached letter. We would respectfully request a response to this letter by no later than Friday, August 26, 2005 at 5:00 p.m.

Thank you for your courtesy.

Sincerely,

PETERSON & PRICE A Professional Corporation With ACTUS Matthew A. Peterson

Enclosure

cc:

Bill Lockyer, State Attorney General Jaime Patterson, State Attorney General's Office (All with copy of enclosures)

Leslie Ewing, California Coastal Commission-Lisa Haage, California Coastai Commission Sandy Goldberg, Esq., California Coastal Commission Lee McEachern, California Coastal Commission Pat Veesart, California Coastai Commission Marsha Venegas, California Coastal Commission Scott Peters, Council Member, City of San Diego Gary Halbert, City of San Diego Kelly Broughton, City of San Diego Edith Gutierrez, City of San Diego Tracy Elliott-Yawn, City of San Diego Rob Hawk, City of San Diego Werner Landry, City of San Diego Sharren Carr, City of San Diego Ted Lee, Mooney & Associates Mark Farrington, PE Dave Russell, Christian Wheeler & Associates Chip Wilson, Landscape Architect Christopher J. Cannolly, Esq., Peterson & Price Victor Fargo (Only with copy of \$/22/05 letter)

38 462

# Pallamary & Associates Land Use Consultants

August 10, 2005

(O) \$58-454-4094

(F) 858-454-4667

File No. 04-1014

Peter Douglas, Executive Director California Coastal Commission South Central Coast 89 South California Street Suite 200 Ventura, CA 93001

Re: Fargo Pool Construction 2610 Inyaha Lane, La Jolla Stop Work Request

Dear Mr. Douglas,

As you are aware, I have been retained by Mr. Fargo as his land use consultant, in order to assist him in reviewing and processing the various permits associated with construction of the swimming pool in his back yard. The original issuance of the permit from the City of San Diego (29138) occurred in April of 2004.

My involvement arose following a series of questions initiated by the City of San Diego after several of Mr. Fargo's neighbors expressed concerns with the construction of the pool. Upon assuming my role in this matter, I began communicating with the City and I subsequently retained and reviewed all of the work prepared by the various consultants we retained in order to address the City's and the neighbor's concerns. In essence, I am the project quarterback.

I am in receipt of the recent communications from the California Coastal Commission in connection with their delivery of a Notice of Intent ("NOI") to Issue an Executive Director Cease and Desist order for the construction of the City permitted swimming pool located in Mr. Fargo's back yard.

This request is it ill-advised and, if Mr. Fargo were to stop work at this stage of construction, he would place his family and his home in jeopardy. A stoppage at this critical juncture would constitute a serious threat to the health, safety and welfare of his family, his property, and his home.

Before I provide you with my reasoning for this position, I must tell you I am very concerned with the Commission's actions. When I met on site with coastal staff, they were aware of the construction activities and we made it very clear that given the nature and state of construction, the site was in a very vulnerable condition. As there were no objections from coastal staff, we all agreed my client would continue his construction in accordance with the approved plans. During the various meetings associated with this matter. City staff informed me that they had extensive communications with coastal staff, that coastal staff was aware of this proposed construction activity for guite some time and that they had no objections, nor did they attempt to stop this work.

In the way of a brief background, on April 5, 2204, sixteen months ago, the City of San Diego issued a ministerial permit. No. 75384, PTS 29138, to construct his pool. In accordance with the approved plans, all the necessary permits were issued. After construction started, in July of last year (some 13 months ago), several neighbors began filing complaints with the City over the work that had commenced. On July 23, 2004, Duke Fernandez from Neighborhood Code Compliance and Edith Gutierrez, a City coastal clanner conducted a site inspection and determined that the

39 762

#### August 10, 2005

#### Peter Douglas, Executive Director

grading appeared to be too close to the property line and appeared to exceed the permitted scope of work. My client was asked to stop work so that issue could be looked into. 13 months ago, on Tuesday, July 27, 2004, City staff and I met with my client to discuss the extent of work that was occurring.

An inspection revealed that a small amount of dirt had sloughed into the adjacent canyon. As the records will disclose, this area was not graded, it had merely been covered with loose slough material. At the request of City staff, Mr. Fargo retained the services of a biologist to evaluate the impacts of this material. He determined that it was of no significance whatsoever and that all that had to be done was for the dirt to be raked up and redeposited back onto the site. All of the consultants agreed as to this simple solution. Our biologist noted that the area where the dirt had rolled onto was already disturbed and it was covered with non-native ice plant and as such, did not impact anything in the canyon. It is worth noting that City staff informed us that in their opinion, under the terms of the existing permit issued in 1989, this area was supposed to be denuded of plants as it was in an approved brush management zone. It was thus neither environmentally sensitive and, by definition and pursuant to the terms of the existing approved permits, disturbed. All of this, of course, is thoroughly documented in all the City's records (which we will make available to you at any time).

When Mr. Fargo's contractor recommenced construction, problems arose when the grader accidentally slipped on the hillside. In doing so, a small amount of dirt rolled down the hillside to the other side of the fence. As noted and in accordance with our discussions with city staff, their geologist, our biologist, their biologist, our engineer, the City's coastal staff, their code compliance people, all agreed we would sweep up the dirt and install a silt fence to prevent any further spills. The point is, Mr. Fargo has met all City and coastal staff requirements.

Throughout these events, some 14 months ago, the state coastal staff was involved as were the neighbors and their attorney. In addition to these concerns, what is even more troubling is the conversation I had with coastal staff regarding any actions they might be considering. I explained that in my personal and expert opinion, it would be premature for them to do anything until they reviewed the existing files and studies. Instead, and to quote the staff report:

"At the time of this report, Commission Staff has asked for, but not received the City file and thus, has very little information with regard to the City's action."

This statement is a gross misrepresentation of the facts and the truth. When I met with coastal staff, I informed them that my office was five minutes away and that I had complete and detailed copies of all City records and plans and that I would gladly share them with them. My offer was witnessed by City staff and my client and it was made several times to Coastal Commission staff. As is evident, staff has instead elected to adopt this course of action without having reviewed the files which are available to them, have been available to them, and remain available to them to date and are still available. They have thus accepted this appeal before availing themselves of the facts.

As can be seen by the enclosed photos, Mr. Fargo's home and the adjacent canyon system are now in a very vulnerable and fragile condition. There are considerable volumes of uncompacted dirt that could be washed down into the canyon and there are significant hazards that could result in the loss of life, limb and property. My concerns are analogous to stopping a surgeon in the middle of open heart surgery. The time to cease construction has long since passed. The only safe and sound thing is for Mr. Fargo to proceed with his permitted work. Otherwise, there could be grave consequences. If there are, who will be responsible for them? As coastal staff was aware of this construction activity some time ago, why are they now telling Mr. Fargo to stop when they allowed him to proceed to this stage of construction after he has vested his rights? To cate, Mr. Fargo has spent in excess of \$100,000. He proceeded in good faith based upon validly

40 462

Peter Douglas, Executive Director

issued permits. All approved setbacks and erosion control measures (BMP's) have been implemented.

In the event the Coastal Commission insists that their directive must be followed, the California Coastal Commission must assume and accept complete and absolute responsibility for any problems that may arise in connection with this stoppage. I would also insist that they provide Mr. Fargo with a 5-million dollar liability policy as it is necessary to cover the extraordinary cost and inevitable damages that will arise as a result of this proposed delay. My reasoning and evidence are as follows.

This week, the National Weather Services issued a series of flash flood warnings for San Diego County. Late last month, the San Diego Union reported "A summer thunderstorm unleashed over the mountains and deserts last night, dropping record rainfall on the area before retreating. The storm dumped 2.3 inches of rain on Mount Laguna in just under 40 minutes, according to the National Weather Service." As we all know, last year was one of the worst years on record in terms of rainfall and inclement weather. There were a great many mudslides throughout Southern California, several of which resulted in loss of life and property. Consequently, and so the record is clear; if the Coastal Commission stops this project, they will be solely responsible for the consequences of their actions.

In support of my observations, as can be seen on the enclosed photographs, a series of uncompacted staging areas are situated around the base of the pool. Once construction is completed, this material will be compacted and replaced in and around the pool and the resultant slopes will be planted. This will serve to stabilize the slope and protect it from erosion. Until this material can be relocated and the slope stabilized, the home and canyon are at risk. And until the pool is constructed to a point of stability, the dirt cannot be moved.

The foundation has already been poured and there are large sections of rebar exposed and scattered throughout the project. These constitute a health and safety hazard for everyone. Mr. Fargo has a large family and he has been blessed with many grandchildren who will be unnecessarily exposed to physical harm.

I would note that while construction is occurring, the workers keep the area stabilized as this is an ongoing project. On a day by day basis, they keep the area secured and they continue to stabilize the forms while advancing to the next stage of construction. Now, because the Coastal Commission did not protest this work earlier and because the project has advanced to this stage of construction, the forms and rebar are precaricusly perched. As is abundantly evident, any slope failure or excessive rains will undermine and disrupt this system. Therefore, if this project is stopped, the uncompacted slopes will wash into the sensitive canyon, the forms will collapse and the rebar will become dislodged. The dirt will be undermined and the house will be placed in jeopardy. This will create a very hazardous condition. If this happens, will the Coastal Commission clean the canyon, rebuild the house and hillside? Once the mud and silt destroy the formwork, the rebar will become inundated and once the water and rust set in, the rebar may have to be removed if there is too much water intrusion. The costs could become significant.

Any suggestion to stop construction in light of this potentiality as well as the onslaught of the pending rainy season is irresponsible and reckless and without precedence. It is conceivable that any delay would be extended through bureaucratic manipulation only worsening conditions.

As this action, will be contrary to Mr. Fargo's wishes and the advice of his consultants, will the State Geologist be assuming responsible charge of this site and conditions in accordance with his legal duties under the Business and Professions Code?, Mr. Fargo's consultants cannot and will not be responsible for the consequences of this W-conceived action.

41 462

#### August 10, 2005

#### Peter Douglas, Executive Director

Laiso trust that the commission has engaged the services of qualified individuals in accordance with their duties under state law as well as the California Code of Regulations (CCR). The CCR are a series of regulations that have been formally adopted by state agencies, reviewed and approved by the Office of Administrative Law, and filed with the Secretary of State. These regulations are intended to govern the activities regulated by the state to assure uniformity and consistency between the various disciplines. The California Coastal Commission is bound by the CCR to assure that all safety measures, engineering practices and construction procedures are followed as they will be assuming complete and absolute responsible charge for this project. Assuming they intend to abide by their obligations under law, it would be appropriate for them to submit their plans to Mr. Fargo and his insurance company to assure that these plans are acceptable. Otherwise, he may not have adequate coverage for any disasters that may occur. I would thus assume the Coastal Commission's proposed bond will be nominally adequate for this purpose.

Please note I will continue to document this matter as we are also compiling a response to the staff report which has taken extraordinary liberty in misrepresenting the facts in this case.

#### Sincerely,

PALLAMARY & ASSOCIATES

Michael J. Pallamary, PL

Encl:

CC: Victor Fargo, Client

Matthew Peterson, Attorney at Law Christopher Connolly, Attorney at Law Lisa Haage, California Coastal Commission Sandy Goldberg, Esquire, California Coastal California Lee McEachern, California Coastal Commission Pat Veesert, California Coastal Commission Marsha Venecas, California Coastal Commission Jaime Patterson, State Attorney General Scott Peters, Council Member City of San Diego Gary Halbert, City of San Diego Kelly Broughton, City of San Diego Edith Gutierrez, City of San Diego Tracy Elliot Yawn, City of San Diego Rob Hawk, City of San Diedo Werner Landry, City of San Diego Sheri Carr, City of San Diego Ted Lee, Moonev & Associates Mark Farrington, PE Dave Russell, Christian Wheeler & Associates Chip Wilson, Landscape Architect

041014lettertodeugias081005.dob

42462

CHRUSTIAN WHEELER L U L

August 11, 2005

CWE 2050785.01

Pallamary & Associates 7755 Fay Avenue, Suite J La Jolla, CA 92037 Attendon: Michael J. Pallamary, PLS

### OBSERVATION OF SWIMMING POOL CONSTRUCTION, FARGO RESIDENCE, 2610 INVAHA LANE, LA JOLLA, CALIFORNIA SUBJECT:

Ladies and Gentlemen:

5 understand that, per the directive of the California Coastal Commission, the construction of the swimming exposed in the area of the proposed swimming pool that is under construction within the western portion In accordance with your request, we have conducted a site visit to observe the geotechnical conditions the residential lot located at 2010 Inyaha Lane in the La Jolla area of the city of San Diego, California. pooi has been halted.

granular soüs, which we anticipate have not been removed from the subject site because they are to be placed approximately 18-inch-duck surficial veneer of native subsoil, consisting of moist, stiff to very stiff, sandy clay 9 . . . that the area of the swimming pool is underlain by Quaternary-age terrace deposits that are locally referred (CL), was noted to cap the native terrace deposite. Additionally, stockpiles of the soils excavated from the stockpiles were noted to be up to approximately four feet in height and consist of loose and uncompactd, As noted during our surface reconnaissance of the site, the existing excavations for the pool bowl indicate excavations were noted to consist of light reliowish-brown to reddish-brown, sury sandstone (SM). which Such as the Lindavista Formation. The materials of the Lindavista Formation exposed within the existing proposed pool bowi exist adjacent to the northern, southern, and western sides of the encavation. generally moist and dense to very dense in consistency. Adjacent to the existing excavations, an as structural backfill around the upitil portions of the pool bowl. 113

A: 4.

u ∪

И 4 11

( (

1.11日本文文文

... (1 (;

 $\sum_{i=1}^{n} |c_{i}|^{2} \leq 1 \leq 1 \leq 1 \leq 1$ 

11 15 17

Subore 12

7. CI CN

### August 11, 2005 -

Page No. 2

Although the performance of quantitative slope stability analyses was not within our authorized scope of services for this project, it is our professional opinion and judgment that appreciable geologic and geotechnical risks to the subject site and adjacent, downhill areas could arise should the existing pool excavation and stockpiles of loose, granular soils remain exposed in their current conditions for an extended period of time. Specifically, should a rainfall event cause a collection of surface waters within the base of the existing pool excavation, saturation of the near surface soils beneath the pool would serve to decrease the overall stability of the subject site and adjacent, sloping areas. Furthermore, the existing stockpiles of granular soils on-site should be considered susceptible to erosion and surficial slumping in the event of a significant rainfall event. As such, from a geologic and geotechnical perspective, it is our professional opinion that to the greatest degree possible, the exposure time associated with the existing pool excavation and soil stockpiles be minimized so as to not unduly increase the potential for geologic and geotechnical hazards on or adjacent to the subject site.

If you have any questions after reviewing this report, please do not hesitate to contact our office. This opportunity to be of professional service is sincerely appreciated.

Respectfully submitted, CHRISTIAN WHEELER ENGINEERING

Charles H. Christian, R.G.E. #00215

CHC:DRR cc: (5) Submitted (1) via fax 858-4544667





David R. Russell, C.E.G. #2215



14 4 62



CIVIL ENGINEERING CONSULTANTS

11878 /14 FIRUL • SAN CIEGO, CA 92128 TEL1(958) 878-9490 • FAX. (808) 675-9487

August 11, 2005

Mr. Michael J. Pallamary Pallamary & Associates 7755 Fay Ave., Suite J La Jolla, CA 92037

Subject: Fargo Pool Construction Stop Work Notification, 2610 Inyaha Lane, La Jolla

Dear Mike:

Pursuant to you notifying my office of the stop work notice issued by the California Coastal Commission, I hereby rescind any further involvement my company has played to date in the design, permitting, or construction of the pool.

Based on my review of current photos taken of the site. I feel it is extremely irresponsible to leave the site in the condition it is in today with no ability to continue work. The potential for erosion of the site without proper slope stabilization, as well as the completion of the pool for safety reasons makes no sense. As a result, Farrington Engineering Consultants can not be held liable for site conditions we have no ability to recommend changes on in the interest of public safety.

Sincerely,

Mark A. Farrington, PE



F. WhirdBood Farge Pool Consultant Termination United die

45462

## 2610 INYAHA LANE LA JOLLA, CA

### REPORT ON CEASE AND DESIST ORDER ISSUED BY CALIFORNIA COASTAL COMMISSION

PREPARED BY PALLAMARY & ASSOCIATES 7755 PAY AVENUE, SUITE J LA JOLLA, CA 92037

ŝ

Υ Ç

NHCHAEL PALLAMARY, FLS 4830

AUGUST 9, 2005


\$, PAA (4-1014 9, 1039 14 6

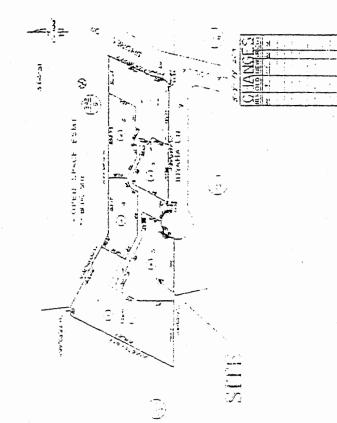
و چې

and the second of the	· •	• •	Z				د. در ۲۰۰۰ ۲۰۰۰ ۲
aparper, and of a part of the		\$ · · · ·	-		9	2	3
1.1.1. <sup>2</sup> .1.1.1.1.1.1.1.1.1.1.1.1.1.1.1.1.1.1.1	1 6 8	<u>ن زاند. بند. بند ا</u>	5. 5		<u>с</u>		in a little through the
	S		t : 2	8	2 9	s' i 🖌	Σc
8 6						N TERRE	
	•••••				*********	• • • * • * • ≥ <i>1</i> •,	• · • · • · • · • · • · • • • • • • • •



AERIAL PHOPO





10.000

COUNTY ASSESSOR'S PLAT

5 PAA 04-1014 2 2 OP 14

MALE DIOZ CONTRACTOR SON

Ð

创作

# FLASH FLOOD WATCH

IMMEDIATE BROADCAST REQUESTED FLOOD WATCH NATIONAL WEATHER SERVICE SAN DIEGO CA200 AM PDT SUN AUG 7 2005 FLASH FLOOD WATCH IN EFFECT FROM 10 AM UNTIL 8 PM FODAY FORL. . SAN DIEGO COUNTY ....

JIGELY ... OVER THE RIVERSIDE AND SAN DIEGO COUNTY OF THE INLAND VALLEYSADJACENT TO THE MOUNTAINS. NIOIST UNSTABLE AIR IN EASTERLY FLOW ALOFT WILL VIOUNTAINS AND DESERTS AND OVER THE PORTIONS PRODUCE THUNDERSTORMS OVER THE MOUNTAINS AND DESERTS TODAY. FLASH FLOODING WILL BE

# CAUSE MUD SLIDES, ROCK SLIDES AND **JOCALLY HEAVY RAINS COULD ALSO DEBRIS FLOWS** ....

÷\$ ;

R PAA 04-1014 8 4 OF 14 8

### SignOnSamDiago.com MEALINESS IN SUCCESSION REPORTS

;)

\$

έ

### BACKCOUNTRY MUDSLIDE MESS

Motorists rescued after rains; no injuries reported

ż

By Jamuy Sheater and Craig Guistatson म्बिन्न क्रिक्षतः - नजन रखनेम हः

August 9, 2005

back country yestervlay, trappung cams triggered and slides in the WARMER STRINGS - HEAVY creating a meas, officials satd. medonals in their cars and

undslides and about seven car's About 4U2 miles of county road S22, also known as San Felipe Road, were affected by the got stuck or stranded

and to be - 1:1 --فالمتالم بالملاف

ter de la co .... sul as s المرابيا برام 1 d b o l

conducted at mile marker 2, and

no one was mjured; said a dispatcher with the Hearthand Fire Department A swill water research was

Z

5

AUGUST 9, 2005 - NEWSPAPER HEADLINE

PAA 04-1014 2

Rescue workers extract a man after a mudslide in La Conchita, Calif., Monday, Jan. 10, 2005. A huge mudslide crashed down on a coastal hamlet, killing two people , injuring nine and leaving at least six missing as Southern California's saturated terrain began to give way under the onslaught of drenching storms that have sent rainfall totals to astonishing levels. (AP Photo/AI Cuizon)



		· · · ·	н 1. 1. г.	2010-11-02	2 5 7	
	2	: 3 . L	5 5	5 7 × 5	-	· · · · · · · · · · · · · · · · · · ·
		2				ale faith an ann an ann ann ann ann ann ann ann
QQ				ADDITION OF A		

RECENT MUDSUDE DISASTER

R PAA 04-1014

51

A start to a substant of the start of the

40446

որով

manta

È

ţ

C

S

9

ļ

3

\$

head for the base of opportune the forced

111 × 1 × 111

a the first of 5 F F F F F Constraints and the second second The second se

···· The scale Concerned second and the network of the Republic California and the Concerned and the Anthonia bes be as yes as Proceder of the and between best basis and by the new above provide a statement. Between the statements is a strending construction of the exclusion of the fact where construction instants of the process such that the distribution of the statement of the specific statement of

the profession results from equipped of the second of the second second second second second and occubite of exponenties in a relian. Neero ILD adviction dense proved or ગોગમાં તેમમાં મેળવે છે. આ ગોગણે જે તેમ પ્રાથમિત છે. આ સમયક્ષ સાથે સાથે સાથે આવે મેળવા મેળવા પ્રાથમિત સાથે જે આ relevant of the extension defined pressures are servered and another define and not been a u a the such a chair is a greache tailine when where it is a forther lightight act prive. The conserve se las resolds en 12 contour a ture plane set en la satar la tallegue nombre d'ar entrateur en the transmission of the standard sector the cheft provide that the last sector of the transmission of transmission of the transmission of transmission the set of the second of the properties of the metric of the second second second second second second second s r ha hairte a'r ear 1.41-1. - street p .

the during the f the receiver of the presence under each Charles for the Australian consistence on the 1000 The state of the state of the second second discon entrated sons for two the state of tight at these solutions and an one at the construction of a mean acti A state of the fits of the states of the defense of the solution to equal some and active solution at the shift on the M. SOLUTION and the induction of the distribution of the second of the material franches is care of the transfer to co ર હતું છે. આ ગામ જે તે છે કે પ્રાપ્ય છે છે છે છે છે છે છે છે છે. આ ગામ જે છે જ -1 - F-1er er er er er er gebrucken och er bler er diene kinnlichen beneforden som hannen er gehand som mer die Fe .' ilidaa een toore e valuete canto E-putapo d'esti worka, koj oon jir, en gee s to contractions and the relations the proclement with which there is above strates the strategy during the induced significant spectrum in the fig-Acceleration of the first second s

**د**. 2

8

:

Ċ

۵.

Ľ

ż

ç

5

2

Ś

26


DR. INMAN'S REPORT

11 H A 1, . . . . . <u>.</u> . . . is the trace of a headle differential the task of an the second starts. 1.46 ÷ is dealer that the and had present near the states for The rate point of the set of a B. F. C. equived a subscription of the original sectors. A. 11 - I = 150.5 - 11-

. . . . . 5 in the second second . = 1 1 404 11


2


**S** PAA 04-1014 **S** 7 OF 14



### 


**7** T







	· :				: '	: :	<b>,</b> ,,,	τ τ <sub>ε</sub> τ <sub>ε</sub> τ
-charden hunder have a	•		;		5		· .	3
1. 1. 1. Z Instruction of the second	1 5	ê '	. 3	5	<b>?</b>	2 C		
	ż	•	•	ł	¢ 8	۰. ٤	<b>3</b> S	+ ×2
		-	And the second second					

· · ·








EXISTING SITE CONDITIONS


PAA 04-1014

,	۳.	,															
			• • •		£, '		• .	Z	: :	: :	7	`	7	<b>.</b> .		£ <sup>111</sup>	
	ubjalani	i i perit	al de C	ε		<b>,</b> <sup>1.</sup>		÷			4		-	3	••••	6 ···· 1	,
	S.1.1.5				្ ទ	2 <b>5</b>	A A IN R A A A A A A A A A A A A A A A A A A	<u>}</u>		¥.ε			3				
	S	• P. 1 P	an a	1	S ,		t	¢	8	٤	)	s		<del>،</del> ۲	Xe	··/[]-[-	
		â	5			Contradisti S			125	1				ST 55.5	(C. 11)	1.	



**EXISTING SITE CONDITIONS** 

7 PAA 04-1014 7 14 OF 14



FARRINGTON

Cal of UZ

CIVIL ENGINEERING CONSULTANTS

August 22, 2005

Mr. Michael J. Pallamary Pallamary & Associates 7755 Fay Ave., Suite J La Jolla, CA 92037

Subject: Fargo Pool Construction Stop Work Notification, 2610 Inyaha Lane, La Jolla

Dear Mike:

As you may recall from my August 11, 2005, letter to you regarding the Fargo pool issues, I withdrew my involvement in Mr. Fargo's pool construction based on a stop work notice issued by the Coastal Commission. Without the ability to oversee this project as well as to advise Mr. Fargo as to the resolution of engineering issues, and to recommend any site remediation to contain potential runoff issues that may arise, my company's exposure to a potential lawsuit was in question. Subsequently, I have been asked by you to make recommendations to secure the site from runoff as well as to comment about the effects of the stop work notification on the pool and property.

Acting not as the Engineer of Work for the site design, I can only make recommendations in a manner consistent with health and safety concerns, sound construction and engineering practices as well as the points raised in the Christian Wheeler Engineering letter of recommendation. Please note these opinions are being offered as a courtesy and are not intended to be provided as the Engineer of Work. I believe the best manner in stabilizing the construction around the pool is to complete the pool walls and use these walls to retain the soil that would be placed there in the ultimate configuration. This would allow for proper compaction and keep the temporary slopes from further erosion into the pool. Additionally, landscape material could be planted immediately and established prior to the rainy season taking hold. I strongly recommend against any temporary walls being placed in lieu of the pool walls since this has the potential to cause leakage when the pool is filled. In other words, the pool walls should be constructed consistent with the pool contractor's construction drawings and the method of construction which has been performed to date. With respect to the notion of partial wall construction, because of the nature of this structure, the pool walls should be poured as a continuous system so as to maintain their structural integrity. Otherwise, you run the risk of creating cold joints, thereby compromising the structural integrity of the wall.

F:\WordDocs\Fargo Pool Limited Site stabilization Recommendations.doc

Mike, should you have any question, please feel free to call me at your convenience.

Sincerely,

Atanin hail Mark A. Farrington, PE

Cc: Matthew Peterson, Peterson & Price



F:\WordDocs\Fargo Pool Limited Site stabilization Recommendations.doc 11679 VIA FIRUL • SAN DIEGO, CA 92128 • TEL: (858) 675-9490 • FAX: (858) 675-9487

62 462

STATE OF CALIFORNIA-CALIFORNIA COASTAL COMMISSION

SAN DIEGO COAST REGIONAL COMMISSION 6154 MISSION GORGE ROAD, SUITE 220 SAN DIEGO, CALIFORNIA 92120-TEL. (714) 280-6992

PROJECT SUMMARY/PRELIMINARY RECOMMENDATION

F6200 CONTROL NO.:

APPLICANT:

Facilities Development Co. 1744 - 6th Ave. San Diego, CA 92101

AGENT:

John D. Thelan 530 B St. San Diego, CA 92101

PROJECT LOCATION:

Northwest corner of La Jolla Shores Dr. and Inyaha Ln., La Jolla, CA (APN 344-010-09)


PROJECT DESCRIPTION: As part of a planned residential development (PRD), the applicant proposes to construct 5 individual homes with attached, 2-car garages, a swimming pool, sauna, and a tennis court. The homes would be split level-1 and 2 stories. Access to the homes and facilities would be from Inyaha In. 12 additional parking spaces would be provided for guest use. Approx. 1,000 cu. yds. of soil would be imported for project construction.

> Lot area 118,300 sq. ft. Building coverage 14,740 sq. ft. (12%)Paved-area coverage 14,400 59. ft. (12)40,800 sa. ft. (359 Landscape coverage Unimproved area 48,360 sq. ft. (41%)2 per home. 12 for guest Parking spaces R-1-20 Zoning General plan low density Height above average finished grade - 22'

\*\*SEE SPECIAL CONDITI

STAFF NOTES:

Detailed Project Description - The proposed project involves the planned develop ment of 5 individual homes with attached, 2-car garages. A swimming pool, sauna, and a tennis court also would be constructed. Development would occur on the level or eastern portion of the property (approx. 75% of the site), leaving the canyon or western portion (approx. 25% of the site) undisturbed. Approx. 1,000 cu. yds. of fill would be imported for project construction. The buildable portion of the subject property is zoned R-1-20, with proposed density at 1.9 du/net ac. Access to the property would be by way of Inyah; In. 10 garage parking spaces would be provided with an additional 12 off-street spaces available for guests. The property is located northeasterly of the main portion of sumn canyon, with the westerly approx. 25% of the lot located within the upper reaches of thi canyon. This western portion is a west-facing canyon slope. No development is proposed for this portion of the lot.



EDMUND G. BROWN, JR., Governo

any

ROBERT C. FRAZEE Chairman

VIRGINIA BRIDGE Vice Chairman

JEFFERY D. FRAUTSCHY Representative to the California Coastal Commissio Bruce H. Warren Executive Director

Project Summary & Preliminary Recommendation, F6200 Page 2

2. <u>Project Site and Surrounding Area</u> - The project site is presently vacant, with the elevations on the site ranging from 390 ft. MSL near La Jolla Shores Dr. down to approx. 290 ft. MSL within Summer Canyon. The Summer Canyon portion of the site has a slope of 35% or greater, while the remainder of the site is relatively level. The ground surface elevation which divides the canyon portion of the lot from the relatively level portion is indicated on the plot plan as 72.50 ft.

As previously indicated, the property is located northeasterly of the main portion of Summer Canyon, with approx. 25 percent of the lot located within the upper reaches of this canyon. Further to the west on the other side of the canyon are open, vacant lands that belong to the University of California. Low-density, residential development is found immediately to the north and across Inyaha Ln. to the south of the property. La Jolla Shores Dr. borders to the site on the east.

3. <u>Environmental Conditions</u> - The westward-draining main portion of Sumner Canyon lies to the southwest of the project site. This canyon is a private nature reserve owned by the Scripps Estates Associates. This canyon contains an abundant and diverse amount of Southern California coastal sage vegetation. Substantial use of the canyon by wildlife has been noted. Similar vegetative and wildlife conditions are associated with that westerly. portion of the site located within Sumner Canyon. A chain-link fence prohibits access from this portion of the property into the privately owned section of Sumner Canyon.

4. La Jolla Community Plan - The land proposed for development has been designated for both very-low density residential use (0-5 du/ac) and open space and parks use by the La Jolla Community Plan. The open space and parks designation generally refers to the western or canyon portion of the property proposed for open space. The zoning to implement the open space portion of the plan under the PRD is HR (Hillside Review) while the present zoning for the buildable portion of the property is R-1-20 to correspond to planned, verylow-density, residential use.

5. <u>Public Access</u> - Section 30604(c) of the 1976 Coastal Act states that: "every coastal development permit issued for any development between the nearest public road and the sea or the shoreline of any body of water located within the coastal zone shall include a specific finding that such development is in conformity with the public access and public recreation policies of Chapter 3."

In regard to public access, Section 30212 states that: "public access from the nearest public roadway to the shoreline and along the coast shall be provided in new development projects except where (1) it is inconsistent with public safety, military security needs, or the protection of fragile coastal resources, (2) adequate access exists nearby, or (3) agriculture would be adversely affected. Dedicated agcessway shall not be required to be opened to public use until a public agency or private association agrees to accept responsibility for maintenance and liability of the accessway."

Similarly, Section 30211 states that: "development shall not interfere with the public's right of access to the sea where acquired through use, custom, or legislative authorization, including but not limited to, the use of dry sand and rocky coastal beaches to the first line of terrestrial vegetation."

Because the project site lies between the sea and the nearest public road, Section 30604(c) ... of the Act-requires that the issue of public access be addressed. Defined paths traverse the property, leading from La Jolla Shores Dr. into Sumner Canyon. However, access to the beach through Sumner Canyon is effectively blocked by a fence bordering the privately owned Sumner Canyon property to the south. This fence was erected some time ago by the Scripps Estate Associates to prevent access from the subject property to the ocean by way of Sumner Project Summary and Preliminary Recommendation, F6200 Page 3.

Canyon. The nearest beach access is found through Black's Canyon, located just north of Summer Canyon. There is limited use of the site by the public for view appreciation of the adjacent canyon and nearby ocean.

6. <u>Modification of the Site</u> - Section 30253 of the Coastal Act states that: "new development shall . . .(2) assure stability and structural integrity, and neither create nor contribute significantly to erosion, geologic instability, or destruction of the site or surrounding area or in any way require the construction of protective devices that would substantially alter natural landforms along bluffs and cliffs."

Development of the project is not expected to contribute significantly to erosion, or geologic instability of the site. However, plans submitted by the applicant indicate that the proposed north and south residences of Planned Unit A would have patios extending westward or canyonward of the 72.50 ft. elevation line. Development to the west of this canyon demarcation line would require filling or other supportive structures which may be inconsistent with the aforementioned section of the Act.

7. <u>Compatibility with the Adjacent Summer Canyon</u> - Section 30240(b) of the Coastal Act states that: "development in areas adjacent to environmentally sensitive habitat areas and parks and recreation areas shall be sited and designed to prevent impacts which would significantly degrade such areas, and shall be compatible with the continuance of such habitat areas." The environmentally sensitive Summer Canyon habitat area is found along the projectswest side. Development on the level portions of the subject lot is not expected to adversely impact upon this sensitive habitat area; however, development of the proposed patio areas of Unit A would require the addition of fill or supportive structures which may increase erosion into Summer Canyon.

8. <u>Scenic and Visual Qualities of the Project Site</u> - Section 30251 requies that the "scenic and visual qualities of coastal areas shall be considered and protected as a resource of public importance. Permitted development shall be sited and designed to protect views to and along the ocean and scenic coastal areas, to minimize the alteration of natural land forms, to be visually compatible with the character of surrounding areas, and were feasible, to restore and enhance visual quality in visually degraded areas."

Presently, there is limited use of the site by the public for view appreciation; most distant views of the ocean along the project site view corridor are experienced from vehicular traffic along La Jolla Shores Drive. Development of the proposed project would reduce such views to the ocean.

### KEY ISSUES:

1. Because the proposed development is located between the sea and the first parallel public road (PRC 30604(c)), a determination must be made as to whether adequate public access exists in this area and whether any portion of this site should be reserved for access purposes.

2. Would residential development as proposed create or contribute significantly to erosion, geologic instability, or destruction of the site or surrounding area?

3. Would development adversely affect the habitat resource values of the adjacent Sumner Canyon?

4. What effect would development have on the site's existing scenic and visual qualities?

Project Summary & Preliminary Recommendation, F6200 Page 4

### PRELIMINARY RECOMMENDATION:

Staff recommends that the San Diego Coast Regional Commission <u>ISSUE</u> a permit for the proposed project subject to the following special conditions: SPECIAL CONDITIONS:

1. That no development occur to the west or canyonside of the 72.50 elevation line as indicated on the attached plot plan. This would prevent any filling or supportive structures which may create or contribute significantly to erosion or geologic instability of the site.

2. That the development be graded and designed so that drainage into Sumner Canyon is not significantly increased over that of natural runoff.

3. No construction shall commence in reliance upon this permit until a detailed landscape plan indicating the type, size, extent, and location of plant materials, and other landscape features has been submitted to, reviewed, and determined adequate in writing by the Executive Director. Drought-tolerant plant materials shall be utilized to the maximum extent feasible. Landscaping used throughout the development should consist of lowgrowing vegetation to preserve views through the property of the ocean. Use of low-growing vegetation is especially important along Inyaha Ln. and in association with the residences of Unit A.

4. That any fence constructed around the proposed tennis court be of such height and composition as to not obstruct any views of the ocean from La Jolla Shores Dr.

### FINDINGS:

1. <u>Applicability of Public Access Policy</u> - Section 30212 of the Act states that: "Public access from the nearest roadway to the shoreline and along the coast shall be provided in new development projects except where it is inconsistent with public safety, military security needs, or the protection of fragile coastal resources. ..." Even though a defined path leads from the subject property to the ocean by way of Summer Canyon, access along this path is effectively blocked by a fence along the northern boundary of Summer Canyon. As was mentioned previously, this fence was placed along this boundary by the Scripps Estates Associates in an effort to restrict access into their privately owned canyon. The Commission believes that access to the ocean along this path would adversely impact upon the sensitive habitat values of this Canyon. Thus, by not requiring access with this particular development, the project can be found to be consistent with Section 30212 through its restriction of access for the protection of fragilecoastal resources.

In addition, Section 30211 of the Act provides that: "Development shall not interfere with the public's right of access to the sea where acquired through use or legislative authorization, including, but not limited to, the use of dry sand and rocky coastal beaches to the first line of terrestrial vegetation." However, even if it is assumed that public prescriptive rights exist, the continued use of such rights would impinge on the fragile ecological reserve which presently exists in Sumner Canyon. The Commission, therefore, finds that the public interest is best served by maintaining the ecologically sensitive habitat area of Sumner Canyon through the continued restriction of access through this canyon.

2. Protection of Existing Landforms - Section 30253 of the Act states that new development shall: "assure stability and structural integrity, and neither create nor

Project Summary & Preliminary Recommendation, F6200

contribute significantly to erosion, geologic instability, or destruction of the site or surrounding area or in any way require the construction of protective devices that would substantially alter natural landforms along bluffs and cliffs." The adherence to Special Condition 1 will effectively assure that development along the canyon rim will not create nor contribute significantly to erosion or geologic instability while providing for the preservation of the canyon rim natural landforms. . ..

3. <u>Compatibility with the Adjacent Summer Canyon</u> - The project can be found to be consistent with Section 30240(b) (protection of adjacent environmentally sensitive habitat areas) through the restriction of development west of the 72.50 foot elevation line. In this manner, potential erosion hazards from the development are eliminated.

4. Protection of Scenic and Visual Qualities - As stated, development on the site would reduce vista views to the ocean from La Jolla Shores Drive. However, the proposed residences will be sited and designed in such a manner to provide see-through glimpses (view corridors) of the scenic vistas from Inyaha Lane. In this manner, view losses would be mitigated. In addition, the low-growing vegetation required for the seethrough vista areas of the project will help to maintain such views.

### NOTICE TO APPLICANT AND OTHER INTERESTED PERSONS:

Color slides pertaining to this project may be shown to the Commission at the time of the Final Vote. Those wishing to see these slides, as well as other recent material received pursuant to this application, are welcome to do so at the Commission's offices prior to the day of the Commission meeting.

### IMPORTANT:

All appeals of Regional Commission decisions must be received in the State Commission office no later than 10 working days from the date of the Regional Commission's decision. Appeal forms are available at the Regional Commission office.

Foge 6 -

### WIEREAS

Facilities Development Co., 1744 - 6th Ave., San Diego, proposes As part of a planned residential development (PRD), the applicant proposes to construct 5 individual homes with attached, 2-car garages, a swimming pool, sauna, and a tennis court. The homes would be split level—1 and 2 stories. Access to the homes and facilities would be from Inyaha Ln. 12 additional parking spaces would be provided for guest use. Approx. 1,000 cu. yds. of soil would be imported for project construction.

Lot area	<u>118,300 sq.</u> ft.	
Building coverage	14,740 sq. ft. (12%)	
Paved-area coverage	14,400 sq. ft. (12%)	
Landscape coverage	40,800 sa. ft. (35%)	**SEE SPECIAL CONDITIONS**
Unimproved area	48,360 sq. ft. (41%)	DEB DEBOLAL CONDITIONS**
Parking spaces	2 per home, 12 for guest	
Zoning	R-1-20	
General plan	low density	
Height above average	finished grade - 221	
nergue apove average	finished grade - 22'	

Site - Northwest corner of La Jolla Shores Dr. and Inyaha Ln., La Jolla, (APN 344-010-09)

WEREAS the Regional Commission finds that the proposed development is in conformance with Chapter 3 of the California Coastal Act of 1976 (commencing with Public Resources Code Section 30200);

- WHEREAS the Regional Commission finds that the proposed development will not prejudice the ability of any affected local jurisdiction to prepare a local coastal program that is in conformity with the provisions of Chapter 3 of the California Coastal Act of 1976.
- WHEREAS the Regional Commission finds that there are no feasible alternatives, or feasible mitigation measures, as provided in the California Environmental Quality Act, available which would substantially lessen any significant adverse impact that the development as finally proposed may have on the environment.
- NHEREAS if the development is located between the mearest public road and the sea or shoreline of any body of water located within the coastal zone, the Regional Commission finds that the development is in conformity with the public access and public recreation policies of Chapter 3 of the California Coastal Act of 1976 (Public Resources Code, Sections 30210-30224)

WHEREAS such determination was made after a duly noticed and held public hearing before the San Diego Coast Regional Commission

THEREFORE; BE IT RESOLVED that the San Diego Coast Regional Commission approve the propose development as submitted by the applicant provided:

- 1. That the applicant agrees to adhere strictly to the current plans for the project as approved by the Regional Commission.
- 2. That the applicant agrees to notify the Regional Commission or the State Commission if there is no Regional Commission of any substantial changes in the project.
- 3. That the applicant will meet all the local code requirements and ordinances; and obtain all necessary permits from State and Federal Agencies.
- 4. That the applicant agrees to conform to the permit rules and regulations of the California Coastal Commission.
- 5. That the applicant agrees that the Commission staff may make site inspections of the project during construction and upon completion.

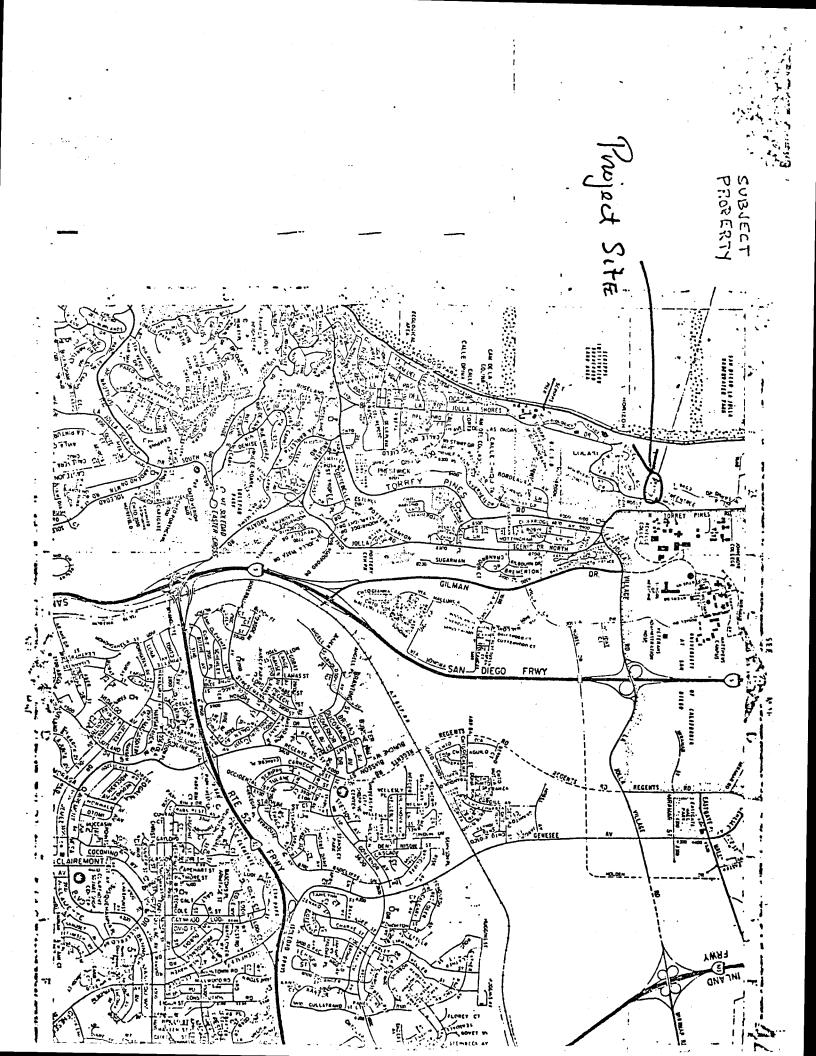
ADOPTED by the San Dicgo Coast Regional Commission by vote of \_\_\_\_\_yes, \_\_\_\_\_no,

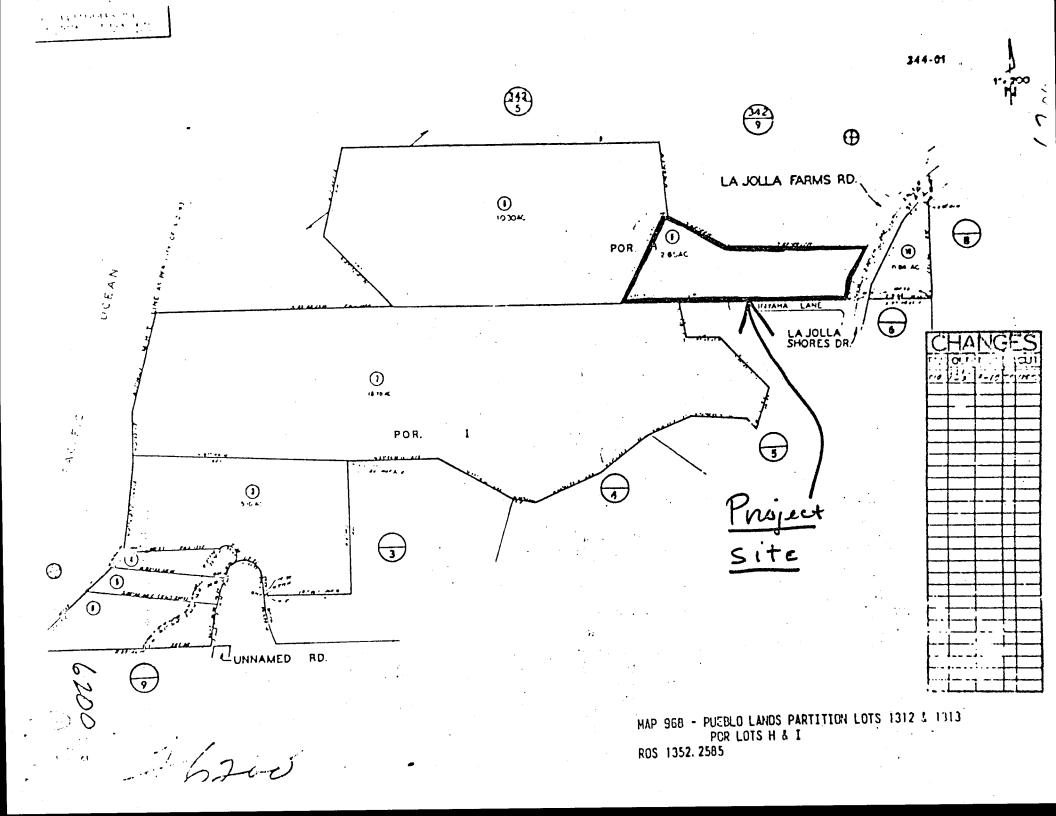
a. : Proliminary Recommendation, F6200

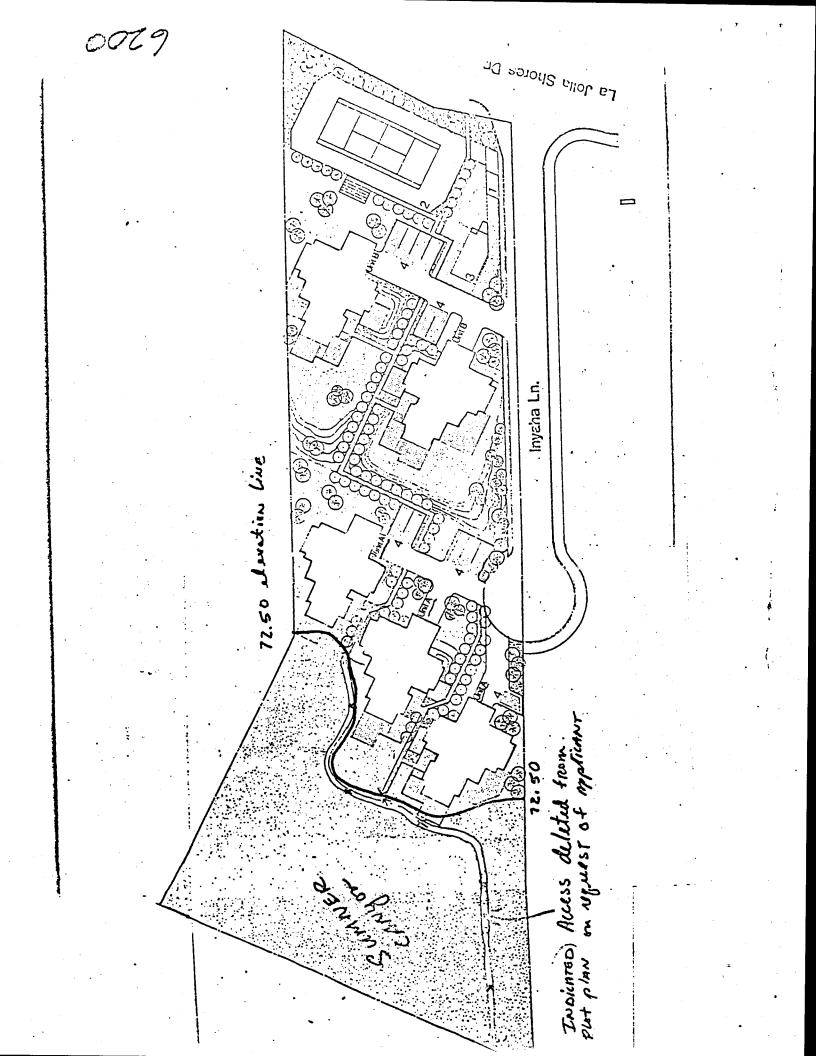
: Leptont occur to the west or canyonside of the 72.50 elevation line attached plot plan. This would prevent any filling or supportive attached or contribute significantly to erosion or geologic instability

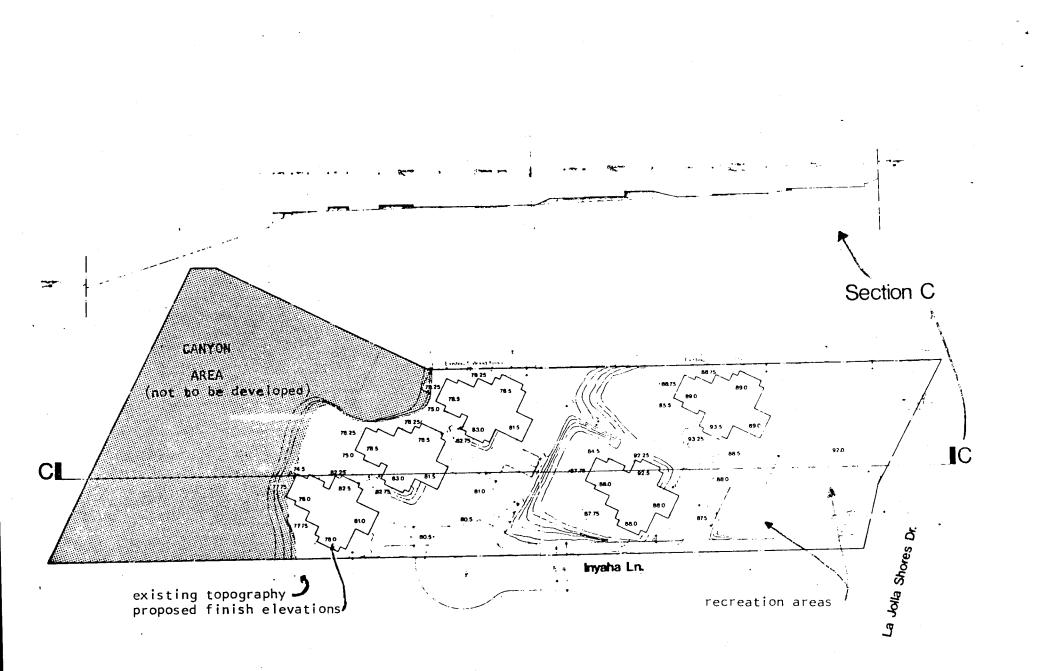
initial commence in reliance upon this permit until a detailed initial initiality the type, size, extent, and location of plant materials, and initially frequencies has been submitted to, reviewed, and determined adequate in writhe hereitive Director. Drought-tolerant plant materials shall be utilized to the in extent instible. Landscaping used throughout the development should consist of lowmentation to preserve views through the property of the ocean. Use of low-growing is the expecially important along Inyaha Ln. and in association with the residences

And the proposed tennis court be of such height and the proposed tennis court be of such height and construct any views of the ocean from La Jolla Shores Dr.









E.Q.D. No. 77-05-29 La Jolla Shores PRD

SITE PLAN

• • . STATE OF CALIFORNIA-CALIFORNIA COASTAL COMMISSION

EDMUND G. BROWN, JR., Governor

SAN DIEGO COAST REGIONAL COMMISSION 6154 MISSION GORGE ROAD, SUITE 220 SAN DIEGO, CALIFORNIA 92120-TEL. (714) 280-6992 ROBERT C. FRAZEE Chairman

VIRGINIA BRIDGE Vice Chairman

JEFFERY D. FRAUTSCHY Representative to the California Coastal Commission

Bruce. H. Warren Executive Director

November 4, 1977 DATE OF COMMISSION ACTION:

APPLICANT: Facilities Development Co. 1744 - 6th Ave. San Diego, CA 92101

AGENT: John D. Thelan 530 B St. San Diego, CA 92101

PROJECT LOCATION: Northwest corner of La Jolla Shores Dr. and Inyaha Ln., La Jolla, (APN 344-010-09)

DEVELOPMENT PERMIT

You are hereby granted a coastal development permit. This permit is issued after a duly held public hearing before the San Diego Coast Regional Commission and after the Regional Commission found that the proposed development is in conformity with the provisions of the California Coastal Act of 1976 including the following:

1. That the development is in conformity with Chapter 3 of the California Coastal Act of 1976 (commencing with Public Resources Code, Section 30200).

2. That the permitted development will not prejudice the ability of any affected local government to prepare a local coastal program that is in conformity with Chapter 3 of the California Coastal Act of 1976.

3. That if the development is located between the nearest public road and the sea or shoreline of any body of water located within the coastal zone, that the development is in conformity with the public access and public recreation policies of Chapter 3 of the California Coastal Act of 1976 (Public Resources Code, Sections 30210 - 30224).

4. That there are no feasible alternatives or feasible mitigation measures, as provided in the California Environmental Quality Act, available which would substantially lessen any significant adverse impact that the development as finally proposed may have on the environment.

This permit is limited to development described below and set forth in material on file with the Regional Commission and subject to the terms, conditions, and provisions hereinafter stated: As part of a planned residential development (PRD), the applicant

proposes to construct 5 individual homes with attached, 2-car DEVELOPMENT: garages, a swimming pool, sauna, and a tennis court. The homes would be split level-1 and 2 stories. Access to the homes and facilities would be from Inyaha Ln. 12 additional parking spaces would be provided for guest use. Approx. 1,000 cu. yds. of soil would be imported for project construction.

> Lot area Building coverage Paved-area coverage Landscape coverage Unimproved area Parking spaces Zoning General plan Height above average f

118,300 sq.	ft.
14,740 sq.	
14,400 sq.	
40,800 sq.	ft. (35%)
48,360 sq.	ft. (41%)
2 per home,	12 for guest
R-1-20	
low density	
finished gra	de - 22'

EXHIBIT NO. 10 APPLICATION NO.

\*\*SEE SPECIAL CONDITIONS\*\*

A-6-LJS-05-71 F6200 Development Permit

'Rev. 8/77)

CONTROL NO.: F6200

Development Permit; F 6200 Page 2 of 3

### B. TERMS AND CONDITIONS:

1. That the applicant agrees to adhere strictly to the current plans for the project as approved by the Regional Commission.

2. That the applicant agrees to notify the Regional Commission (or State Commission if there is no Regional Commission) of any changes in the project.

3. That the applicant will meet all the local code requirements and ordinances and obtain all necessary permits from State and Federal Agencies.

4. That the applicant agrees to conform to the permit rules and regulations of the California Coastal Commission.

5. That the applicant agrees that the Commission staff may make site inspections of the project during construction and upon completion.

### SPECIAL CONDITIONS:

1. That no development occur to the west or canyonside of the 72.50 elevation line as indicated on the attached plot plan. This would prevent any filling or supportive structures which may create or contribute significantly to erosion or geologic instability of the site.

2. That the development be graded and designed so that drainage into Sumner Canyon is not significantly increased over that of natural runoff.

3. No construction shall commence in reliance upon this permit until a detailed landscape plan indicating the type, size, extent, and location of plant materials, and other landscape features has been submitted to, reviewed, and determined adequate in writing by the Executive Director. Drought-tolerant plant materials shall be utilized to the maximum extent feasible. Landscaping used throughout the development should consist of lowgrowing vegetation to preserve views through the property of the ocean. Use of low-growing vegetation is especially important along Inyaha Ln. and in association with the residences of Unit A.

4. That any fence constructed around the proposed tennis court be of such height and composition as to not obstruct any view of the ocean from La Jolla Shores Dr.

Terms and conditions are to run with the land. These terms and conditions shall be perpetuated, and it is the intention of the parties to bind all future owners and possessors of the subject property to said terms and conditions. Development Permit; F 6200 Page 3 of 3

### C. STANDARD PROVISIONS:

1. <u>STRICT COMPLIANCE</u>: Permittee is under obligation to conform strictly to permit under penalties established by California Coastal Act of 1976.

2. <u>TIMELY DEVELOPMENT AND COMPLETION</u>: Permittee shall commence development within one year following final approval of the project by the San Diego Coast Regional Commission. Construction shall be pursued in a diligent manner and completed within a reasonable period of time.

3. <u>REQUEST FOR EXTENSIONS</u>: Permittee may request an extension of time for the commencement of construction provided the request is applied for prior to expiration of the permit.

4. <u>ASSIGNABILITY OF PERMIT</u>: This permit is not assignable unless the permittee's obligations under the permit are assumed by assignee in writing within one year and a copy of the required assumption agreement delivered to the Regional Commission or State Commission if there is no Regional Commission.

5. <u>APPEAL</u> - Unless appealed to the State Commission within ten (10) working days following final action by the San Diego Coast Regional Commission, all terms and conditions shall be final.

6. <u>DISCLAIMER</u>: The permit is in no way intended to effect the rights and obligations heretofore existing under private agreements nor to effect the existing regulations of other public bodies.

7. <u>PERMITTEE TO RETURN COPY</u>: This permit shall not be valid unless within ten (10) working days permittee returns a signed copy acknowledging contents to San Diego Coast Regional Commission.

If you have any questions on this permit, please contact the staff of the Regional Commissic

Very truly yours,

ruce D. Naw

Bruce H. Warren Executive Director

### \*\*\*\*\*

Directions to Permittee: Permittee is to execute below and return one copy of this permit to the San Diego Coast Regional Commission.

I have read and understand the terms, conditions, limitations, and provisions of this permit and agree to abide by them.

Control No.: \_ F6200

Signature of Permittee

. . STATE OF CALIFORNIA-CALIFORNIA COASTAL COMMISSION

SAN DIEGO COAST REGIONAL COMMISSION 6154 MISSION GORGE ROAD, SUITE 220 SAN DIEGO, CALIFORNIA 92120-TEL. (714) 280-6992



ROBERT C. FRAZEE Chairman

VIRGINIA BRIDGE Vice Chairman

JEFFERY D. FRAUTSCHY Representative to the California Coastal Commission

BRUCE H. WARREN Executive Director

NOTICE IS HEREBY GIVEN that the Executive Director of the San Diego Coast Regional Commission has found the following amendment to a previously approved development permit to be a non-material change and is prepared to issue an administrative amendment to the permit to allow such change.

NOTICE OF DETERMINATION OF NON-MATERIALITY

OF AMENDMENT TO DEVELOPMENT PERMIT F6200

ORIGINAL PROJECT DESCRIPTION: As part of a planned residential development (PRD), the applicant proposes to construct 5 individual homes with attached, 2-car garages, a swimming pool, sauna, and a tennis court. The homes would be split level-1 and 2 stories. Access to the homes and facilities would be from Inyaha In. 12 additional parking spaces would be provided for guest use. Approx. 1,000 cu. yds. of soil would be imported for project construction. A previous amendment to eliminate lighting of the tennis court has been approved.

PROJECT LOCATION: Northwest corner of La Jolla Shores Dr. and Inyaha Ln., La Jolla, CA. (APN 344-010-09)

PROPOSED AMENDMENT: The applicant proposes to reduce the number of residences from five to four. The amended project would result in more landscaped open space and less building coverage. All the special conditions attached to the original approval remain in force.

APPLICANT: Facilities Development Co. ORIGINAL APPROVAL: November 4, 1977 1744 - 6th Avenue San Diego, CA. 92101


If the San Diego Coast Regional Commission has not received any written objections to the granting of such amendment within 10 working days following the date of this notice, the Executive Director shall issue the administrative amendment.

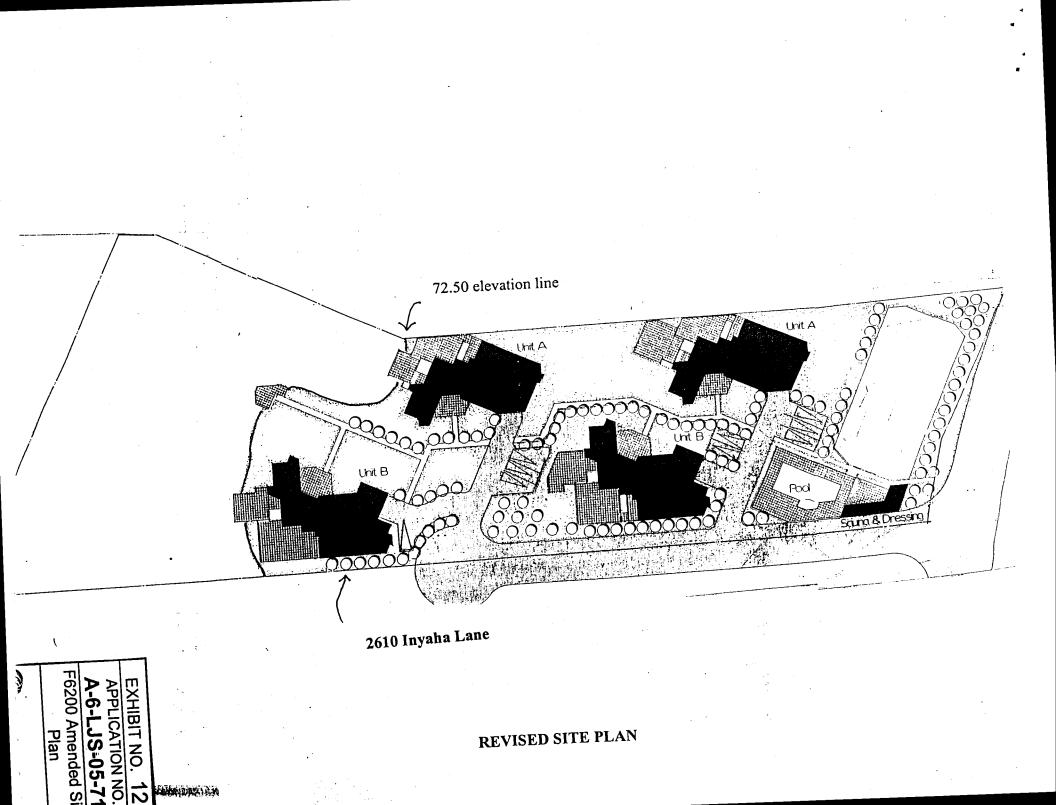
If objections are received, the matter shall be referred to the Regional Commission for its determination of materiality, following notification of the applicant and any objectors.

Very truly yours,

Bruce H. Warren Executive Director Charles Damm By

Date of this Notice: March 8, 1978





October 6, 2005

Dear Coastal Commission Chair Meg Caldwell,

A protected California coast is a legacy that we can pass along to future generations. It is also well documented as fuel for our state's great economic engine, bringing in billions of dollars every year through coastal tourism. It is essential therefore, that California's coastal protection laws be enforced to ensure protection of our threatened beaches, bluffs and coastal views. We can not allow illegal development to be permitted simply because the work was completed before the development was noticed.


I am writing to urge you to deny Fargo: Appeal No. A-6-05-71. In this case, the property owner is near completion on the grading of a steep and delicate coastal bluff to build a personal waterslide, pool and spa. The City of San Diego, in exempting this development, was clearly in violation of the Local Coastal Plan, as the development damages the delicate bluffs and important habitat. We must be careful to not look the other way simply because the damage has already been done.

The precedent that could be set by approving this development is quite staggering. If the property owner is given the green light in this case, it sets in place a situation where developers could simply ignore our coastal protection laws, secure in the knowledge that if they are caught in the act, there will be no penalty and no ability for the coast to be protected.

Please deny Fargo: Appeal No. A-6-05-71 and protect the Commission's ability to adequately protect our coast in years to come. At the very least, there should be imposed a stiff mitigation fee.

Sincerely,

June Swan POB 181 Corte Madera CA 94976



## Lee McEachern

From: Deborah Lee

Sent: Monday, October 24, 2005 11:58 AM

To: Lee McEachern; Laurinda Owens

Subject: FW: Appeal No. A-6-05-71

fyi; please print off and incorporate into file-- Thanks, Deborah
----Original Message----From: Meg Caldwell [mailto:megc@stanford.edu]
Sent: Tuesday, October 11, 2005 11:28 AM
To: dlee@coastal.ca.gov
Subject: Fwd: Appeal No. A-6-05-71

X-Sieve: CMU Sieve 2.2 From: DSEbright@aol.com Date: Tue, 11 Oct 2005 12:51:44 EDT Subject: Appeal No. A-6-05-71 To: megcoastal@law.stanford.edu X-Mailer: 9.0 for Windows sub 5040 X-Spam-Flag: NO X-MIMETrack: Itemize by SMTP Server on lawmail1/stanford(Release 5.0.12 |February 13, 2003) at 10/11/2005 09:51:48 AM,

Serialize by Router on lawmail1/stanford(Release 5.0.12 |February 13, 2003) at 10/11/2005 09:51:49 AM,

Serialize complete at 10/11/2005 09:51:49 AM

Dear Coastal Commission Chair Meg Caldwell,

I want to protect the California coast for my granddaughter, Lola. She is fourth generation Californian who has lived close to the coast. Our family has always valued the wonders of the California coast. Lately, I have learned that it is well documented that our coast is fuel for our state's great economic engine, bringing in billions of dollars every year through coastal tourism. It is essential that California's coastal protection laws be enforced to ensure protection of our threatened beaches, bluffs and coastal views. We can not allow illegal development to be permitted simply because the work was completed before the development was noticed.

I am writing to urge you to deny Fargo: Appeal No. A-6-05-71. In this case, the property owner is near completion on the grading of a steep and delicate coastal bluff to build a personal water-slide, pool and spa. The City of San Diego, in exempting this development, was clearly in violation of the Local Coastal Plan, as the development damages the delicate bluffs and important habitat. We must be careful to not look the other way simply because the damage has already been done.

The precedent that could be set by approving this development is quite staggering. If the property owner is given the green light in this case, it sets in place a situation where developers could simply ignore our coastal protection laws, secure in the knowledge that if

they are caught in the act, there will be no penalty and no ability for the coast to be protected. This is too important for Lola's chance to enjoy California's coast.

Please deny Fargo: Appeal No. A-6-05-71 and protect the Commission's ability to adequately protect our coast in years to come. For coastal protection now and in Lola's future!

In earnest, Marsha Taylor 3616 Lurline Way Santa Rosa, CA 95405

Meg Caldwell, J.D. Senior Lecturer and Director, Environmental and Natural Resources Law and Policy Program Stanford Law School 559 Nathan Abbott Way, Room 243 Stanford, CA 94305-8610 phone: 650/723-4057 fax: 650/725-2190 http://casestudies.stanford.edu/ http://naturalresourceslaw.stanford.edu 0;

OCT-11-05 9:48AM;

Oct. 08 2005 10:40AM P2

PAGE 2/2

ROM LINMAN MASTERS

FAX ND. :858-453-1445



CALIFORNIA COASTAL COMMISSION SAN DIEGO COAST DISTRICT

2604 Ellentown Road La Jolla, California 92037-1147 8 October 2005

Mr. Peter Douglas Executive Director California Coastal Commission 45 Fremont Street, Suite 2000 San Francisco, CA 94105-2219

## RE: A-6-LJS-05-071

Dear Mr. Douglas:

We and our neighbors in SEA are very disappointed with the postponement of the Fargo hearing 12 October 2005 (Wed 8d). Given the Staff report and recommendation of denial, only one thing will be accomplished by delay: it will allow Fargo to complete his pool on the steep hillside under the excuse of stabilizing the slope. We are concerned that the farther along the construction gets, the more limited the options will be for project denial or remediation.

This appeal also has broader implications for the business-as-usual permitting that goes on at the San Diego Planning Department. Stringent environmental protections only seem to apply for new development under a CDP. Redevelopment on the same steep hillside (natural viewshed, coastal canyon, endangered species habitat) is not required to abide by any conditions. This arbitrary and capricious enforcement of environmental protections is business-as-usual at the City and circumvents both the Coastal Act and the LCP.

We are requesting that the CCC cease and desist order be reinstated until a de novo hearing has been held. Loose soil should be removed or covered by heavy-duty tarp. The vertical cuts into the Lindavista formation, while extreme, are not unstable due to the hardness and impermeability of that stratum. This approach is reasonable but reversible until the permitting can be resolved. Allowing the pouring of pool walls and floors will be an irreversible step.

Sincerely,

Inman

Patricia M. Masters

Cc: Scripps Estates Associates Board of Directors Isabelle Kay, Manager of Scripps Coastal Reserve John and Yvonne Hildebrand Walter and Judy Munk Mel and Linda Simon

# Fred Noel Spiess 9450 La Jolla Shores Drive, La Jolla, CA 92037-1137 Phone 858-453-0373, E-mail fspiess@ucsd.edu October 6, 2005

California Coastal Commission San Diego Area 7575 Metropolitan Drive, Suite 103 San Diego CA 92108-4421

DECEIVE Re: WED 8D OCT 0 7 2005 Appeal A-6-LJS-05-071 CALIFORNIA COASTAL COMMISSION SAN DIEGO COAST DISTRICT

Dear Commissioners:

This letter is to register my opposition to the permit requested in item WED 8D scheduled for hearing on October 12, 2005. I am a 50-year member of Scripps Estates Associates (SEA), living in my home near Sumner Canyon. A major part of the Canyon was set aside as a preserve by SEA at its inception and was subsequently allied with the University of California Natural Reserve System holdings to gather together a complete eco-system unique to this area. The proposed development puts the entire canyon at risk as was noted in the 1977 development agreement which stipulated no grading or structures on the steep slope at the canyon head.

Granting this permit would contravene the values the Coastal Commission was established to protect.

Sincerely,

Professor of Oceanography, Emeritus Scripps Institution of Oceanography, UCSD



Ellen Revelle 7348 Visla del Mar La Jolla, CA 92037

CALIFORNIA COASTAL COMMISSION SAN DIEGO COAST DISTRICT

October 6, 2005

California Coastal Commission, San Diego Area,7575 Metropolitan Drive, Suie 103, San Diego, CA 92108-4421 Re: appeal A-6-LJS-05-07/ Dear Commissioners,

By means of this letter, I wish to register my strong opposition to the permit requested in item WED 8D scheduled to be heard on October 12, 2005. I am a non-resident, but property-owning, and very concerned member of Scripps Estates Associates (SEA) for 50 years.

SEA's portion of Sumner Canyon was set aside as a preserve by the far-seeing developers of SEA, and was later allied with the University of California Natural Reserve System holdings, in order to gather together a complete eco-system, unique to this area. The proposed development puts the entire canyon at risk, as was noted in the 1977 development agreement. This stipulated no grading or structures on the steep **e**lope at the canyon head.

Over the years, SEA has on several occasions requested cooperation of Mr. Fargo with regard to protecting the natural values of the canyon, so he is fully aware that SEA protects and preserves the natural areas of the canyon. In spite of this, Mr. Fargo neither notified nor consulted with SEA about the present project until his grading was stopped by CCC Executive Director on appeal from Pat Masters and Doug Inman.

Strangely, the City requires stringent environmental protections for new development, but not for redevelop-

ment, which does seem an unequal application of the local Coastal ACT. Under the Coastal Act and La Jolla's local Coastal program (standard for review), no accessory structures such as pools and spas are permitted on steep hillsides.

Granting this permit for the building of several swimming pools on the steep slopes of Sumner Canyon totally negates the values of the Coastal Commission, and I urge, again, that the permit to Mr. Fargo not be granted.

Sincerely,

Ellen C. Revella

Ellen C. Revelle

# 2655 Ellentown Road La Jolla, CA 92037-1147

6 October 2005

California Coastal Commission San Diego Area 7575 Metropolitan Drive, Suite 103 San Diego, CA 92108-4421

## Dear Commissioners:

I am writing in connection with item WED 8D, which is scheduled for hearing on 12 October 2005; it concerns swimming pools on property of Victor Fargo. The appeal number is A-6-LJS-05-071. I am opposed to this project.

I have been a member of Scripps Estates Associates since 1953 and have lived in my house there since 1954. I know that, when Colony Five was developed, that organization forbade grading or structures on the steep slopes of the canyon. The present plan does severe damage to that slope, and it should not be allowed.

Scripps Estates Associates has protected Sumner Canyon since the subdivision began in 1952 and has placed its portion into a protected reserve with the University of California Natural Reserve System. Runoff or landslide from Fargo's property could jeopardize this pristine canyon.

It is my understanding that the present project bears no relation to the original request for permission to build a swimming pool on the flat area of the lot.

Sincerely,

Betty M. Shor

Betty N. Shor

# Charles H. Redfern, MD & Khanh P. Tran, MD 2525 Ellentown Road La Jolla, CA 92037



October 6, 2005

CALIFORNIA COASTAL COMMISSION SAN DIEGO COAST DISTRICT

OCT 0 6 2005

California Coastal Commission San Diego Area 7575 Metropolitan Drive #103 San Diego CA 92108

Re: October 12<sup>th</sup>, 2005 WED 8D A-6-LJS-05-071

**Dear Commissioners:** 

This letter is to register our opposition to the permit requested (Fargo) in item WED 8D.

We are homeowners in the adjacent neighborhood and members of Scripps Estates Associates. We walk through Sumner Canyon or view it several times a day. This canyon is a natural preserve allied with the University of California Natural Reserve System. This canyon connects directly to Black's Beach and the Pacific Ocean.

The above mentioned project includes grading into the canyon and is directly impinging on the nature preserve.

Granting this permit would contravene the values the Coastal Commission was established to protect.

Sincerely,

Charles H. Redfern, MD

Khanh P. Tran, MD

8185055315

California Coastal Commission San Diego Area 7575 Metropolitan Drive, Suite 103 San Diego, Ca. 92108-4421

OCT. 6,2005

Re: Appeal A-6-LJS-05-071

Dear Commissioners,

This letter is to register our vehement opposition to the permit requested in item WED 8D scheduled for hearing on October 12, 2005. We are long-time homeowners in Scripps Estates Associates. Our home is located on Inyaha Lane, close to the Fargo residence and Summer Canyon. Our portion of the Canyon was set aside as a preserve by SEA at its inception and was subsequently allied with the University of California Natural Reserve System holdings to gather together a complete eco-system unique to this area. The proposed development puts the entire canyon at risk as was noted in the 1977 development agreement, which stipulated NO GRADING or STRUCTURES on the steep slope at the canyon head.

Granting this permit would seriously contravene the values the Coastal Commission was established to protect.

Very sincerely yours,

atel A. BI tonostas

Elizabeth Bittmann Santonastaso

SEA Lot # 4 2641 Inyaha Lane La Jolla, Ca. 92037 (818-591-1658)

#### UNIVERSITY OF CALIFORNIA, SAN DIEGO

BERKELEY · DAVIS · IRVINE · LOS ANGELES · MERCED · RIVERSIDE · SAN DIEGO · SAN FRANCISCO



OCT 1 2 2005

CALIFORNIA COASTAL COMMISSION SAN DIEGO COAST DISTRICT SANTA BARBARA • SANTA CRUZ

LA JOLLA, CALIFORNIA 92093-0225

CECIL H. AND IDA M. GREEN INSTITUTE OF GEOPHYSICS AND PLANETARY PHYSICS SCRIPPS INSTITUTION OF OCEANOGRAPHY (0225)

07 October 2005

California Coastal Commission San Diego Area 7575 Metropolitan Drive, Suite 103 San Diego CA 92108-4421

Re Appeal A-6-LJS-05-071

Dear Commissioners:

This letter is to register our opposition to the permit requested in item WED 8D scheduled for hearing on October 12, 2005. We are founding members of Scripps Estates Associates (SEA), living in our home abutting Sumner Canyon. Our portion of the Canyon was set aside as a preserve by SEA at its inception and was subsequently allied with the University of California Natural Reserve System holdings to gather together a complete eco-system unique to this area. The proposed development puts the entire canyon at risk as was noted in the 1977 development agreement which stipulated no grading or structures on the steep slope at the canyon head.

Granting this permit would contravene the values the Coastal Commission was established to protect.

Sincerely,

1251- Munk

Julith Munk

Walter Munk Judith Munk Secretary of the Navy Chair in Oceanography Scripps Institution of Oceanography, UCSD

As a teacher in South Central LA, I know too well the disparities that economics produce. My favorite day each year is when we take the graduating eighth graders to a public beach in Los Angeles. Many of my students, despite growing up only 12 miles from the coast, have never spent a day at the beach. Seeing the excitement on their faces and watching them enjoy the ocean and coast is always deeply fulfilling for me.

Most of all, I believe that Carver's Eighth Grade Beach Day shows them what they have in California - the natural beauty that is theirs, as citizens, to enjoy. When wealthy landowners take away access to our coast - whether by destroying it (as in this case) or by blocking access to it, they rob less fortunate Californians of the ability to enjoy our coast.

A protected California coast is a legacy that we can pass along to future generations of wealthy and poor citizens. It is also well documented as fuel for our state's great economic engine, bringing in billions of dollars every year through coastal tourism. It is essential therefore, that California's coastal protection laws be enforced to ensure protection of our threatened beaches, bluffs and coastal views. We can not allow illegal development to be permitted simply because the work was completed before the development was noticed.

I am writing to urge you to deny Fargo: Appeal No A-6-05-71. In this case, the property owner is near completion on the grading of a steep and delicate coastal bluff to build a personal water-slide, pool and spa. The City of San Diego, in exempting this development, was clearly in violation of the Local Coastal Plan, as the development damages the delicate bluffs and important habitat. We must be careful to not look the other way simply because the damage has already been done.

The precedent that could be set by approving this development is quite staggering. If the property owner is given the green light in this case, it sets in place a situation where developers could simply ignore our coastal protection laws, secure in the knowledge that if they are caught in the act, there will be no penalty and no ability for the coast to be protected. Money should not be able to buy complicity from the state by default, because landowners know the state cannot afford to fight them.

Please deny Fargo: Appeal No. A-6-05-71. You will not only be protecting California's coast for years to come, you will be ensuring the ability of all citizens to enjoy our natural assets, and most importantly...you will be showing that California's coast cannot be purchased, it belongs to everyone. My students, and I, would thank you.

Sincerely,

Ingrid Gaines 5.52 Ebbtide Circle Port Hueneme, CA 93041

My name is Sara Dinges and I am a 4<sup>th</sup> grade teacher in Oxnard, California. I am writing to express my concern over the future of California's coast. A protected California coast is a legacy that we can pass along to future generations. It is also well documented as fuel for our state's great economic engine, bringing in billions of dollars every year through coastal tourism. It is essential therefore, that California's coastal protection laws be enforced to ensure protection of our threatened beaches, bluffs and coastal views. We can not allow illegal development to be permitted simply because the work was completed before the development was noticed.

I am writing to urge you to deny Fargo: Appeal No. A-6-05-71. In this case, the property owner is near completion on the grading of a steep and delicate coastal bluff to build a personal water-slide, pool and spa. The City of San Diego, in exempting this development, was clearly in violation of the Local Coastal Plan, as the development damages the delicate bluffs and important habitat. We must be careful to not look the other way simply because the damage has already been done.

The precedent that could be set by approving this development is quite staggering. If the property owner is given the green light in this case, it sets in place a situation where developers could simply ignore our coastal protection laws, secure in the knowledge that if they are caught in the act, there will be no penalty and no ability for the coast to be protected.

I teach my students to follow rules so that they can grow up to have a bright future. I am asking you to make sure that California's laws be followed so that our children have a beautiful coast. Please deny Fargo: Appeal No. A-6-05-71 and protect the Commission's ability to adequately protect our coast in years to come.

Sincerely

Sara Dinges 309 Smugglers Cove Camarillo, CA 93012 Dear Coast Commission Chair Meg Caldwell, Pleae DENY Fargo Appeal #A - 6 - 05 - 71 and protect California Coastal Commission ability to preserve our fragile coast for years to come. Sincerely, Jill Denton and Caroline Hall, 1724 13th St.,Los Osos, CA 93412

## Ms. Megan Caldwell California Coastal Commission

Dear Ms. Caldwell. Thank you for your time serving the people of California and the world. Like so many Cali8fornianas I moved here from other parts and now love my community of 22 years. I first dreamed of a home on the beach but have loved life on the coast so much I now appreciate that I can go to the beach in Santa Cruz and Monterey and enjoy it becasue that has been left to the people. It is really quite simple, worldwide California IS the beach and we owe ot to the people to keep it that way and that includes protecting bluffs adjacent to the Scripps Canyon Nature Preserve. Please vote to stop the permitting of illegal grading and development so audaciously and daringly done.

I am a High School Science teacher and as one who musht kindly enforce rules all day with my students it just is the case that one must enforce rules to set precedents and that one fails to enforce rules others notice and you get a lot of problems. You odn't discipline ti change the violators behavior you discipline to kep the abiding folks abiding the rules.

The perosn who continued with their arrogant, destructive, mendacious and insensitivie grading and building on the coast shall not be allowed to thumb their nose at you the people and the commission. Please stop it with my full support. Thank you very much for your work Ms. Caldwell.

Stephen Gruman Monterey, CA 93940

After-the-fact Coastal Development Permits for activities which would otherwise not be permitted are, in themselves, an inducement to further unpermitted activity.

Please deny Fargo: Appeal No. A-6-05-71 and protect the Commission's

ability to adequately protect our coast in years to come.

Sincerely

Mike Ferreira

419 St. Joseph Avenue

Half Moon Bay, Ca 94019

Dear Chair Meg Caldwell,

I am writing you today to ask you to enforce the California Costal Protection Laws that already exist!!! We want our Beaches, Wetlands & beautiful Coastline to be there for generations to come.

I work at The Aquarium Of The Pacific in Long Beach and we are working hard to Educate everyone about our Environment, how to Recycle and how to respect The Earth.

Don't allow this precedent to be set. It could be so devastating!!! Please "MAKE A STAND ON THIS ISSUE."

You are there to fight our battles – Please step up to the plate. Get INTO ACTION: Deny Fargo:

Appeal No. A-6-05-71 and protect the Commission's ability to adequately protect our coast in years to come.

Sincerely,

Mrs. Carol Adams

Education Department

416 Orlena Avenue

Long Beach, California 90814

October 8, 2005

# Dear Coastal Commission Chair Meg Caldwell,

I love living in San Diego. One thing that makes it special is our beautiful coastline and beaches. We need to be diligent in protecting them;I am glad we have the California Coastal Commission. Your job is to enforce the coastal protection laws to ensure we will have these natural landscapes for everyone to enjoy. I am writing you to urge you to deny Fargo: Appeal No. A-6-05-71.

Actually I am dismayed and disappointed that my own City Council approved the grading of this coastal bluff and that the property owner thought he had the right to destroy it. We must not set a precedent by approving this development.

Thank you,

Marjory Clyne 4969 Paguera Ct San Diego, Ca 92124

A protected California coast is a legacy that we can pass along to future generations. It is essential that California's coastal protection laws be enforced.

I am writing to urge you:

1. Remove the vehicles from Critical Habitat (Snowy Plovers and Steelhead Trout)at the mouth of Arroyo Grande Creek

2. Deny Fargo: Appeal No. A-6-05-71. The City of San Diego, in exempting this development, was clearly in violation of the Local Coastal Plan. The precedent that could be set by approving this development is staggering. Sincerely

William Denneen, Biologist, 1040 Cielo Lane, Nipomo, CA., 93444 805-929-3647

Please deny Fargo: Appeal No. A-6-05-71. I understand that this property was illegally graded despite a stop work order from the Coastal Commission.

Illegal development should never be approved on a do-the-damage-firstand- apologize-later basis. Instead, stiff penalties and mitigation for damage to habitat should be required in cases like these.

Sincerely,

Barbara Sattler 1904 Avenida Aprenda Rancho Palos Verdes, CA 90275

As a Californian, and as a former resident of La Jolla, I am deeply concerned about the possibility that the Commission might approve Fargo: Appeal No. A-6-05-71. I urge you to deny this appeal--both to protect the nearby natural areas, and to make clear to all that the Commission will not retroactively accept unpermitted activity in the Coastal Zone.

Please deny Fargo: Appeal No. A-6-05-71 and protect the Commission's ability to adequately protect our coast in years to come.

Sincerely,

Donald Forman 2039 Grant St. #1 Berkeley, CA 94703

The California Coast is a resource we hold in trust for future generations, and an essential component of our state's economy as well as our quality of life. As a Santa Cruz resident, one of the reasons I struggle every day with the economics of living here is knowing that less than an hour's drive away is a near pristine coastline of breathtaking natural beauty, and places where "wild things" live and thrive on their own terms. Our beaches, bluffs and coastal views have a value separate and apart from any commercial calculation.

The planning and environmental protection laws and regulations that the Coastal Commission is responsible for enforcing are what make this possible. Rewarding abusive behavior simply because the damage has already been done is a betrayal of the core responsibilities that the Coastal Commission was created to carry out.

I am writing to urge you to deny Fargo: Appeal No. A-6-05-71. In this case, the property owner is near completion on the grading of a steep and delicate coastal bluff to build a personal waterslide, pool and spa. The City of San Diego, in exempting this development, was clearly in violation of the Local Coastal Plan, as the development damages the delicate bluffs and important habitat. We must be careful to not look the other way simply because the damage has already been done.

The precedent that could be set by approving this development is extremely dangerous. Giving the property owner the green light in this case could very well precipitate similar actions by other property owners, developers and speculators, who would act in expectation of a similar judgement... the potential for reward (huge, as you well know) might very well justify, in their minds, any risks involved (these folks are capitalists, and used to calculating risk/reward ratios).

Please deny Fargo: Appeal No. A-6-05-71 and ensure that the Commission's ability to adequately protect our coast in years to come is not undermined.

Sincerely,

Thomas Leavitt

name

P.O. Box 7095

street address

Santa Cruz, CA 95062

city, state, zip code

831-295-3917 thomas@thomasleavitt.org

I urge you to deny Fargo: Appeal No. A-6-05-71. To do otherwise would effectively reward unlawful development in violation of Costal Commission rules. The fact that the damage has been done is no reason to aprove it after the fact. Landowners must be made aware that they violate costal Commission rules at their own peril. Our coast is too precious a resource to squander.

Tom Hazelleaf 4656 Fir Avenue Seal Beach, CA 90740

562.430.6237

Please set a precedent to stop the near-completed illegal project near Scripps La Jolla, and make that violator pay for his damage and remediate our coast. Thank you.

Valerie Sanfilippo, SEIU, Sierra, MoveOn, Save 3246 Ashford, San Diego CA 92111, 858-715-1849

# Victor Carmichael

5005 Palmetto Ave., Pacifica, California 94044

October 8, 2005

Dear Coastal Commission Chair Meg Caldwell,

I understand there is a case before the Coastal Commission, Appeal Number A-6-05-71, involving a property owner who "jumped the gun" and proceeded to illegally grade a steep coastal bluff on his property without proper permits.

This is obviously an important precedent setting case. Please do not reward and encourage this high-handed, arrogant and unlawful behavior by allowing this project to go forward. If wealthy, environmentally insensitive property owners along the coast (and there are many of them) get the idea that they can skirt coastal protections by acts of fiat accompli, it will become standard operating procedure. The whole CEQA process will be undermined.

This development was clearly in violation of the Local Coastal Plan as the development damages the delicate bluffs and important coastal plant habitat. The City of San Diego was wrong to grant an exemption. Please do not compound the error by letting the property owner get by with this blatant disregard for coastal protections.

I urge you to deny Fargo: Appeal No. A-6-05-71.

Sincerely,

Victor Carmichael

# Dear Chair Caldwell:

I encourage you to not allow the La Jolla developer to receive an after the fact permit after destroying a natural sea bluff. Without a clear message that this kind of action cannot be tolerated it will happen over and over. I live in Malibu and can see the developers subverting the planning process. The City of Malibu will not enforce the LIP and only your actions can save the coast.

John Mazza 6613 Zumirez Dr. Malibu,CA 90265

It is essential that California's coastal pretection laws be enforced to ensure protection of our threatened beaches, bluffs and coastal views. I urge you to deny Fargo: Appeal No. A-6-05-71. The owner is nearly completed the grading of a steep coastal bluff in order to build his own water-slide, pool and spa.

The City of San Diego was clearly violating its Local Coastal Plan in exempting this development. If this is allowed, it created an example where developers can simply ignore our coastal laws.

So. please deny Fargo: Appeal No. A-6-05-71 to protect the Commission's ability to protect our coast.

Sincerely.

Jack Schoop 82 Gann Way Novato, CA 94949

A protected California coast is a legacy that we MUST pass along to our future generations. It is important, therefore, that California's coastal protection laws be strictly enforced. We cannot allow illegal development to be allowed simply because the work was completed or wrongfully done before the development was properly permitted. This has been allowed to happen in many places along our beautiful coastline. We here in Bodega Bay, Sonoma County, know full well what environmental damage can take place when a developer damages a sensitive wetland area that has protected our bay for decades. We as Californians cannot afford to let this happen because the damage has already been done.

Projects such as the Scripps Canyon Natural Preserve in La Jolla must be denied. Developers must be held accountable for their wrongful actions and should not be given permission for their projects when coastal laws are broken. This is unacceptable to all of us who love and want to protect our beautiful coast.

We are in complete agreement with the Sierra Club and other environmental agencies that the Coastal Commission needs to be fully funded in order to be able to enforce coastal regulations. We are willing to do whatever is necessary to help in any way we can to see that full funding is achieved.

Thank you.

Margaret Briare Bodega Bay Concerned Citizens

I am writing to urge you to deny Fargo: Appeal No. A-6-05-71. The property owner is has nearly completed the grading of a steep and delicate coastal bluff to build a personal water-slide, pool and spa. The City of San Diego, in exempting this development, was clearly in violation of the Local Coastal Plan, as the development damages the delicate bluffs and important habitat. Illegal development should not be permitted solely because work was completed before the illegal development was noticed and much damage already done.

It is of utmost importance that California's coastal protection laws be enforced - ensuring protection of our threatened beaches, bluffs and coastal views for us today and future generations. When these are gone, they are gone forever.

The negative consequences of setting a precedent of approving this illegal development is immeasurable. More developers would ignore the laws and do as they please secure in the knowledge that if they are caught in the act, there will be no penalty and no ability for the coast to be protected.

Please deny Fargo: Appeal No. A-6-05-71 and protect the Commission's ability to adequately protect our coast in years to come.

Sincerely,

Marjorie C. Emerson 327 Olive Street Oak View, CA 93022

#### Meg Caldwell Chair, California Coastal Commission

#### Dear Ms. Caldwell,

I understand that a private individual has proceeded with a significant development on a coastal hillside in San Diego, despite warnings that it was not approved by the Coastal Commission. This sort of behavior is not uncommon. Here in Marin County we have had property owners build without approval, knowing that once a project is done, it will typically be approved after the fact. Only recently have the local entities started actually refusing to approve objectionable projects that were completed without proper approval.

I have always been very frustrated by this system. It seems to reward folks who knowingly disregard the laws that most of us agree to live by.

In the matter of Fargo: Appeal No A-6-05-71, it appears that real damage may have been done to our coast. A private landowner started and completed a project even after he was made aware that the Coastal Commission had not approved it and might object to it. Private landowners do not have free rein to thumb their nose at the public interest. I hope that the Commission will live up to the spirit of our coastal protection, and not approve this project just because it has been nearly completed. If the zoning and use laws are to mean anything, they must be enforced when disregarded. It may not save this one hillside, but the action may eventually save a coastal area in the future, if scofflaws begin to see that the rules will actually be enforced equably for all.

Sincerely,

Oliver Osborn oso12345@comcast.net

As a Thousand Oaks Planning Commissioner (Ventura County), I have seen projects that are what many of us consider "over the top" in their careless disregard for our environment at the hands of those who value their selfish, property-owning "freedom" over a common sense approach to do no harm to the land we'll leave to future generations.

The Sierra Club has informed me that a recent case in La Jolla has destroyed a coastal area that should have been afforded protection through the Coastal Commission. I too believe that a protected California coast is a legacy that we must pass along to future generations. It is also well documented as fuel for our state's great economic engine, bringing in billions of dollars every year through coastal tourism. It is essential therefore, that California's coastal protection laws be enforced to ensure protection of our threatened beaches, bluffs and coastal views. We can not allow illegal development to be permitted simply because the work was completed before the development was noticed.

I am writing to urge you to deny Fargo: Appeal No. A-6-05-71. In this case, the property owner is near completion on the grading of a steep and delicate coastal bluff to build a personal water-slide, pool and spa. The City of San Diego, in exempting this development, was clearly in violation of the Local Coastal Plan, as the development damages the delicate bluffs and important habitat. We must be careful to not look the other way simply because the damage has already been done.

The precedent that could be set by approving this development is quite staggering. If the property owner is given the green light in this case, it sets in place a situation where developers could simply ignore our coastal protection laws, secure in the knowledge that if they are caught in the act, there will be no penalty and no ability for the coast to be protected.

Please deny Fargo: Appeal No. A-6-05-71 and protect the Commission's ability to adequately protect our coast in years to come.

In addition, I believe that the Coastal Commission should take steps to fine such behavior and demand mitigation and restoration in whatever ways are possible.

Sincerely,

Janet M. Wall 1901 Tamarack Street Thousand Oaks, CA 91361-1841 walljanetm@msn.com Ms. Meg Caldwell Coastal Commission Chair

Dear Ms.Caldwell

I write to urge you and your fellow Coastal Commissioners to deny Fargo: Appeal No. A-6-05-71. In this case, the damage has already been done. The property owners have almost completed the grading of a steep, delicate coastal bluff. Their dire need, which caused them to attempt to avoid Coastal Commission review, was to build a personal waterslide, pool and spa.

The City of San Diego, in exempting this development, clearly acted in violation of the Local Coastal Plan, as the development damaged delicate bluffs and important habitat.

Clearly, if homeowners or developers, simply by commencing destructive development without a permit, can avoid the restraints of the Coastal Act, they will do so. Nor will monetary fines suffice. The super rich, will simply pay them, as a 'cost of doing business.'

Please deny Fargo: Appeal No. A-6-05-71 and require the restoration of the coastal bluff. By doing so, the Commission will establish a positive president that will protect the future of our coast.

Sincerely

John Dalessio 16 Via Las Encinas Carmel Valley, CA 93924 > Dear Coastal Commission Chair Meg Caldwell, > We know you care about the legacy of our California coast - a legacy > that we can pass along to future > generations. Our precious coast also brings in billions of dollars > every year through coastal tourism. > It is essential therefore, that California's coastal protection laws > be enforced to ensure > protection of our threatened beaches, bluffs and coastal views. We > can not allow illegal development > to be permitted simply because the work was completed before the > development was noticed. > > We are writing to urge you to deny Fargo: Appeal No. A-6-05-71. The > property owner is near > completion on the grading of a steep and delicate coastal bluff to > build a personal water-slide, pool > and spa. The City of San Diego, in exempting this development, was > clearly in violation of the Local > Coastal Plan, as the development damages the delicate bluffs and > important habitat. > Please be careful not to look the other way simply because the damage > has already been done. > > The precedent that could be set by approving this development would be > dreadful. > If the property owner is given the green light in this case, it sets > in place a situation where developers > could simply ignore coastal protection laws, knowing that if they are > caught in the act, there will be > no penalty and no ability for the coast to be protected. > Please deny Fargo: Appeal No. A-6-05-71 and uphold the Commission's > ability to protect our coast!

Sincerely, Ed and Liz Specht, 102 Nelson Avenue, Mill Valley, CA 94941

I am appalled at the flagrant action of the property owner concerning Fargo: Appeal No. A-6-05-71. If the city of San Diego has succembed to what ever pressure brought on them and allowed this abomination, then, please.....

Let the California Coastal Commission do its job of protecting the coast for all of us.....and the future......by stopping this very illegal development! It is hard for me to believe that one person's selfishness can rule over the continued perservation of part of the California Coast.

And please have the owner restore the natural habitat.

Thank you for the work you and the California Coastal Commission do......we all need your vital and strong actions!

best,

Lynne M. Simpson

175 26th Avenue Santa Cruz, CA 95062 thebeach@concentric.net

Please deny Fargo: Appeal No. A-6-05-71! Other developers and landowners must see that there is a cost to defying the law and destroying areas that are protected by the our coastal protection laws! If this appeal is not denied, we are encouraging developers to go ahead and start development wherever they feel they can get away with it unnoticed until too late.

A protected California coast is a legacy that we can pass along to future generations. It is also well documented as fuel for our state's great economic engine, bringing in billions of dollars every year through coastal tourism. It is essential therefore, that California's coastal protection laws be enforced to ensure protection of our threatened beaches, bluffs and coastal views. We can not allow illegal development to be permitted simply because the work was completed before the development was noticed.

In the case of Fargo: Appeal No. A-6-05-71 the property owner is near completion on the grading of a steep and delicate coastal bluff to build a personal water-slide, pool and spa. The City of San Diego, in exempting this development, was clearly in violation of the Local Coastal Plan, as the development damages the delicate bluffs and important habitat. We must be careful to not look the other was simply because the damage has already been done.

Please deny Fargo: Appeal No. A-6-05-71 and protect the Commission's ability to adequately protect our coast in years to come.

Sincerely

Frances Piper

122 E. Hillsdale Blvd. #230

Foster City, CA 94404

I write to ask you to deny Fargo: Appeal No. A-6-05-71. In this case, the property owner is near completion on the grading of a steep and delicate coastal bluff to build a personal water-slide, pool and spa.

The arrogance of the developer is outrageous and, if rewarded by your approval, will guarantee that your future decisions will be flouted at every opportunity.

The most severe consequences available to you should be applied: In addition to denying approval for this project, the developer and the city should be heavily fined for flouting the local coastal plan.

The City of San Diego, in exempting this development, was clearly in violation of the Local Coastal Plan, as the development damages the delicate bluffs and important habitat. We must be careful to not look the other way simply because the damage has already been done.

It is essential that California's coastal protection laws be enforced to ensure protection of our threatened beaches, bluffs and coastal views. We can not allow illegal development to be permitted simply because the work was completed before the development was noticed.

Please deny Fargo: Appeal No. A-6-05-71 and protect the Commission's ability to adequately protect our coast in years to come.

Sincerely

Gene Walker

269 Barbara Avenue Solana Beach, Ca 92075 Please respond immediately, so that people can not bull doze or destroy natural habitat, knowing the Coastal Commission will approve it, because the damage is already done. What does this say to the next person who wants to do the same? We really need public officials and politicians who have moral courage!!! HELEN HULL

h.hull@verizon.net

I've only lived in CA for the last two year, but it hasn't taken me long to fall in love with CA coast. I live in Redding and travel to the coast about 6 times a year. While this letter is political in nature, it is also deeply personal.

A protected California coast is a legacy that we can pass along to future generations. It is also well documented as fuel for our state's great economic engine, bringing in billions of dollars every year through

coastal tourism. It is essential therefore, that California's coastal protection laws be enforced to ensure protection of our threatened beaches, bluffs and coastal views. We can not allow illegal development to be permitted simply because the work was completed before the development was noticed.

I am writing to urge you to deny Fargo: Appeal No. A-6-05-71. In this case, the property owner is near completion on the grading of a steep and delicate coastal bluff to build a personal water-slide, pool and spa. The City of San Diego, in exempting this development, was clearly in violation of the Local Coastal Plan, as the development damages the delicate bluffs and important habitat. We must be careful to not look the other way simply because the damage has already been done.

The precedent that could be set by approving this development is quite staggering. If the property owner is given the green light in this case, it sets in place a situation where developers could simply ignore our coastal protection laws, secure in the knowledge that if they are caught in the act, there will be no penalty and no ability for the coast to be protected.

Please deny Fargo: Appeal No. A-6-05-71 and protect the Commission's ability to adequately protect our coast in years to come.

Sincerely William Holley Jr

371 South St #22

Redding CA 96001

> Dear Coastal Commission Chair Meg Caldwell, > A protected California coast is a legacy that we can > pass along to future > generations. It is also well documented as fuel for > our state's great > economic engine, bringing in billions of dollars > every year through > coastal tourism. It is essential therefore, that California's coastal > protection laws be enforced to ensure protection of > our threatened > beaches, bluffs and coastal views. We can not allow > illegal development > to be permitted simply because the work was . > completed before the > development was noticed. JUST SAY NO! NO BULLIES! > > I am writing to urge you to deny Fargo: Appeal No. > A-6-05-71. In this > case, the property owner is near completion on the > grading of a steep and > delicate coastal bluff to build a personal > water-slide, pool and spa. The > City of San Diego, in exempting this development, > was clearly in violation > of the Local Coastal Plan, as the development > damages the delicate bluffs > and important habitat. We must be careful to not > look the other way > simply because the damage has already been done. > The precedent that could be set by approving this > development is quite > staggering. If the property owner is given the > green light in this case, > it sets in place a situation where developers could > simply ignore our > coastal protection laws, secure in the knowledge > that if they are caught > in the act, there will be no penalty and no ability > for the coast to be > protected. > Please deny Fargo: Appeal No. A-6-05-71 and protect > the Commission's > ability to adequately protect our coast in years to > come. > > Sincerely Irina Gronborg 424 Dell Court > Solana Beach, CA 92075

I am outraged that a rich and powerful person was able to destroy rare habitat and a fragile bluff on our coast. I urge you to deny Fargo: Appeal No. A-6-05-71 and force the owner to restore the bluff.

A protected California coast is a legacy that we can pass along to future generations. It is also well documented as fuel for our state's great economic engine, bringing in billions of dollars every year through

coastal tourism. It is essential therefore, that California's coastal protection laws be enforced to ensure protection of our threatened beaches, bluffs and coastal views. We can not allow illegal development

to be permitted simply because the work was completed before the development was noticed.

In this case, the property owner is near completion on the grading of a steep and delicate coastal bluff to build a personal water-slide, pool and spa. The City of San Diego, in exempting this development, was clearly in violation of the Local Coastal Plan, as the development damages the delicate bluffs and important habitat. We must be careful to not look the other way simply because the damage has already been done. The City of San Diego and the owner should be fined enough to restore the bluff, and fund an investigation into how this project was approved. It sounds like there might be some bad apples in the planning department there. If this is treated with strength, it will discourage others to do the same.

The precedent that could be set by approving this development is quite staggering. If the property owner is given the green light in this case, it sets in place a situation where developers could simply ignore our coastal protection laws, secure in the knowledge that if they are caught in the act, there will be no penalty and no ability for the coast to be protected. He Must be required to restore the bluff.

Please deny Fargo: Appeal No. A-6-05-71 and protect the Commission's ability to adequately protect our coast in years to come.

Sincerely, Janet Lorraine, 2003 Burbank Av, Santa Rosa, CA 95407

When a person is being mugged or a bank is being robbed and a policeman comes on the scene and yells "halt" what happens if the criminal does not stop? The criminal is forced to stop, resisting arrest is added to the list of crimes, and the punishment is more severe. Similarly, illegal development cannot be permitted simply because the work was completed before the development was noticed.

I am writing to urge you to deny Fargo: Appeal No. A-6-05-71. In this case, the property owner is near completion on the grading of a steep and delicate coastal bluff to build a personal water-slide, pool and spa. The City of San Diego, in exempting this development, was clearly in violation of the Local Coastal Plan, as the development damages the delicate bluffs and important habitat. We must be careful to not look the other way simply because the damage has already been done.

The precedent that could be set by approving this development is quite staggering. If the property owner is given the green light in this case, it sets in place a situation where developers could simply ignore our coastal protection laws, secure in the knowledge that if they are caught in the act, there will be no penalty and no ability for the coast to be protected.

The coast is our bank, our legacy and the plunder needs to be replaced. A protected California coast is a legacy that we can pass along to future generations. It is also well documented as fuel for our state's great economic engine, bringing in billions of dollars every year through coastal tourism. It is essential therefore, that California's coastal protection laws be enforced to ensure protection of our threatened beaches, bluffs and coastal views. I only hope that the Commission gets the full funding it deserves in the future to avoid repeat of such trespasses of the public trust.

Please deny Fargo: Appeal No. A-6-05-71 and protect the Commission's ability to adequately protect our coast in years to come.

Sincerely Markin Whitman

\_\_\_\_\_9051 Mill Sta. Rd. \_\_\_\_\_Sebastopol, CA 95472

A protected California coast is a legacy that we can pass along to future generations and we can enjoy now. It is also well documented as fuel for our states great economic engine, bringing in billions of dollars every year through Coastal tourism. It is essential therefore, that California's coastal protection laws be enforced to ensure protection of our threatened beaches, bluffs and coastal views. We can not allow illegal development to be permitted simply because the work was completed before the development was noticed. That only encourages scoff laws.

Although live in the Central Valley I enjoy the California Coast.

I am writing to urge you to deny Fargo: Appeal No. A-6-05-71. In this case, the property owner is near completion on the grading of a steep and delicate coastal bluff to build a personal water-slide, pool and spa. The City of San Diego, in exempting this development, was clearly in violation of the Local Coastal Plan, as the development damages the delicate bluffs and important habitat. We must be careful to not look the other way simply because the damage has already been done.

The precedent that could be set by approving this development is quite staggering. If the property owner is given the green light in this case, it sets in place a situation where developers could simply ignore our coastal protection laws, secure in the knowledge that if they are caught in the act, there will be no penalty and no ability for the coast to be protected.

Please deny Fargo: Appeal No. A-6-05-71 and protect the Commission's ability to adequately protect our coast in years to come.

Sincerely, Richard F. Sloan

1509 E. Fallbrook Avenue Fresno, CA 93720-2744

559 696-2971

NO, NO, NO Please do not allow precedent to be set.

A protected California coast is a legacy that we can pass along to future generations. It is also well documented as fuel for our state's great economic engine, bringing in billions of dollars every year through coastal tourism. It is essential therefore, that California's coastal protection laws be enforced to ensure protection of our threatened beaches, bluffs and coastal views. We can not allow illegal development to be permitted simply because the work was completed before the development was noticed.

I am writing to urge you to deny Fargo: Appeal No. A-6-05-71. In this case, the property owner is near completion on the grading of a steep and delicate coastal bluff to build a personal water-slide, pool and spa. The City of San Diego, in exempting this development, was clearly in violation of the Local Coastal Plan, as the development damages the delicate bluffs and important habitat. We must be careful to not look the other way simply because the damage has already been done.

The precedent that could be set by approving this development is quite staggering. If the property owner is given the green light in this case, it sets in place a situation where developers could simply ignore our coastal protection laws, secure in the knowledge that if they are caught in the act, there will be no penalty and no ability for the coast to be protected.

Please deny Fargo: Appeal No. A-6-05-71 and protect the Commission's ability to adequately protect our coast in years to come.

Sincerely \_\_\_\_Ruth Hayflick\_\_\_\_\_\_ name

\_\_\_P.O. Box 89\_\_\_\_\_ street address

The Sea Ranch, CA 95497\_\_\_\_\_

I am deeply shocked that the City of San Diego would permit a project of this nature without the guidance of the CA Coastal Commission.

A protected California coast is a legacy that we can pass along to future generations. It is also well documented as fuel for our state's great economic engine, bringing in billions of dollars every year through coastal tourism. It is essential therefore, that California's coastal protection laws be enforced to ensure protection of our threatened beaches, bluffs and coastal views. We can not allow illegal development to be permitted simply because the work was completed before the development was noticed.

I am writing to urge you to deny Fargo: Appeal No. A-6-05-71. In this case, the property owner is near completion on the grading of a steep and delicate coastal bluff to build a personal water-slide, pool and spa. The City of San Diego, in exempting this development, was clearly in violation of the Local Coastal Plan, as the development damages the delicate bluffs and important habitat. We must be careful to not look the other way simply because the damage has already been done.

The precedent that could be set by approving this development is quite staggering. If the property owner is given the green light in this case, it sets in place a situation where developers could simply ignore our coastal protection laws, secure in the knowledge that if they are caught in the act, there will be no penalty and no ability for the coast to be protected.

Please deny Fargo: Appeal No. A-6-05-71 and protect the Commission's ability to adequately protect our coast in years to come.

Sincerely Ann L. Jones 37 Park St. Woodacre, CA 94973-0626 415-488-0894 Coastal Commission Chair Meg Caldwell Marriott San Diego Hotel 333 West Harbor Drive San Diego, CA 92101

Re: Please DENY Fargo: Appeal No. A-6-05-71

Madam Chair,

The California coast must be protected if residents and visitors hope to continue to enjoy the beauty, recreational opportunities and habitat that is an important part of the state's legacy and vitality. Ours cannot be the generation that presides over its demise and passes along to future generations a Coastal Zone degraded to a shadow of its original vital self. The role of the coast as catalyst for our state's great economic engine is well documented, bringing in billions of dollars every year through coastal tourism. It is essential therefore, that California's coastal protection laws be enforced to ensure protection of our threatened beaches, bluffs and coastal views.

I am writing to urge you to deny Fargo: Appeal No. A-6-05-71. In this case, the property owner is near completion on the grading of a steep and delicate coastal bluff to build a personal water-slide, pool and spa. The City of San Diego, in exempting this development, was clearly in violation of the Local Coastal Plan, as the development damages the delicate bluffs and important habitat.

I ask you not to allow this illegal development to be permitted simply because an aggressive, selfish property owner managed to get the work completed before legal action could be taken to stop it. If the rogue behavior of this property owner is given a green light, it will set a precedent for developers to ignore our coastal protection laws, secure in the knowledge that even if they are caught in the act, there will be no penalty and no ability for the public's coastal resources to be protected.

Please deny Fargo: Appeal No. A-6-05-71 and protect the Commission's ability to adequately protect our coast in years to come.

Sincerely,

Patricia Matejcek PO Box 2067 Santa Cruz, CA 95063

As a San Diego resident and Realtor who values the protection of our local coastline, I urge you to consider the following.

A protected California coast is a legacy that we can pass along to future generations. It is also well documented as fuel for our state's great economic engine, bringing in billions of dollars every year through coastal tourism. It is essential therefore, that California's coastal protection laws be enforced to ensure protection of our threatened beaches, bluffs and coastal views. We can not allow illegal development to be permitted simply because the work was completed before the development was noticed.

I am writing to urge you to deny Fargo: Appeal No. A-6-05-71. In this case, the property owner is near completion on the grading of a steep and delicate coastal bluff to build a personal water-slide, pool and spa. The City of San Diego, in exempting this development, was clearly in violation of the Local Coastal Plan, as the development damages the delicate bluffs and important habitat. We must be careful to not look the other way simply because the damage has already been done.

The precedent that could be set by approving this development is quite staggering. If the property owner is given the green light in this case, it sets in place a situation where developers could simply ignore our coastal protection laws, secure in the knowledge that if they are caught in the act, there will be no penalty and no ability for the coast to be protected.

Please deny Fargo: Appeal No. A-6-05-71 and protect the Commission's ability to adequately protect our coast in years to come.

Sincerely

Mike Acker

A protected California coast is a legacy that we can pass along to future generations. It is also well documented as fuel for our state?s great economic engine, bringing in billions of dollars every year through coastal tourism. It is essential therefore, that California?s coastal protection laws be enforced to ensure protection of our threatened beaches, bluffs and coastal views. We can not allow illegal development to be permitted simply because the work was completed before the development was noticed.

I am writing to urge you to deny Fargo: Appeal No. A-6-05-71. In this case, the property owner is near completion on the grading of a steep and delicate coastal bluff to build a personal water-slide, pool and spa. The City of San Diego, in exempting this development, was clearly in violation of the Local Coastal Plan, as the development damages the delicate bluffs and important habitat. We must be careful to not look the other way simply because the damage has already been done.

The precedent that could be set by approving this development is quite staggering. If the property owner is given the green light in this case, it sets in place a situation where developers could simply ignore our coastal protection laws, secure in the knowledge that if they are caught in the act, there will be no penalty and no ability for the coast to be protected.

Please deny Fargo: Appeal No. A-6-05-71 and protect the Commission?s ability to adequately protect our coast in years to come.

Sincerely

\_\_\_\_\_Art Washington\_\_\_\_\_ name

\_\_\_\_\_228 Garcia Avenue\_\_\_\_\_\_street address

\_\_\_Half Moon Bay, Ca. 94019\_\_\_\_\_ city, state, zip code

ps. once it's gone. it is gone. forever. let not a few ruin things for the many to come in the future. we see the effects of that all around us, today. someone must introduce wisdom. someone must fight the fight to save the short-sighted from their short-sighted appetites. let it be you. let it be us. it matters. you have our support and appreciation. you also have the support and appreciation of generations who will follow.

The following letter is written by the Sierra Club, but its message is truly mine, and heartfelt.

A protected California coast is a legacy that we can pass along to future generations. It is also well documented as fuel for our state's great economic engine, bringing in billions of dollars every year through coastal tourism. It is essential therefore, that California's coastal protection laws be enforced to ensure protection of our threatened beaches, bluffs and coastal views. We can not allow illegal development to be permitted simply because the work was completed before the development was noticed.

I am writing to urge you to deny Fargo: Appeal No. A-6-05-71. In this case, the property owner is near completion on the grading of a steep and delicate coastal bluff to build a personal water-slide, pool and spa. The City of San Diego, in exempting this development, was clearly in violation of the Local Coastal Plan, as the development damages the delicate bluffs and important habitat. We must be careful to not look the other way simply because the damage has already been done.

The precedent that could be set by approving this development is quite staggering. If the property owner is given the green light in this case, it sets in place a situation where developers could simply ignore our coastal protection laws, secure in the knowledge that if they are caught in the act, there will be no penalty and no ability for the coast to be protected.

Please deny Fargo: Appeal No. A-6-05-71 and protect the Commission's ability to adequately protect our coast in years to come.

Sincerely \_Lee Frank\_ name

14648 Tustin St. street address

Sherman Oaks, CA 91403

We are among the millions of Californians who choose to live in California because of its beautiful coastline.

No one should be allowed to blatantly break the law for their own profit or personal pleasure!

A protected California coast is a legacy that we can pass along to future generations. It is also well documented as fuel for our state's great economic engine, bringing in billions of dollars every year through coastal tourism. It is essential therefore, that California's coastal protection laws be enforced to ensure protection of our threatened beaches, bluffs and coastal views. We can not allow illegal development to be permitted simply because the work was completed before the development was noticed.

I am writing to urge you to deny Fargo: Appeal No. A-6-05-71. In this case, the property owner is near completion on the grading of a steep and delicate coastal bluff to build a personal water-slide, pool and spa. The City of San Diego, in exempting this development, was clearly in violation of the Local Coastal Plan, as the development damages the delicate bluffs and important habitat. We must be careful to not look the other way simply because the damage has already been done.

The precedent that could be set by approving this development is quite staggering. If the property owner is given the green light in this case, it sets in place a situation where developers could simply ignore our coastal protection laws, secure in the knowledge that if they are caught in the act, there will be no penalty and no ability for the coast to be protected.

Please deny Fargo: Appeal No. A-6-05-71 and protect the Commission's ability to adequately protect our coast in years to come.

Sincerely

Mr. & Mrs. James L. Denison 6931 E. 11th St. Long Beach, CA 90815

What we do to the environment we do to ourselves and those who come after us. I would like to have the possibility of a future for my grandchildren.

A protected California coast is a legacy that we can pass along to future generations. It is also well documented as fuel for our state's great economic engine, bringing in billions of dollars every year through coastal tourism. It is essential therefore, that California's coastal protection laws be enforced to ensure protection of our threatened beaches, bluffs and coastal views. We can not allow illegal development to be permitted simply because the work was completed before the development was noticed.

I am writing to urge you to deny Fargo: Appeal No. A-6-05-71. In this case, the property owner is near completion on the grading of a steep and delicate coastal bluff to build a personal water-slide, pool and spa. The City of San Diego, in exempting this development, was clearly in violation of the Local Coastal Plan, as the development damages the delicate bluffs and important habitat. We must be careful to not look the other way simply because the damage has already been done.

The precedent that could be set by approving this development is quite staggering. If the property owner is given the green light in this case, it sets in place a situation where developers could simply ignore our coastal protection laws, secure in the knowledge that if they are caught in the act, there will be no penalty and no ability for the coast to be protected.

Please deny Fargo: Appeal No. A-6-05-71 and protect the Commission's ability to adequately protect our coast in years to come.

Thank you, Sincerely Colleen Robinson 1300 Creekside Drive, Apt 202 Walnut Creek, Ca., 94596-5708 city, state, zip code

A protected California coast is a legacy that we can pass along to future generations. It is also well documented as fuel for our state's great economic engine, bringing in billions of dollars every year through coastal tourism. It is essential therefore, that California's coastal protection laws be enforced to ensure protection of our threatened beaches, bluffs and coastal views. We can not allow illegal development to be permitted simply because the work was completed before the development was noticed.

I am writing to urge you to deny Fargo: Appeal No. A-6-05-71. In this case, the property owner is near completion on the grading of a steep and delicate coastal bluff to build a personal water-slide, pool and spa. The City of San Diego, in exempting this development, was clearly in violation of the Local Coastal Plan, as the development damages the delicate bluffs and important habitat. We must be careful to not look the other way simply because the damage has already been done.

The precedent that could be set by approving this development is quite staggering. If the property owner is given the green light in this case, it sets in place a situation where developers could simply ignore our coastal protection laws, secure in the knowledge that if they are caught in the act, there will be no penalty and no ability for the coast to be protected.

Please deny Fargo: Appeal No. A-6-05-71 and protect the Commission's ability to adequately protect our coast in years to come.

I live in San Diego (Point Loma) and am outraged at what this person has done. The bone-headed arrogance, stupidity and ignorance displayed by this zero is disgraceful. They must NOT be allowed to thumb-their-noses at the law and their fellow citizens by getting away with this. They must be ordered to restore the hillside to it's original condition prior to the bulldozing and be fined heavily for breaking the law. They cannot be allowed to get away with this complete disregard for our city, our laws, our community, our environment. Please do not let them set an extremely dangerous precedent. They MUST be held accountable.

Thank you.

Sincerely Cheers Conor Soraghan csoragha@hotmail.com

I am a native Californian and have spent countless hours on the beaches of this beautiful state. The value of our coast is immeasurable and irreplaceable; once it is destroyed, it is gone. A protected California coast is a legacy that we can pass along to future generations. It is also well documented as fuel for our state's great economic engine, bringing in billions of dollars every year through coastal tourism. It is essential therefore, that California's coastal protection laws be enforced to ensure protection of our threatened beaches, bluffs and coastal views. We can not allow illegal development

to be permitted simply because the work was completed before the development was noticed.

I am writing to urge you to deny Fargo: Appeal No. A-6-05-71. In this case, the property owner is near completion on the grading of a steep and delicate coastal bluff to build a personal water-slide, pool and spa. The City of San Diego, in exempting this development, was clearly in violation of the Local Coastal Plan, as the development damages the delicate bluffs

and important habitat. We must be careful to not look the other way simply because the damage has already been done. In addition to stopping this development, significant fines must be imposed to pay for any restoration possible and to send a message to other potential violators.

The precedent that could be set by approving this development is quite staggering. If the property owner is given the green light in this case, it sets in place a situation where developers could simply ignore our coastal protection laws, secure in the knowledge that if they are caught

in the act, there will be no penalty and no ability for the coast to be protected.

Please deny Fargo: Appeal No. A-6-05-71 and protect the Commission's ability to adequately protect our coast in years to come.

Sincerely, Wendy Krupnick 4993 B. Occidental Rd. Santa Rosa, CA 95401

I am writing to urge you to deny Fargo: Appeal No. A-6-05-71. In this case, the property owner is near completion on the grading of a steep and delicate coastal bluff to build a personal water-slide, pool and spa. The City of San Diego, in exempting this development, was clearly in violation of the Local Coastal Plan, as the development damages the delicate bluffs and important habitat. We must be careful to not look the other way

simply because the damage has already been done.

It is essential that California's coastal protection laws be enforced to ensure protection of our threatened beaches, bluffs and coastal views. We cannot allow illegal development to be permitted simply because the work was completed before the development was noticed.

Moreover, an alarming precedent could be set by approving this development. If the property owner is allowed to complete this project, other developers could simply ignore our coastal protection laws, secure in the knowledge that if they are caught in the act, there will be no penalty and no ability for the coast to be protected.

Please deny Fargo: Appeal No. A-6-05-71 and protect the Commission's ability to adequately protect our coast in years to come.

Sincerely,

Hilary Winslow POB 576 Bolinas CA 94924 Please S T O P the development of our coastline! DO NOT ALLOW the trashing of our beautiful coast in the name of "development"! Thank-you, Carolyn Cooper, 21 Bachelors Road, Novato, CA 94945

Melvin and Linda Simon 2484 Ellentown Road La Jolla, CA 92037

California Coastal Commission San Diego Area 7575 Metropolitan Drive, Suite 103 San Diego CA 92108-4421

WED 8D Re Appeal A-6-LJS-05-071

October 16, 2005

Dear Commissioners:

We are writing to urge you to act to support the findings of the CCC staff report and to find that the Fargo project is being built in contravention to the regulations outlined in the Coastal Act.

We are privileged to live adjacent to Sumner Canyon and UCSD Nature Reserve one of the few remaining relatively pristine canyons in the coastal zone. We are part of Scripps Estates which owns and protects the canyon. We have been extremely concerned for over a year while watching Mr. Fargo grade the steep slope (greater than 45 degrees) below his house. We have objected, signed numerous petitions, and communicated with Mr. Fargo's representatives and with Mr. Fargo to no avail. When we built our house on the rim of the canyon we followed all the regulations outlined in the Coastal Act. We feel that the Canyon is a precious resource that enriches all of our lives and the coastal act protects this precious resource. In light of the dramatic photographs of hillsides that collapsed and dumped swimming pools into adjacent canyons in last winters rains, it is disconcerting to see Mr.Fargo continuing to build 15 - 20 foot high, fifty foot long concrete walls on his steep coastal slope. He cynically argues that the illegal swimming pools that he is building will "stabilize" the hill. We urge the Coastal commission to act so as not to provide a precedent allowing

developers to build what they like in the coastal zone and to establish illegal "...facts on the ground" that cannot be reversed and that endanger the existence of sensitive natural environments.

Sincerely,

Melvin and Linda Simon Juli Jeno Lulaf Simon

I am writing to urge you to deny Fargo: Appeal No. A-6-05-71. In this case, the property owner is near completion on the illegal grading of a steep and delicate coastal bluff to build a personal water-slide, pool and spa.

We have a coastal act and the California Coastal Commission becasue of the importance of our coast to all Californians. It is a treasure that cannot be replaced. It is a treasure that is not for sale to the highest bidder. Allowing this project to move forward, after such flagrant flaunting of the laws that protect the coast, would set a dangerous precedent. It would say that it is ok to ignore the laws that are intended to protect this treasure for all of us.

Please deny Fargo: Appeal No. A-6-05-71 and protect the Commission's ability to adequately protect our coast in years to come.

### Sincerely

Diane Nygaard 5020 Nighthawk Way Oceanside, CA 92056

Our coast is magnificicent. California's coastal protection laws need to be enforced. It seems irrational to allow illegal development to be permitted simply because the work was completed before the development was noticed.

I urge you to deny Fargo: Appeal No. A-6-05-71. If the property owner in this case is allowed to finish development, it sets in place a situation where developers could simply ignore our

coastal protection laws, believing that if they are caught in the act, there will be little penalty and no ability for the coast to be protected.

Please protect our coast. Please deny Fargo: Appeal No. A-6-05-71 and protect the Commission's ability to adequately protect our coast in years to come.

Sincerely, Diane J. Huisinga 8807 Bluff Lane Fair Oaks, CA 95628

I was born and raised in California, as was my mother and her parents before her. I have a great reverence for our coast, and I believe that we owe future generations the chance to enjoy the beauty and bounty the Pacific has to offer. Also, on the practical side, our state takes in billions of dollars every year thanks to coastal tourism.

I firmly believe that California's coastal protection laws need to be enforced to ensure protection of our threatened beaches, bluffs and coastal views. And we can't start allowing illegal development to be permitted -- simply because the work was completed before the development was noticed.

For these reasons, I urge you to deny Fargo: Appeal No. A-6-05-71. In this case, the property owner is near completion on the grading of a steep and delicate coastal bluff to build a personal water-slide, pool and spa. The City of San Diego, in exempting this development, was clearly in violation of the Local Coastal Plan, as the development damages the delicate bluffs

and important habitat. We must be careful to not look the other way simply

because the damage has already been done.

The precedent that could be set by approving this development is utterly wrong. If the property owner is given the green light in this case, it will encourage developers to ignore coastal protection laws, secure in the knowledge that if they are caught in the act, there will be no penalty.

Please deny Fargo: Appeal No. A-6-05-71 and protect the Commission's ability to adequately protect our coast in years to come.

Sincerely, Ann Pinkerton 5467 Lawton Ave. Oakland, CA 94618 I have enjoyed your meetings in Santa Barabara and feel that the Coastal Commission can do alot for THOSE who have no voice. We see development go on with out permission. This illegal detruction of rare and endangered species and our coast must stop.

I live in Ventura and have seen the PLACEMENT OF rocks WALLS and illegal stairs being put up as I take walks on the Rincon.

Please HELP stop the illegal detrruction of our wilderness at the Calfornia Coast. Even the driftwood is habitat has a purpose. Some people do not understand that the natural events create a habitat for creatures.

I am opposed to changes to the coastline... unless the California commission deems them as non-invasive. That does not mean that there is a pay-off trade.

STOP THE DESTRUCTION OF OUR COAST.

DR. B. DEAN 2991 APACHE AVE VENTURA, CA 93001

I have learned from the Sierra Club about a hillside grading near San Diego that was done illegally and yet has now been approved by the city of San Diego. We can not allow illegal development to be permitted simply because the work was completed before the development was noticed. This is not good environmental policy. I have noticed many cities used to do this for people who failed to get city permits. That's how our city of Santa Barbara used to be. A few yeas ago we voted in a new majority. They immediately stopped the practice. One of the first actions was to deny a permit for a house expansion near a creek that was done without a permit even though the concrete foundation had already been poured. I think this kid of vigilance must be applied to our coastal developments, as well.

I huge you to deny Fargo: Appeal No. A-6-05-71. In this case, the property owner is near completion on the grading of a steep and delicate coastal bluff to build a personal water-slide, pool and spa. The City of San Diego, in exempting this development, was clearly in violation of the Local Coastal Plan, as the development damages the delicate bluffs and important habitat. We must be careful to not look the other way simply because the damage has already been done.

The precedent that could be set by approving this development is quite staggering. If the property owner is given the green light in this case,

it sets in place a situation where developers could simply ignore our coastal protection laws, secure in the knowledge that if they are caught in the act, there will be no penalty and no ability for the coast to be protected.

Please deny Fargo: Appeal No. A-6-05-71 and protect the Commission's ability to adequately protect our coast in years to come.

Sincerely,

Bob Faulkner 1324 Portesuello AV Santa Barbara, CA 93105-4623 Dear Meg Caldwell, California Coastal Commission Chair,

Please deny the appeal (Fargo: Appeal No. A-6-05-71). The property owner who has already destroyed his steep hillside should not be able to laugh it off as a "mistake".. He should be ordered to restore the hillside to a condition that is satisfactory to the Coastal Commission -- and, of course,

he should be required to pay a fine.

Otto Steinhardt, 684 Benicia Drive, Santa Rosa, California

95409

A protected California coast is a legacy that we can pass along to future generations. It is also well documented as fuel for our state's great economic engine, bringing in billions of dollars every year through coastal tourism. It is essential therefore, that California's coastal protection laws be enforced to ensure protection of our threatened beaches, bluffs and coastal views. We can not allow illegal development to be permitted simply because the work was completed before the development was noticed.

I am writing to urge you to deny Fargo: Appeal No. A-6-05-71. In this case, the property owner is near completion on the grading of a steep and delicate coastal bluff to build a personal water-slide, pool and spa. The City of San Diego, in exempting this development, was clearly in violation of the Local Coastal Plan, as the development damages the delicate bluffs and important habitat. We must be careful to not look the other way simply because the damage has already been done.

The precedent that could be set by approving this development is quite staggering. If the property owner is given the green light in this case, it sets in place a situation where developers could simply ignore our coastal protection laws, secure in the knowledge that if they are caught in the act, there will be no penalty and no ability for the coast to be protected.

Please deny Fargo: Appeal No. A-6-05-71 and protect the Commission's ability to adequately protect our coast in years to come.

G. Kaye Holden 8807 Bluff Lane Fair Oaks, CA 95628 916-961-8119

### LETTERS OF OPPOSITION TO THE PROJECT 159 IDENTICAL

