### **CALIFORNIA COASTAL COMMISSION**

South Coast Area Office 200 Oceangate, Suite 1000 Long Beach, CA 90802-4302 (562) 590-5071



# F8g

## 5-16-1008 (7 HARBOR, LLC) MAY 12, 2017

### **EXHIBITS**

**Table of Contents** 

Exhibit 1 – Location and Vicinity Map

Exhibit 2 - Plans

**Exhibit 3 – Property Line and Tidelands** 

Exhibit 4 – Existing Dock





EXHIBIT # PAGE 2 OF 2



CLIENT:

SITE:

# Swift Slip Dock & Pier Builders, Inc

642 Baker St, Costa Mesa, CA, 92626

Phone: (949) 631-3121 Fax: (714) 509-0618

REV:

Francescon

EN DRAWN. PS CHECKED.

REVISION.

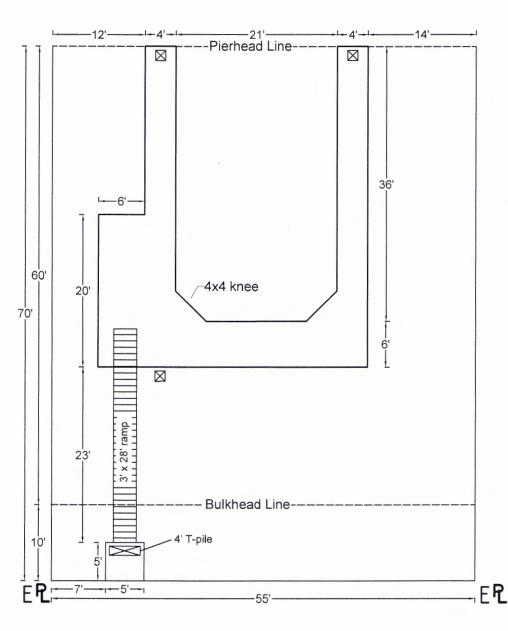
8/17/16

DATE.

AMENDMENTS:
DESCRIPTION:

BY: DATE:

7 Harbor Island, Newport Beach, CA



Typical Pile: 16" x 16"



Floating Dock: 598 sq ft

 $29 \times 6 = 174$ 

 $20 \times 6 = 120$ 

(2) 36 x 4 = 288

(2) 4x4 knees = 16

Gangway:

 $3 \times 28 = 84$ 

Pier:

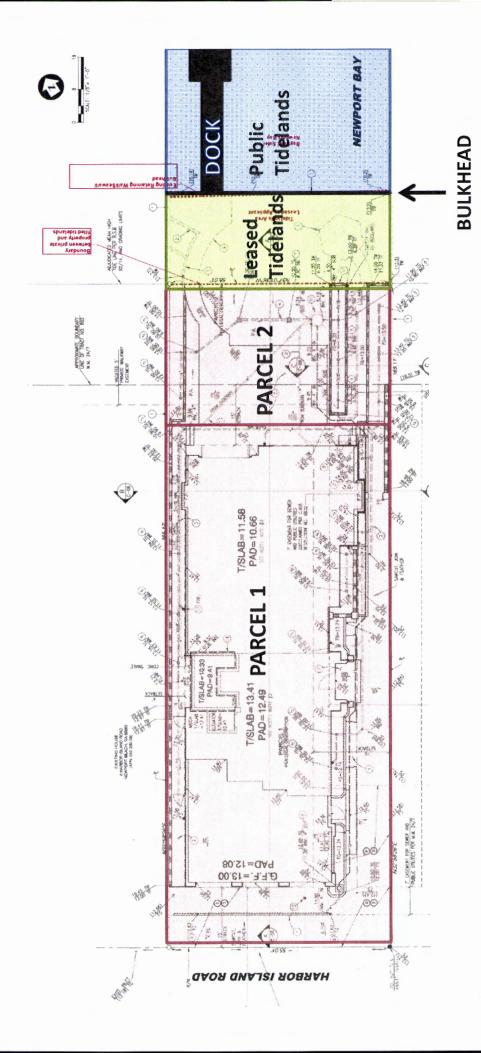
 $5 \times 5 = 25$ 

Total Area: 707 sq ft

### **COASTAL COMMISSION**

EXHIBIT#

The information contained in this drawing is confidential and proprietary to Swift Slip Dock & Pier Builders, Inc. No part of this drawing may be distributed, disclosed or reproduced in any form to any third party without consent from Swift Slip Dock & Pier Builders, Inc.



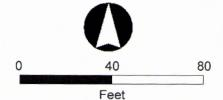
# COASTAL COMMISSION

EXHIBIT # SPAGE / OF /



Newport Beach **GIS** 





Disclaimer: Every reasonable effort has been made to assure the accuracy of the data provided, however, The City of Newport Beach and its employees and agents disclaim any and all responsibility from or relating to any results obtained in its use.

Imagery: 2009-2013 photos provided by Eagle Imaging www.eagleaerial.com