CALIFORNIA COASTAL COMMISSION

45 FREMONT STREET, SUITE 2000 SAN FRANCISCO, CA 94105-2219 VOICE: (415) 904-5200 FAX: (415) 904-5400

TDD: (415) 597-5885



Th₁₀b

CD-0006-18

FEBRUARY 22, 2019

EXHIBITS

Exhibit 1 – Regional context

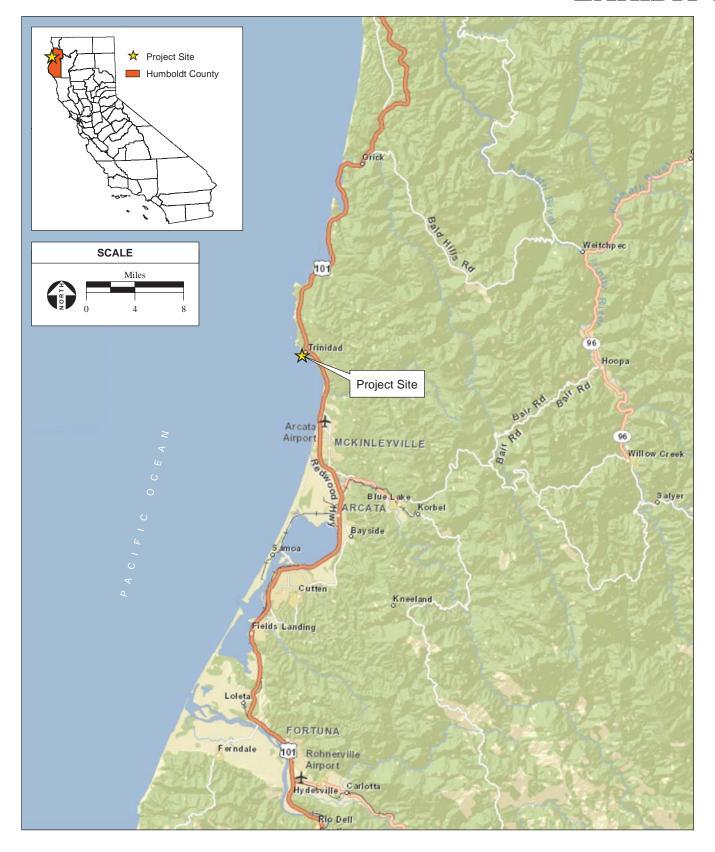
Exhibit 2 – Vicinity map

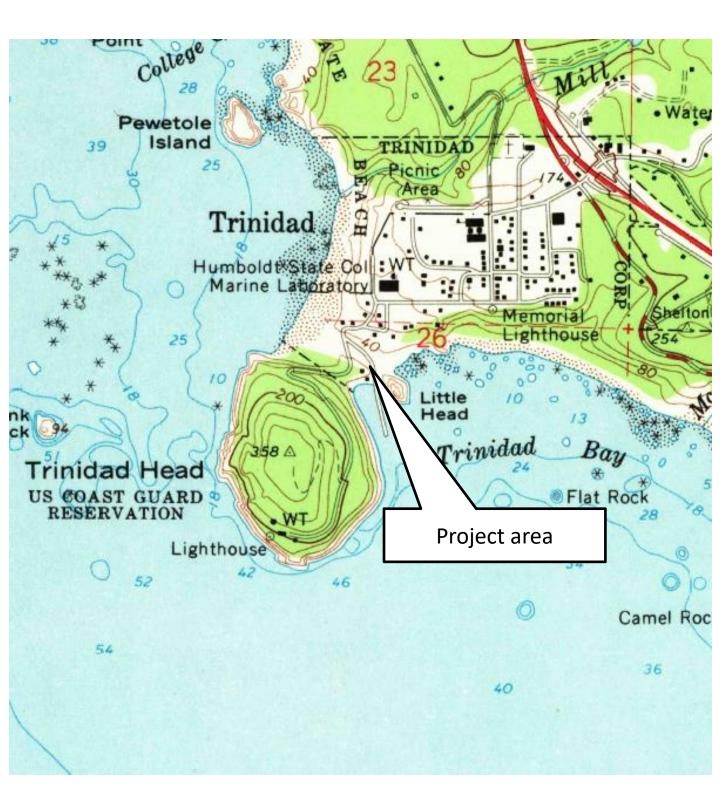
Exhibit 3 – Proposed property for fee-to-trust action

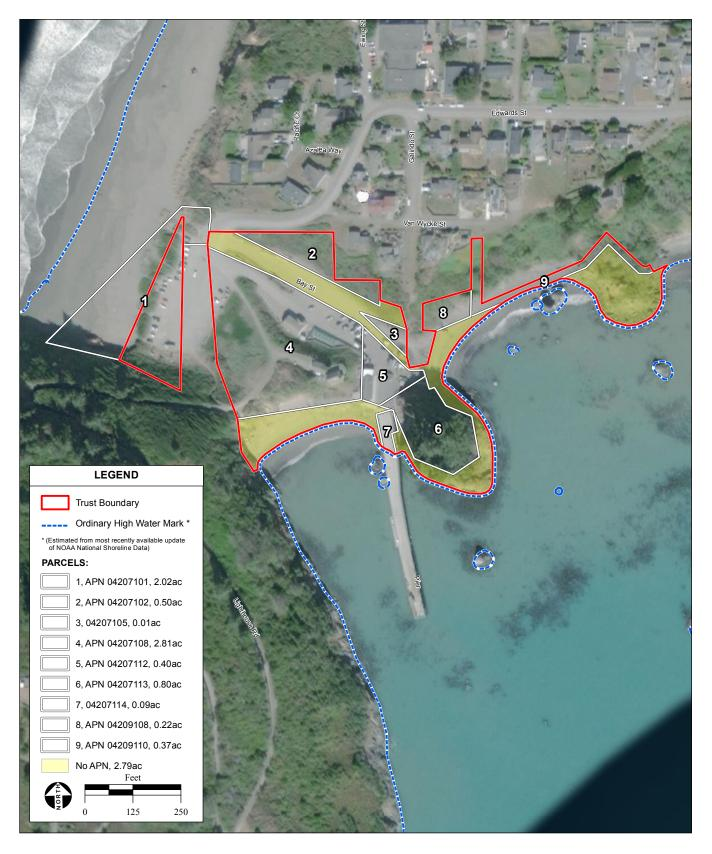
Exhibit 4 – Proposed stormwater improvements

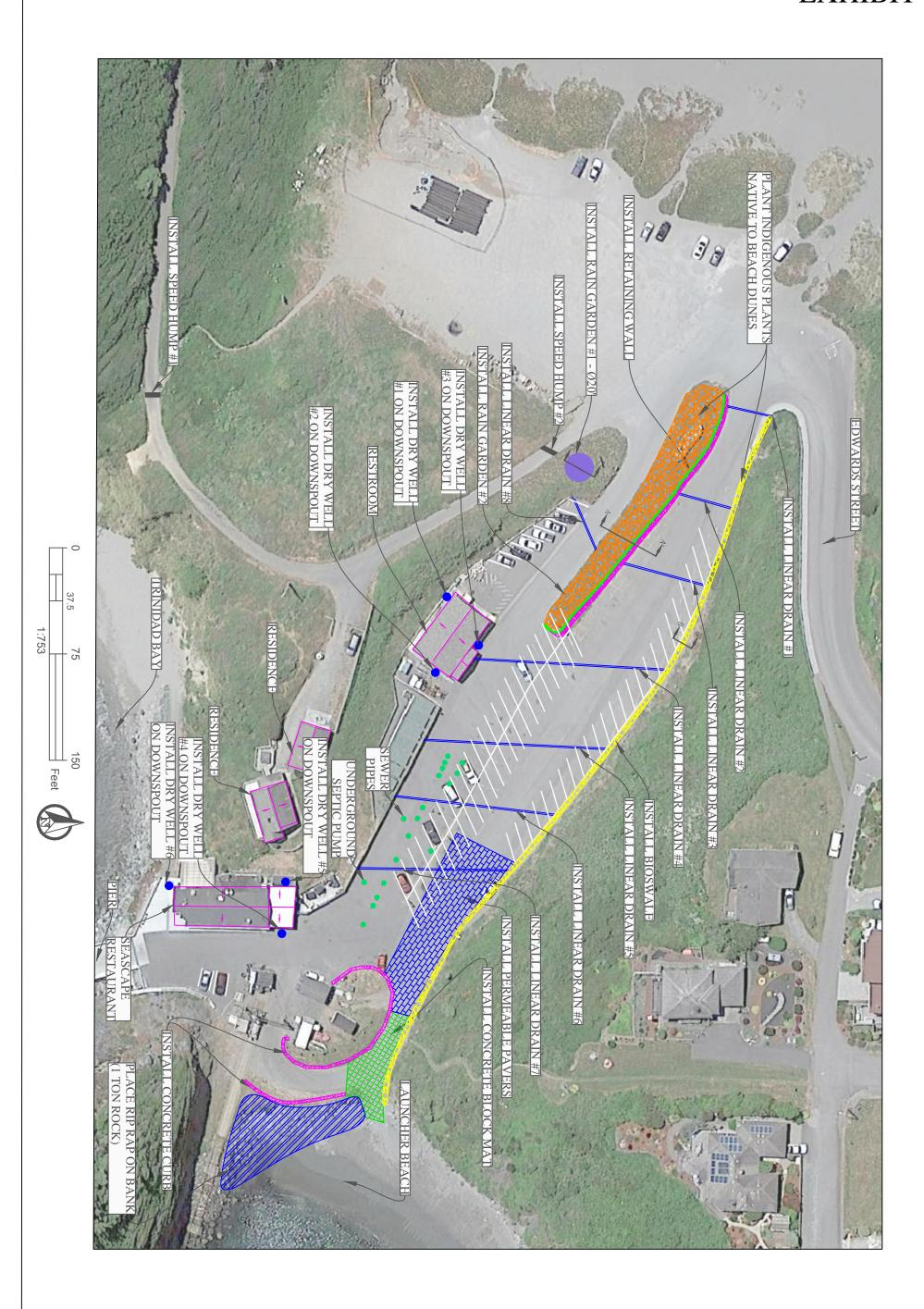
Exhibit 5 – Public views in the project vicinity

Exhibit 6 – Habitats in the project area









PROJECT DESCRIPTION:

TRINIDAD HARBOR STORMWATER PROJECT

DRAWING DESCRIPTION:
PROPOSED LOW IMPACT
DEVELOPMENT TREATMENTS

PACIFIC WATERSHED ASSOCIATES, INC. P.O. BOX 4433 ARCATA, CALIFORNIA 95518 PH: (707) 839-5130 FX: (707) 839-8168 www.pacificwatershed.com






Photo 1: View to the north from the southern beach. Areas proposed for the visitor center located in the center of the photo.



Photo 2: View to the West from the coastal bluff. Proposed area for the visitor center shown in the center of the photo.



Photo 3: View to the south from the Bay Street parking lot. Areas proposed for the visitor center include the tackle shop to the right and the storage shed behind and to the left of the tackle shop. The utility bay represented by the green grass will not be disturbed under the Proposed Project.



Photo 4: View to the east from the Seascape Restaurant. Areas proposed for the visitor center include the paved areas shown in the photo.

